

GLA SYSTEM

GROUP 3 : DUVINA MAXIMILIEN

GUO YANGMING

NARAYANANE ADRIEN

SUAREZ DIEGO

SYSTEM DEFINITION - INTRODUCTION

The software we offer is designed to provide users with **a fast and efficient way to mark places of interest**. It is therefore presented in the form of a map manager that allows you **to record locations using markers**. The markers are **customizable**, such as adding comments and photos, and can be classified into various categories. The user can **create multiple maps** and **share them** with friends or the entire community. Finally, a GPS system allowing the user to **know the best itinerary** between his location and the place of interest he has selected is also available.

SYSTEM DEFINITION - FUNCTIONALITIES

From the specifications we list the functionalities of the system:

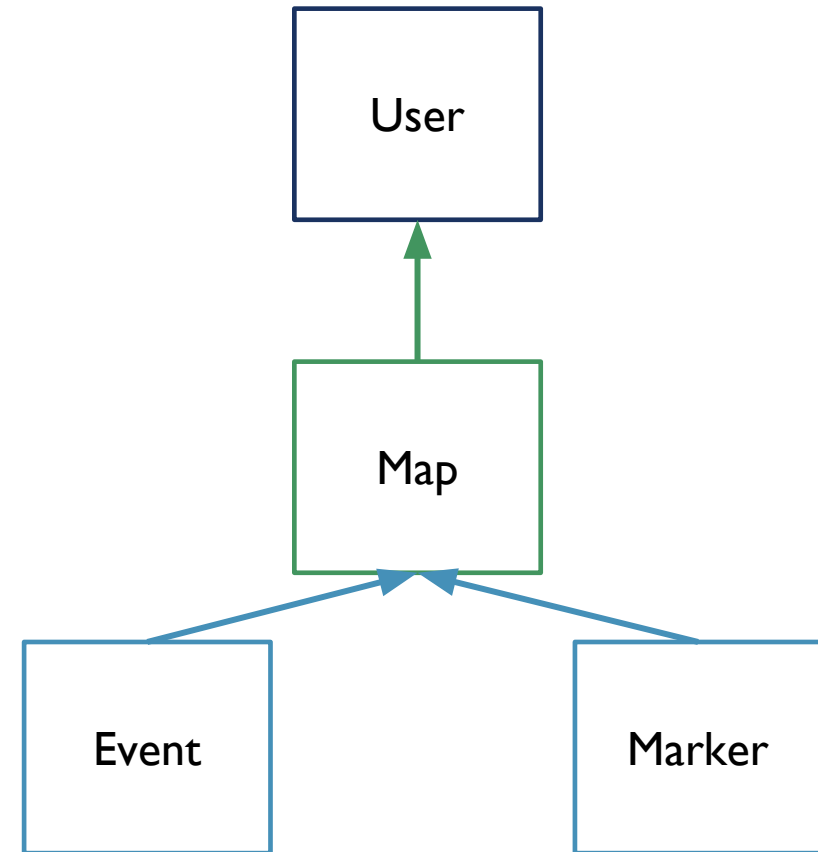
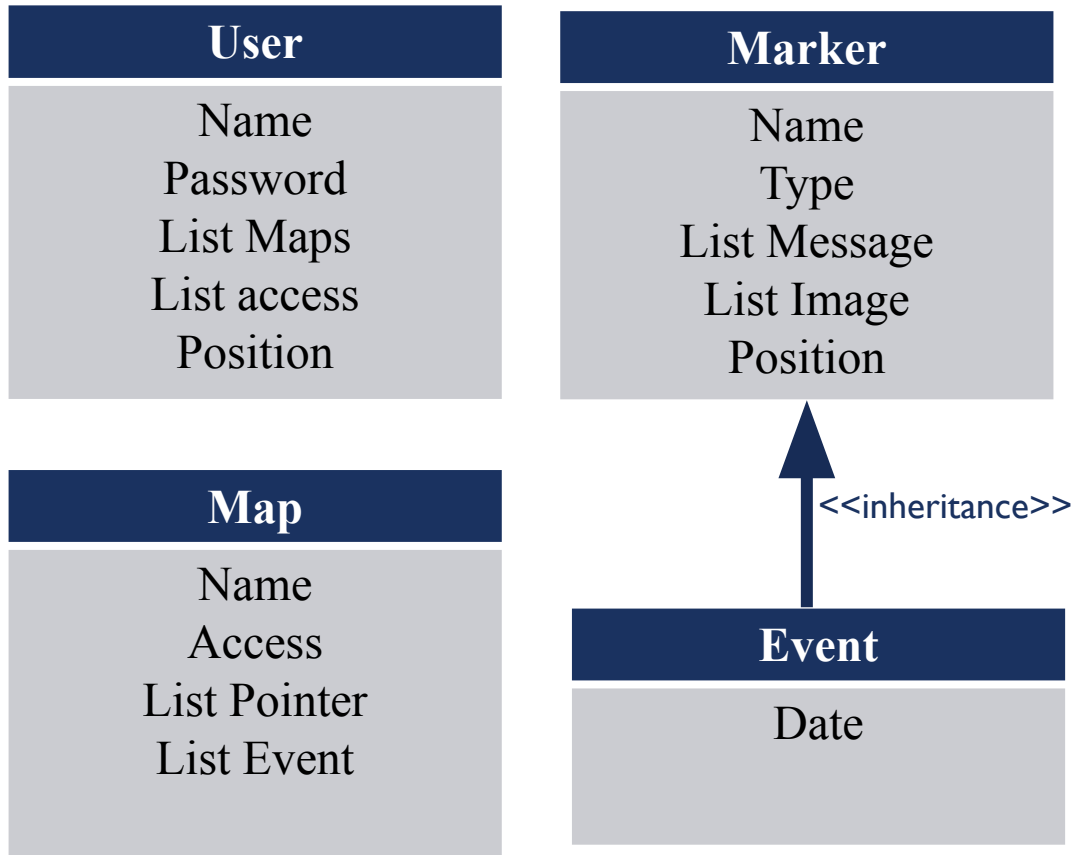
- Multiple maps storage (each user can have several maps).
- Allows you to mark locations.
- Customize markers (comments and photos).
- Sharing maps to all or some other users
- Database for available maps and friends
- GPS system and route planner

USER

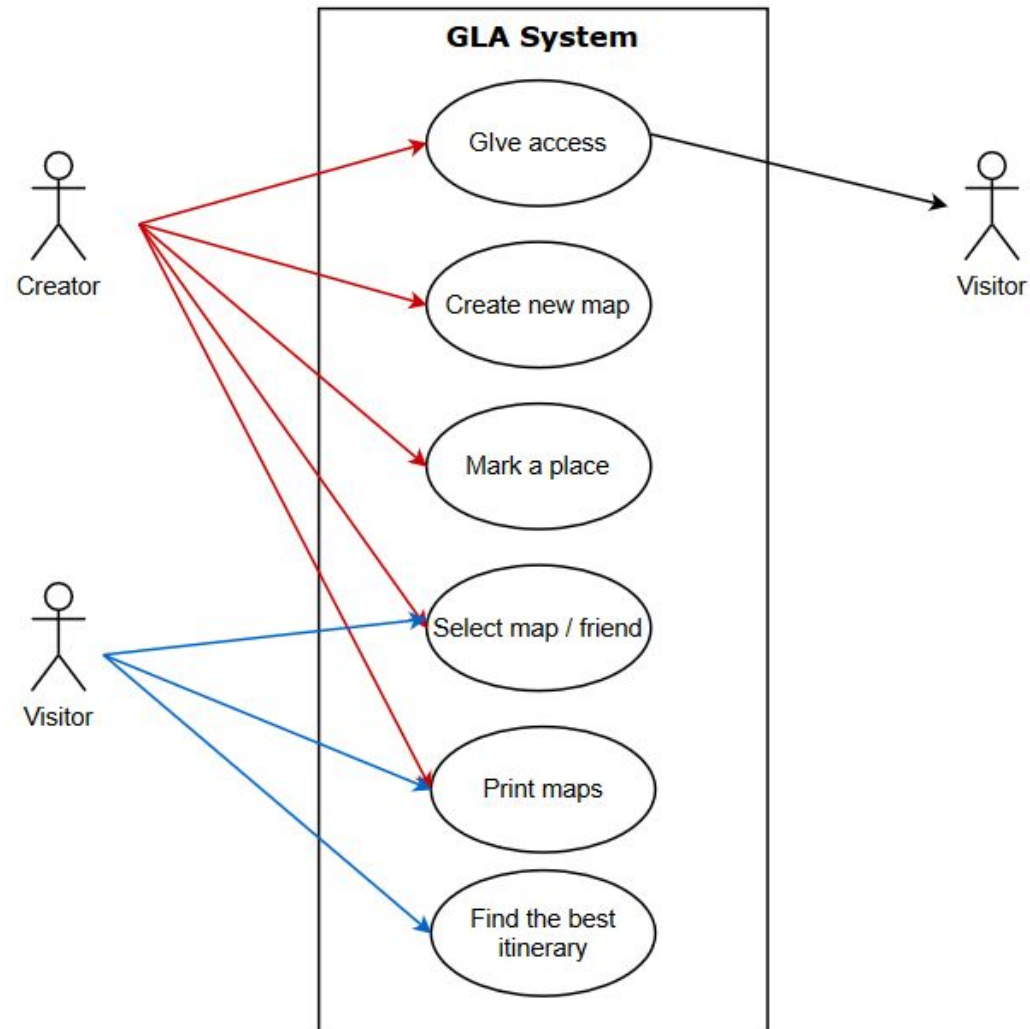
The system is use by two kind of people. All users need to be log to use the website. The Creator is the owner of a map. A Visitor is a user that is not the owner of a map belonging to a Creator (a Visitor is a Creator on the maps he created).

	Reader access	Writer access
Creator		
Visitor		

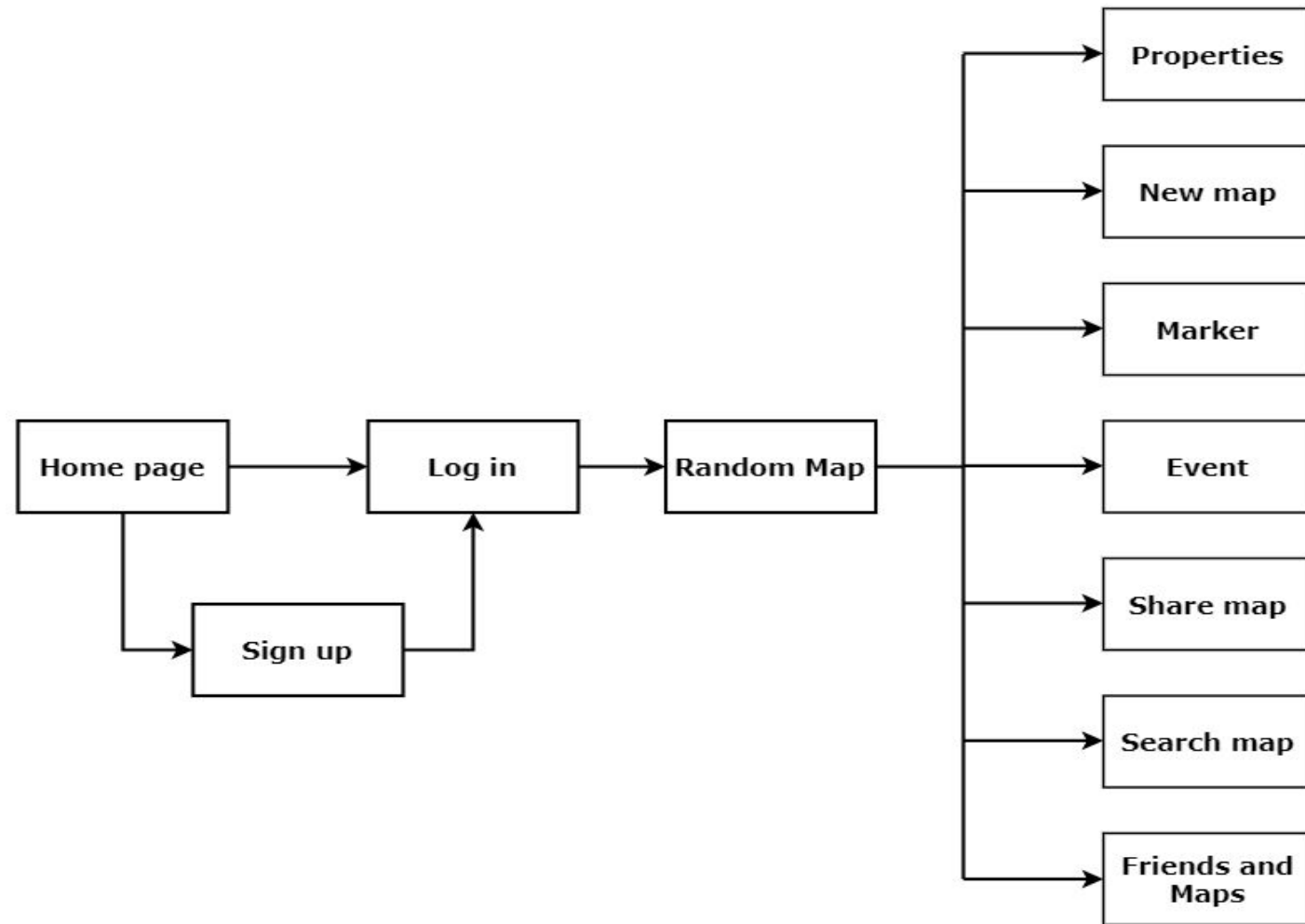
BUSINESS OBJECT



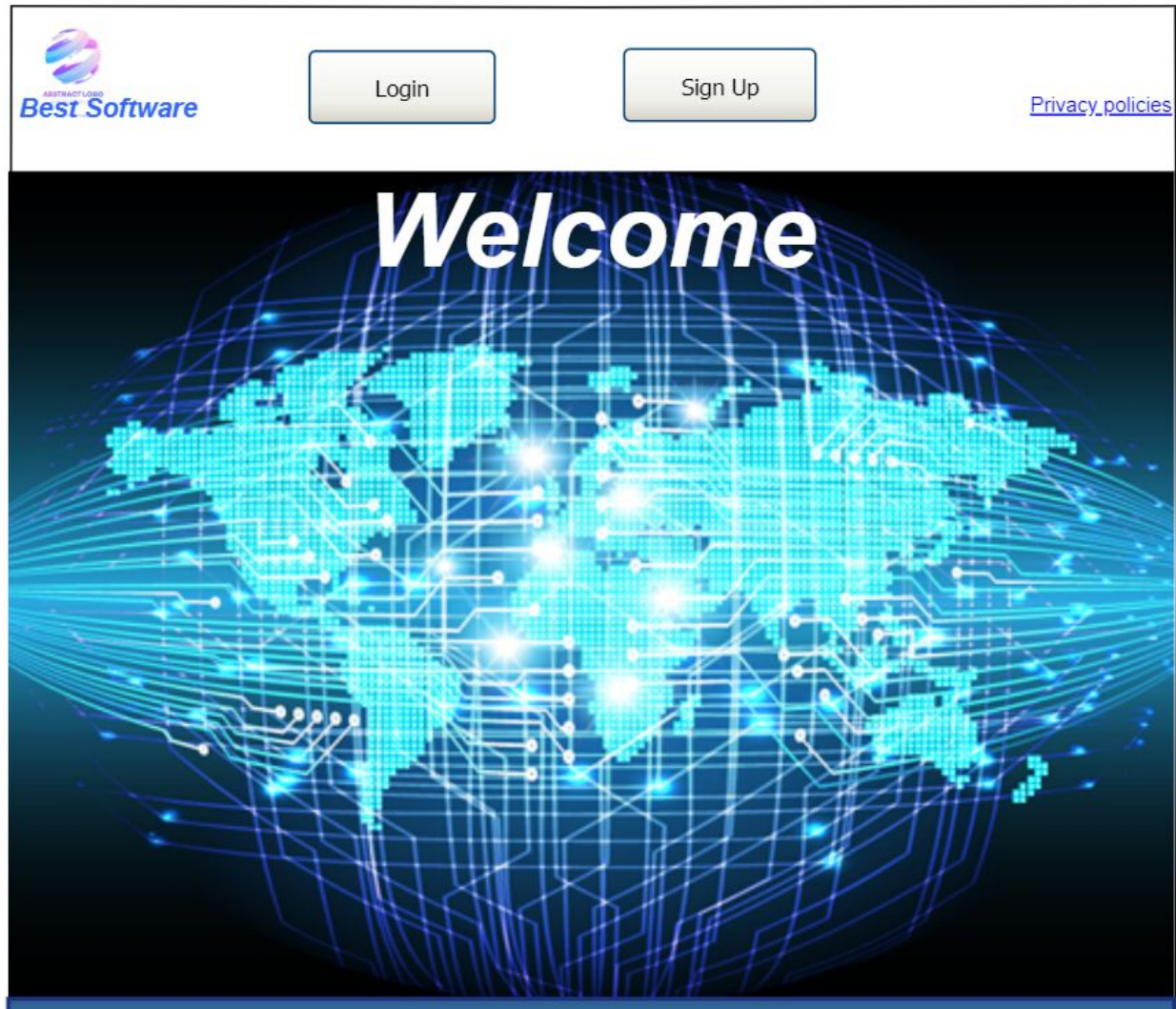
USE CASE DIAGRAM



BROWSING DIAGRAM




MOCK UP



Homepage with login option
and registration option..

MOCK UP

Log In



Username


Password

☒ Remember me

[Forget Password ?](#)

[Not registered ? Register here.](#)

Sign Up



Username

Valid E-mail adress

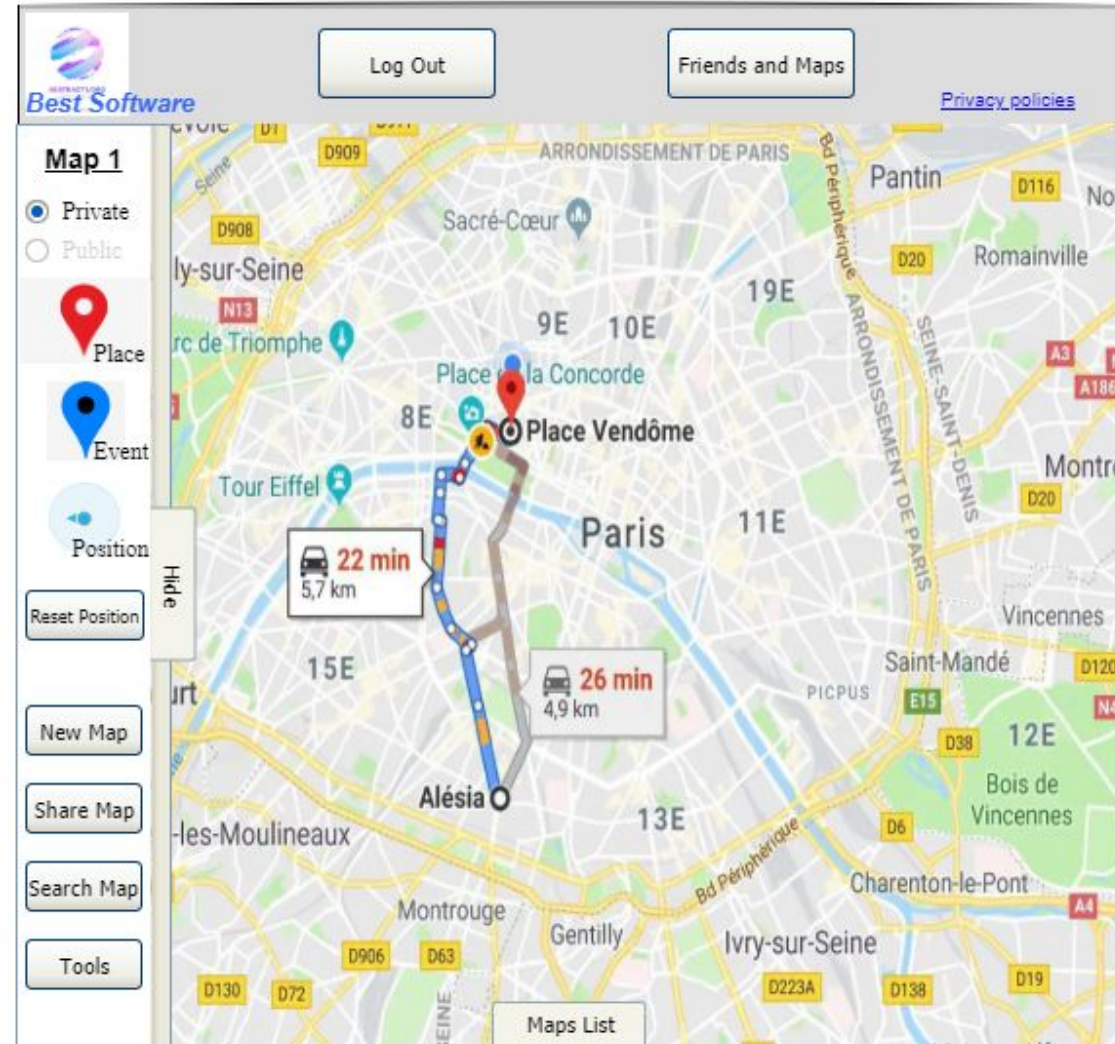
Password

Type Password Again

[Already registered ? Log In here.](#)

Log In and Sign Up options.

MOCK UP



Map Editor.

User can select the option or use shortcut (simple clic to set location, double clic to create a new location/event).

MOCK UP

New Place 1 [Clic for Rename]

Category: Category 1

Type your messages here

Category: Category 1

From: DD/MM/YYYY To: DD/MM/YYYY

Add a new picture

No Image

No Image

No Image

Place/Event Editor.

User can type messages or load images.

MOCK UP

The mockup shows a web application interface with a header bar containing a logo, a 'Log Out' button, a 'Map Editor' button, and a 'Privacy policies' link. The main content area is divided into two panels: 'Friends' and 'Sharing'. Both panels have a search bar labeled 'HTML Text Field' and a 'Select/Deselect All:' checkbox. The 'Friends' panel lists 'Friend1' (checked) and 'Friend2' (unchecked). The 'Sharing' panel lists 'Map 1 - Author : You - Shared to : Johnny' (checked). At the bottom of the 'Friends' panel are 'Add new' and 'Delete Friends' buttons. At the bottom of the 'Sharing' panel are 'Share', 'Delete Maps', and 'Tools' buttons.

The 'Friend Request' dialog box has a title bar with a question mark icon and the text 'Add Username1 ?'. It contains two buttons: 'Cancel' and 'OK'.

Friend and sharing system.

Tool to manage friends (add and delete) and share maps to selected friends.

Provides a tool to search for friends and maps in the case of a large collection.


MOCK UP

Add Friend

Name:

Send

Deleting Johnny ?



Do you want to delete Johnny ?

Cancel

OK

MOCK UP

Sharing Map 1

Select/Deselect All: ☒

☒ Private ☐ Public


Friend1 ☒

Friend2 ☒

Share

Tools

Deleting Map 1?

 Do you want to delete Map 1 ?

Cancel

OK

Search for Map

Map name:

HTML Text Field

Search

MOCK UP

Tools

Map name:

Privacy: ☒ Private ☐ Public

Shared with:

Friend1

Unshare

^

—

v

List of Places:

Place 1

Place 2

Edit

Edit

^

—

—

—

—

v

List of Events:

Event 1

Edit

^

—

—

—

—

v

Delete Map1

Advanced map manager. Used to see and manage in a single screen all the characteristics of the map.

BACKLOG

Function	Description	Priority	Workload
Print map	Print a chosen map	5	2
Marking	Mark a place	5	3
Edit marker	Customize pointer	4	3
Share map with friends	Share your maps with your friends	4	2
Add friends	Add friends	3	4
Calculate itinerary	Calculate the best itinerary	4	1
Add event	Add an event on a map (it disappear when the event is finished)	4	4
Authentication system	Log in or Sign in, in the website	3	3
Delete friend	Delete a friend from the list	2	4
Delete map	Delete a map from the list	2	4
Share map with everybody	Share map with all members of the community	4	2
Filter	Filter that simplify the search of a map or a friend	2	3
Categorize place	Classification of a marker	3	3
Create new map	Create a new map	5	2
Add map	Add a new map to the list	5	3
Edit map	Edit an already existing map	5	2
Locate	Give the actual position of the user	1	1
Edit profil	Add a picture, description	1	3

	Priority	Workload
5	Very urgent	Very easy
4	Urgent	Easy
3	Medium	Medium
2	Not urgent	Hard
1	Not a priority	Very hard