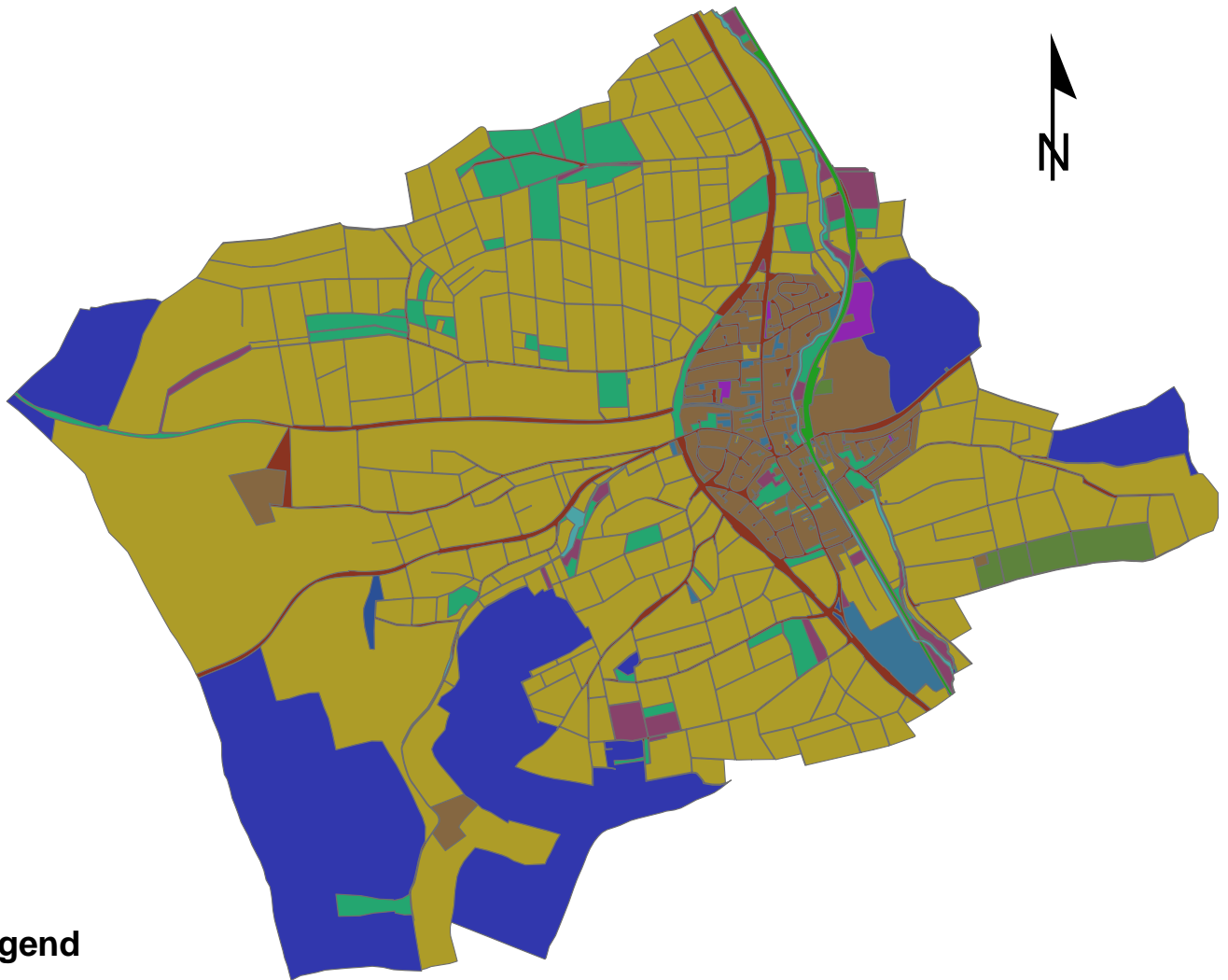


Landuse Map of Gondelsheim



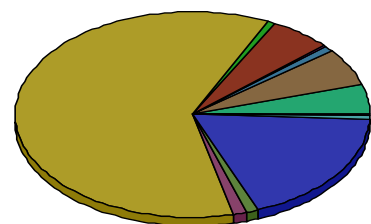
Legend

- Not Available
- 0 Undefined
- 1 Recreation Grounds and Buildings
- 2 Supply Facilities and Grounds
- 3 Sport Grounds
- 4 Street
- 5 Railway Ground
- 6 Farmland
- 7 Grassland
- 8 Garden Land
- 9 Wood
- 11 Trench
- 15 Bad Lands

0 260 520 1.040 1.560 2.080 Meters

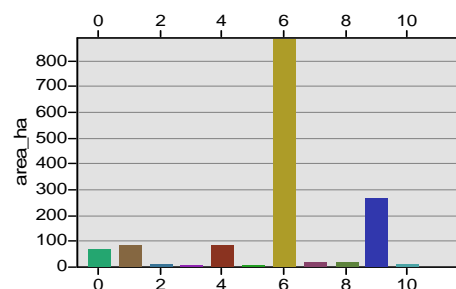
Map prepared by : Biswas, Dilip Kumar

Distribution of Landuse in Percent



| | |
|---|--------|
| | 4,76 |
| | 5,855 |
| | 0,791 |
| | 0,296 |
| | 5,702 |
| | 0,555 |
| | 60,687 |
| | 1,302 |
| | 1,058 |
| | 18,241 |
| | 0,606 |
| | 0,147 |

Distribution of Landuse in Ha



| | |
|---|---------|
| | 69,658 |
| | 85,687 |
| | 11,577 |
| | 4,332 |
| | 83,437 |
| | 8,118 |
| | 888,081 |
| | 19,054 |
| | 15,483 |
| | 266,939 |
| | 8,872 |
| | 2,149 |