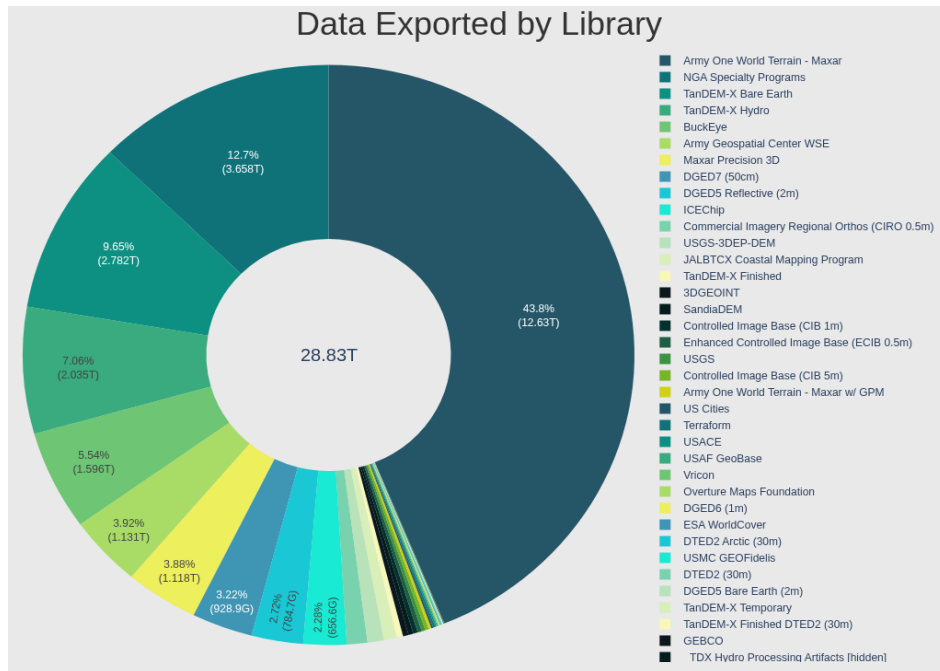
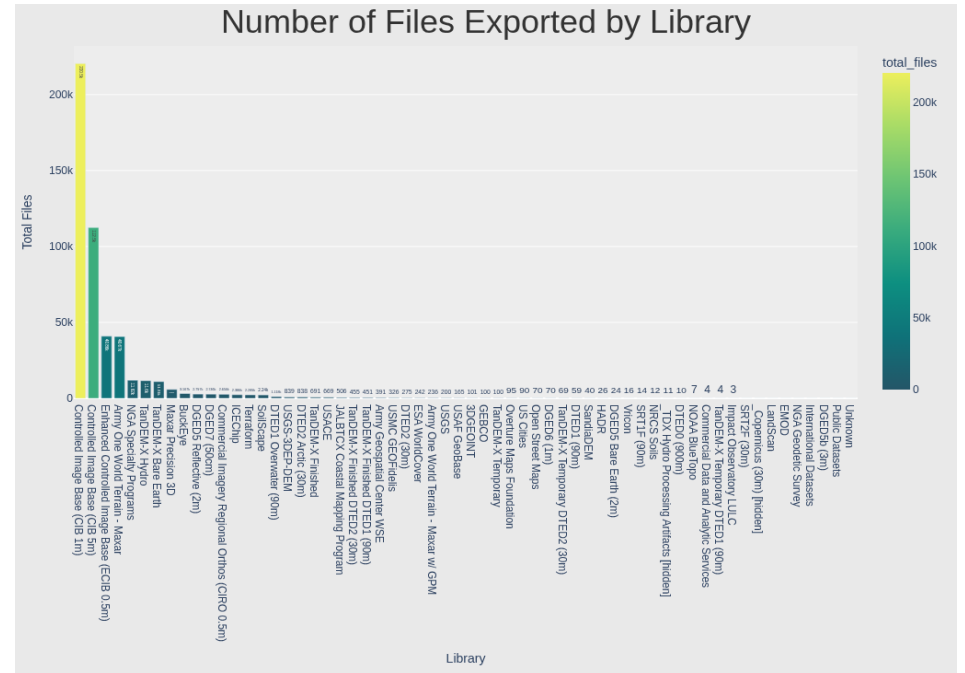
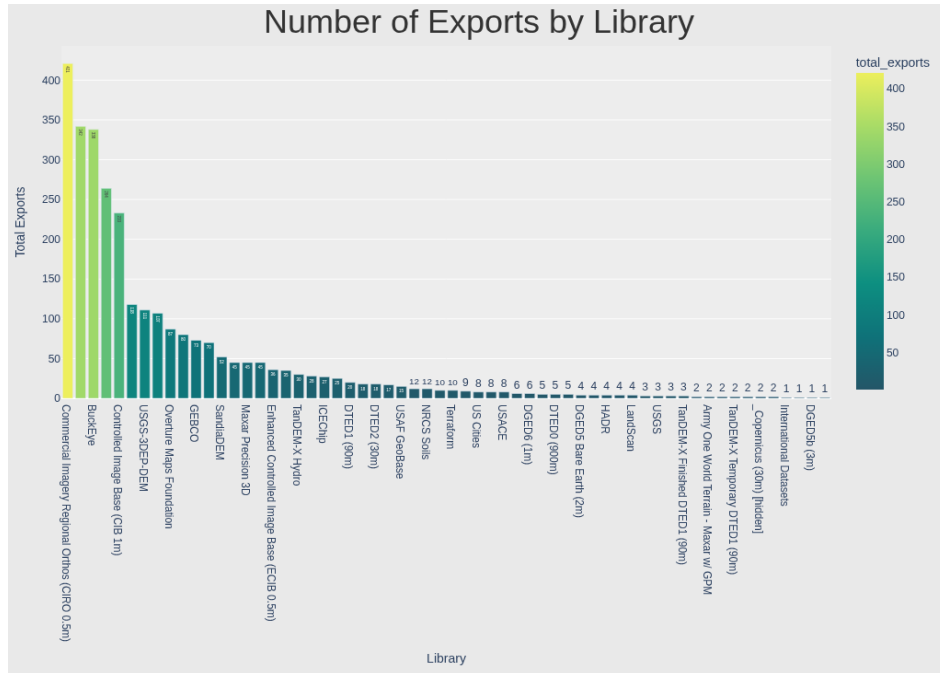




# **(U) SFN GRiD Metrics Report**

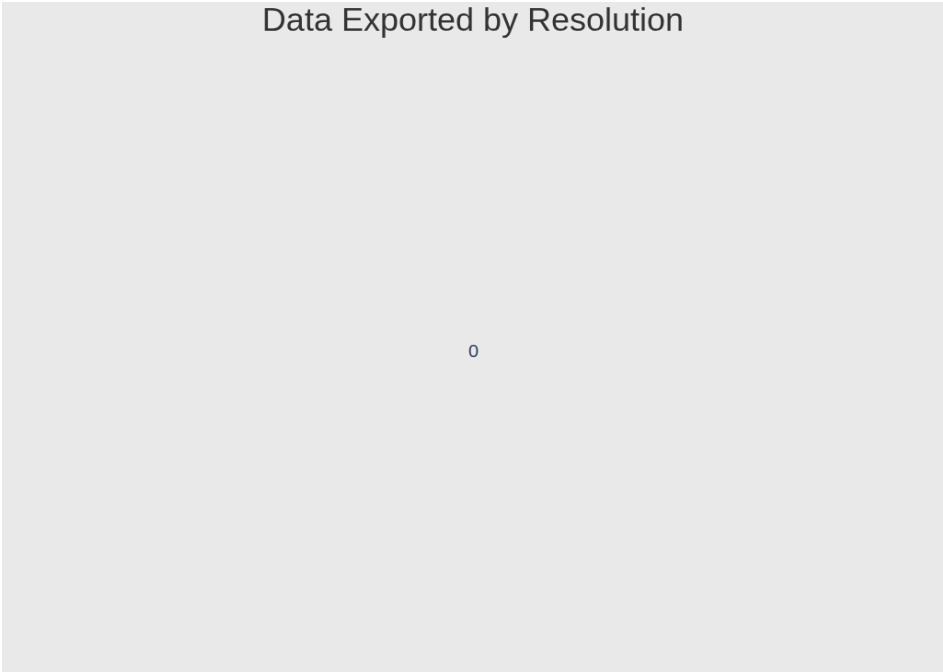
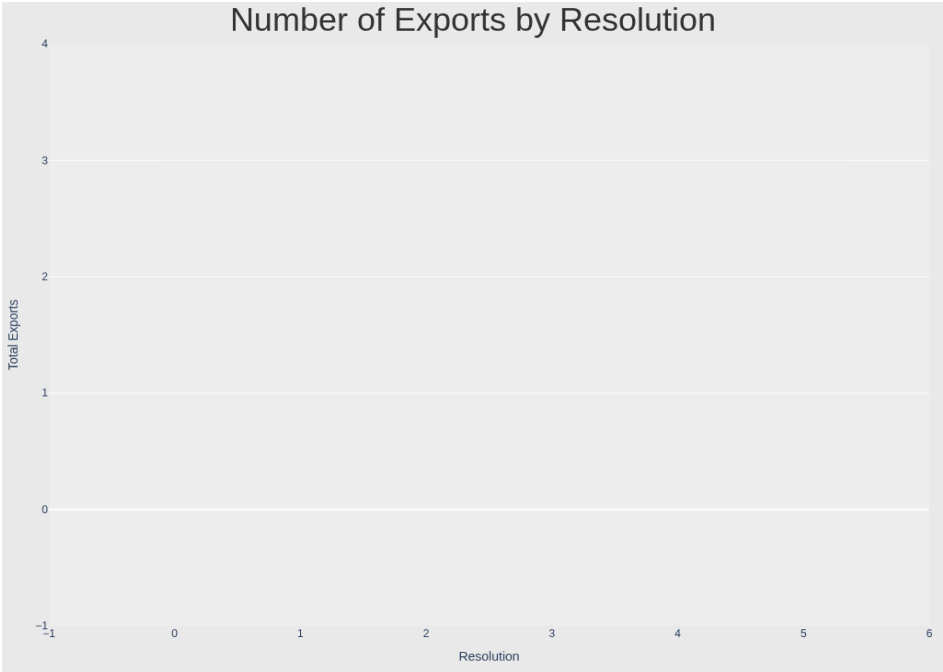
**01 October 2025 - 05 November 2025**

**Report Created: 07 November 2025**



Library	Total Users
Army One World Terrain - Maxar	89
BuckEye	59
TanDEM-X Bare Earth	39
GEBCO	36
Commercial Imagery Regional Orthos (CIRO 0.5m)	33
USGS-3DEP-DEM	30
ESA WorldCover	28
DGED5 Reflective (2m)	25
SandiaDEM	24
TanDEM-X Finished	23
Controlled Image Base (CIB 1m)	22
Overture Maps Foundation	22
Maxar Precision 3D	21
Controlled Image Base (CIB 5m)	19
Open Street Maps	16

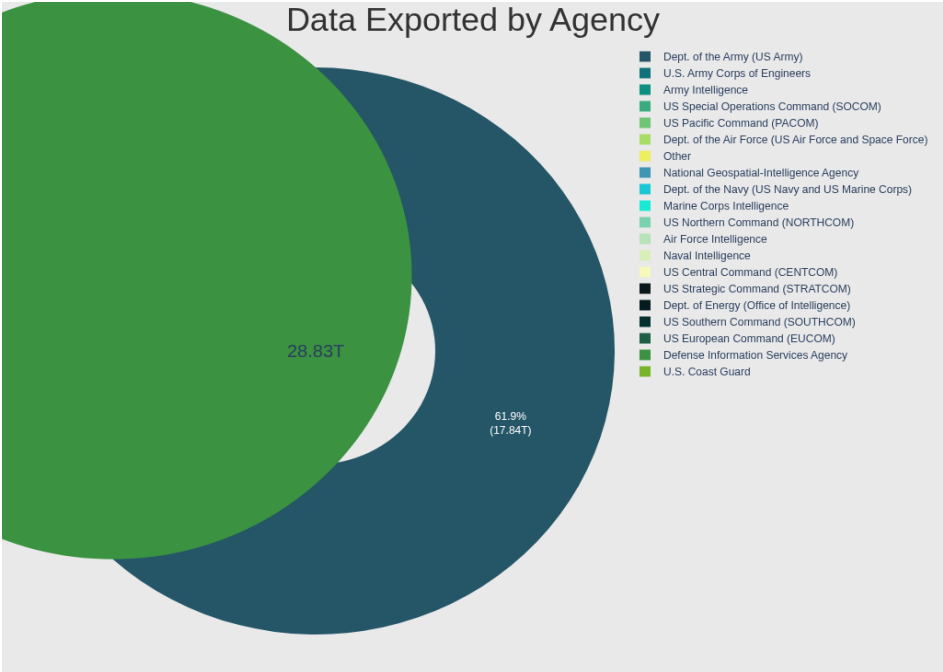
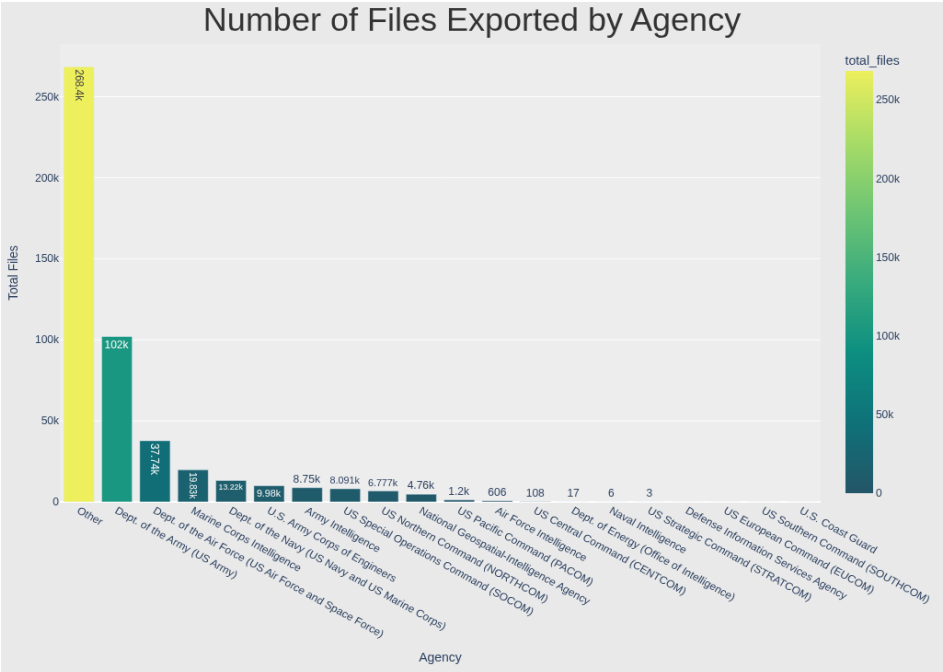
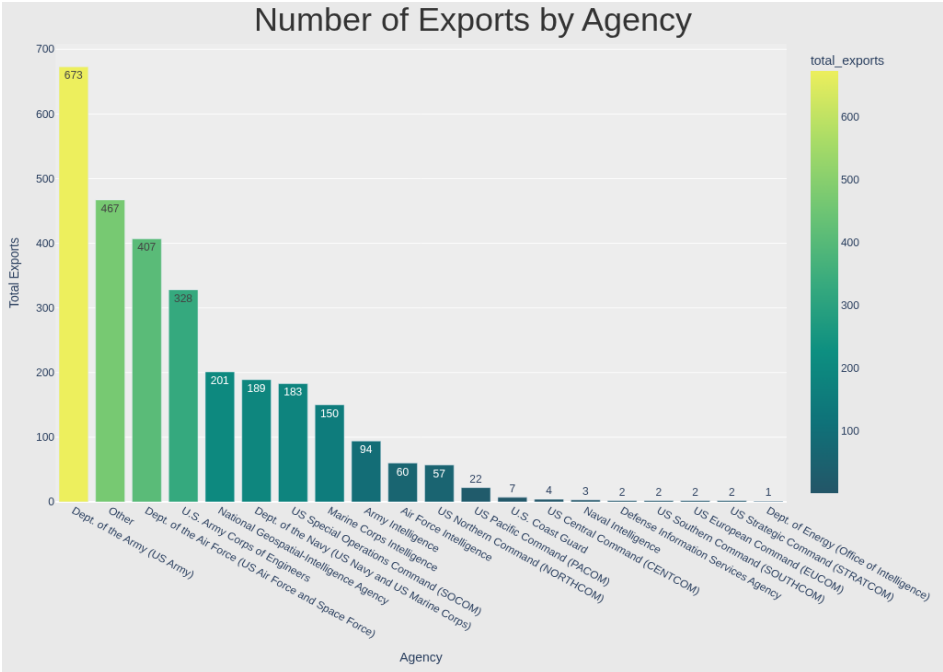
(U) Raster Export Metrics Grouped by Resolution



Number of Users who Exported by Resolution

Resolution	Total Users
------------	-------------

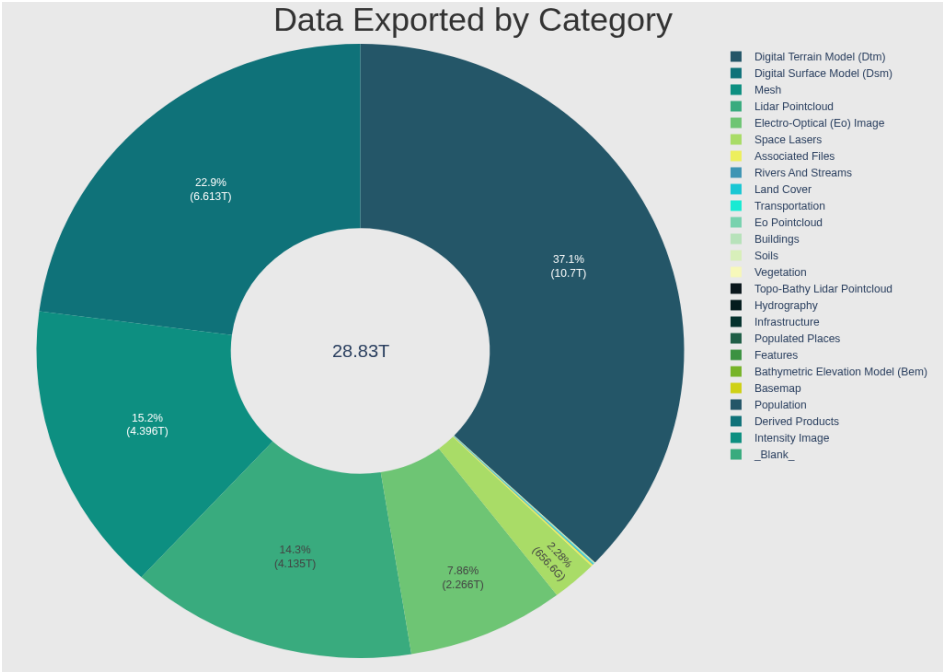
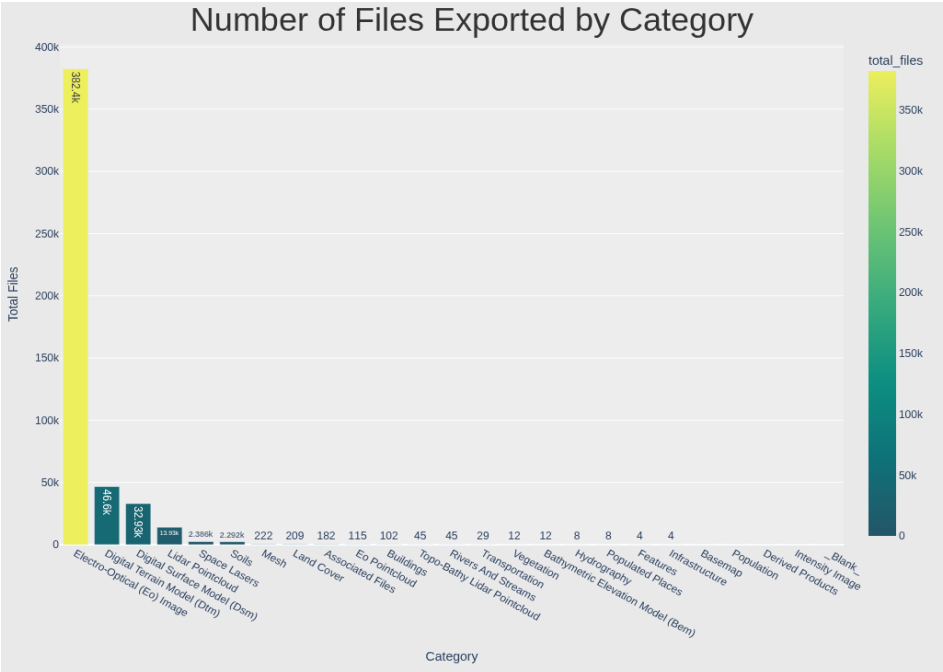
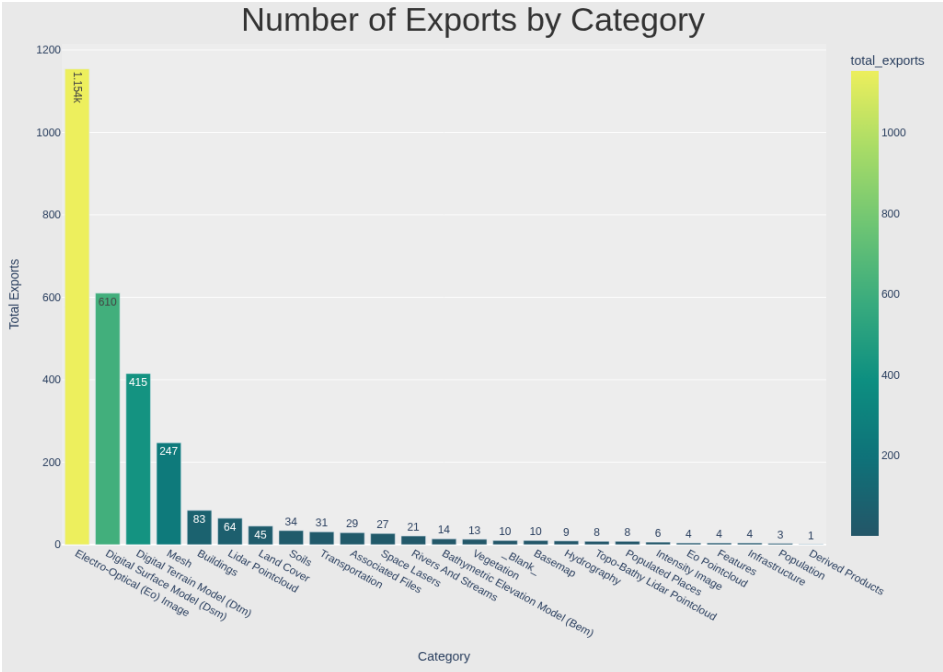
(U) Export Metrics Grouped by Agency



Number of Users who Exported by Agency

Agency	Total Users
Dept. of the Army (US Army)	70
U.S. Army Corps of Engineers	46
Other	37
Dept. of the Navy (US Navy and US Marine Corps)	27
National Geospatial-Intelligence Agency	26
Marine Corps Intelligence	25
Army Intelligence	21
Dept. of the Air Force (US Air Force and Space Force)	20
US Special Operations Command (SOCOM)	20
US Pacific Command (PACOM)	7
Air Force Intelligence	7
US Northern Command (NORTHCOM)	3
US European Command (EUCOM)	2
US Central Command (CENTCOM)	2
Naval Intelligence	2

(U) Export Metrics Grouped by Category



Number of Users who Exported by Category

Category	Total Users
Digital Surface Model (Dsm)	148
Digital Terrain Model (Dtm)	109
Electro-Optical (Eo) Image	95
Mesh	33
Land Cover	26
Lidar Pointcloud	21
Buildings	16
Space Lasers	11
Soils	9
Transportation	9
Bathymetric Elevation Model (Bem)	8
_Blank_	6
Rivers And Streams	5
Hydrography	4
Topo-Bathy Lidar Pointcloud	4