

Weather in your city

Weather in your city

[? Search](#)

Weimar, DE



18.1 °C

Clouds

get at 2015.09.02 04:47

Wind	Gentle Breeze 3.6 m/s West-southwest (250)
Cloudiness	scattered clouds
Pressure	1018 hpa
Humidity	55 %
Sunrise	23:30
Sunset	13:1
Geo coords	[11.32, 50.98]




FREE SHIPPING +
FREE RETURNS


25% OFF!

BEDROOM + BATH


[SHOP NOW ▶](#)



Privacy feeling optional?



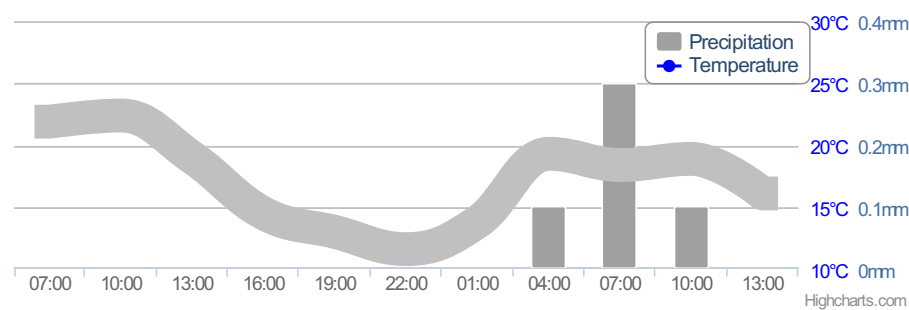
Maybe it's
your browser.



Get Firefox

Main Daily Hourly Chart Map Satellite










Next hours



21.91C	22.44C	18.95C	14.52C	13.03C	11.59C	13.76C	19.34C	18.4C	18.92C	16.07C
2.57m/s	2.06m/s	1.17m/s	1.67m/s	1.31m/s	1.22m/s	1.22m/s	2.42m/s	2.55m/s	4.01m/s	2.57m/s
997.5	996.46	996.27	996.33	995.75	994.48	994.17	994.57	993.94	993.47	993.69

Next days

2 Sen		20.8°C	12.2°C	light rain	2.57m/s	clouds: 8%, 997.5 hpa
3 Sen		17.8°C	9.4°C	light rain	2.55m/s	clouds: 36%, 993.94 hpa
4 Sen		16.7°C	12.2°C	light rain	6.57m/s	clouds: 0%, 992.75 hpa
5 Sen		16.5°C	11.1°C	light rain	6.86m/s	clouds: 76%, 993.22 hpa

6 Sen		13.7°C 9.7°C moderate rain 5.23m/s clouds: 52%, 988.04 hpa
7 Sen		12.2°C 10.2°C moderate rain 6.83m/s clouds: 81%, 992.09 hpa
8 Sen		13.3°C 6.4°C moderate rain 2.89m/s clouds: 56%, 992.94 hpa
9 Sen		14.4°C 4.8°C light rain 4.44m/s clouds: 10%, 1000.26 hpa
10 Sen		16.7°C 10.9°C light rain 6.62m/s clouds: 0%, 1001.41 hpa
11 Sen		17.5°C 10.5°C light rain 5.65m/s clouds: 9%, 996.82 hpa
12 Sen		19.2°C 10.5°C sky is clear 5.86m/s clouds: 0%, 996.05 hpa
13 Sen		20.1°C 10.9°C sky is clear 5.84m/s clouds: 0%, 996.29 hpa
14 Sen		21°C 12.4°C sky is clear 6.37m/s clouds: 1%, 992.2 hpa



Weather in your city

- Find your city
- Interactive weather maps
- Interactive satellite image maps

How to work with API

- Weather API for developers
- Current weather
- 5 day / 3 hour weather forecast
- 16 day / daily weather forecast
- Hourly historical data
- Data from weather stations

- [How to work with API key](#)
- [Examples of API use](#)
- [Price of service and support](#)

Map layers

- [Examples of OpenWeatherMap weather map layers](#)
- [Embed weather maps with array of data](#)
- [Embed weather maps with tile server](#)

What technologies we use

- [OpenWeatherMap technology](#)
- [Meteorological models](#)
- [Meteorological data sources](#)

Find a bug? Have a question or idea? Welcome to **Support center**

Weather station network

- [How to connect your weather station](#)
- [Network of weather stations in real time](#)
- [OpenWeatherMap weather station prototype](#)
- [DIY weather station projects](#)

Go Social

Stay in touch with us:



© 2012-2015 OWM Inc. [About company](#) | [Privacy Policy](#) | [Terms of Service](#)