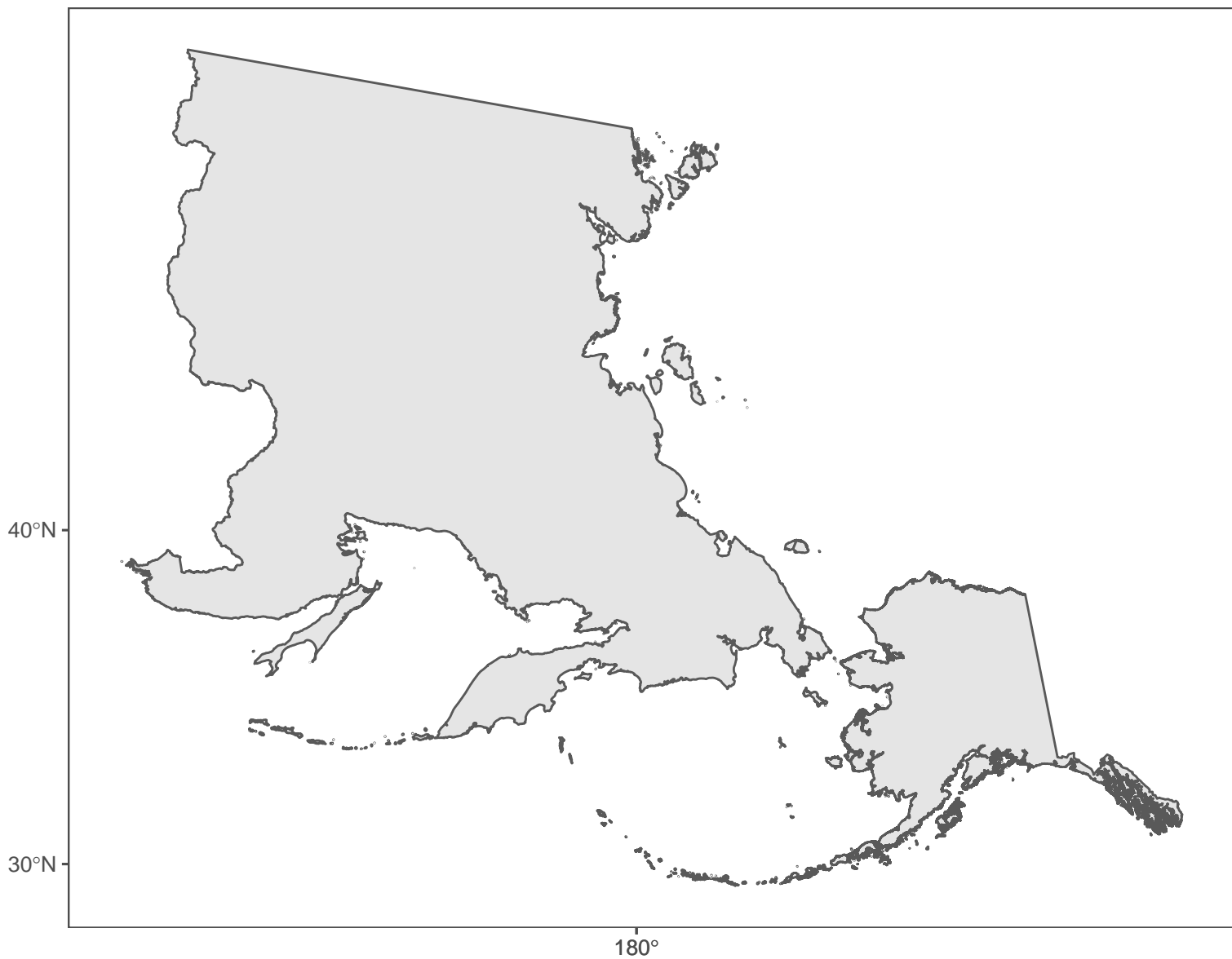
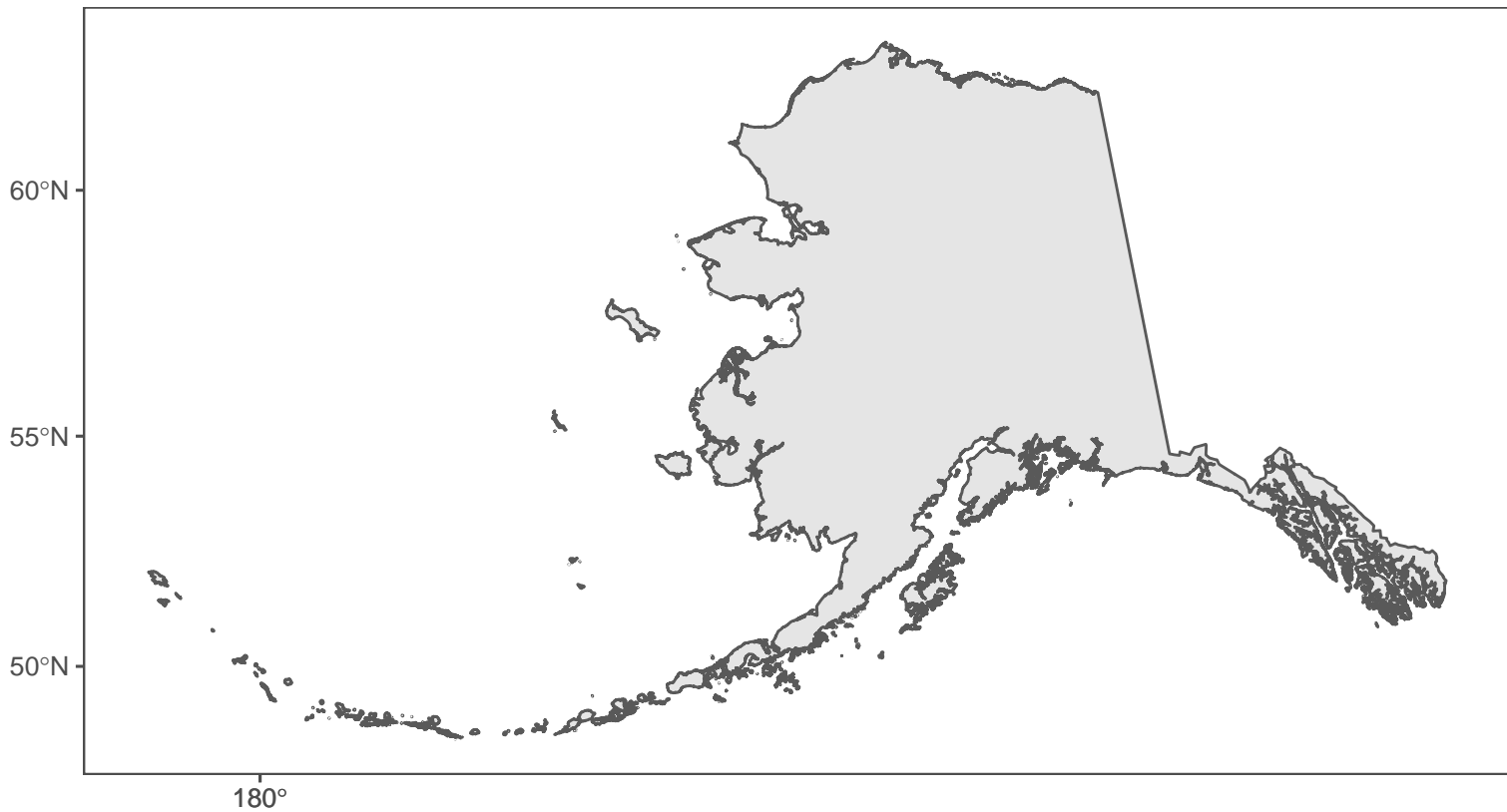


File: ak_russia.shp; CRS: NAD_1983_Albers



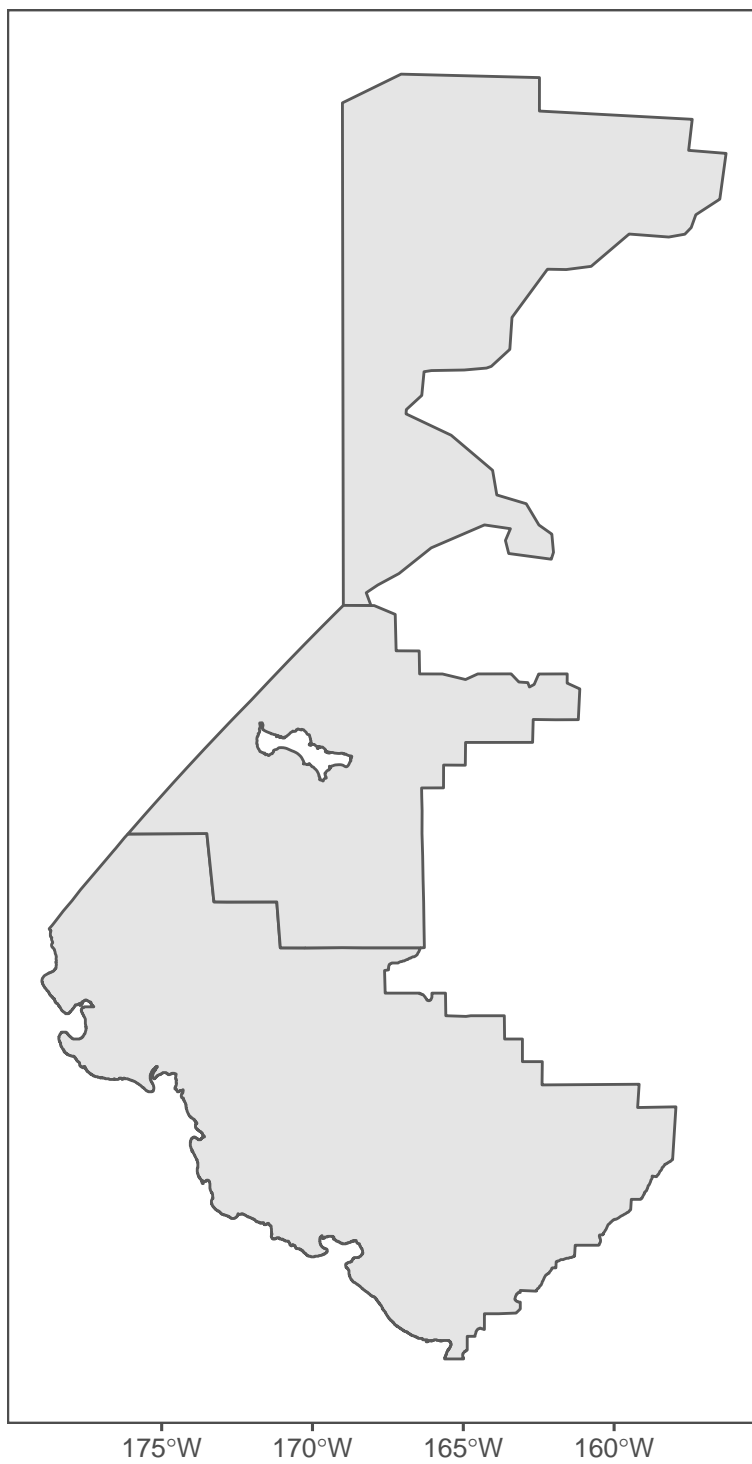
File: akland.shp; CRS: NAD_1983_Albers



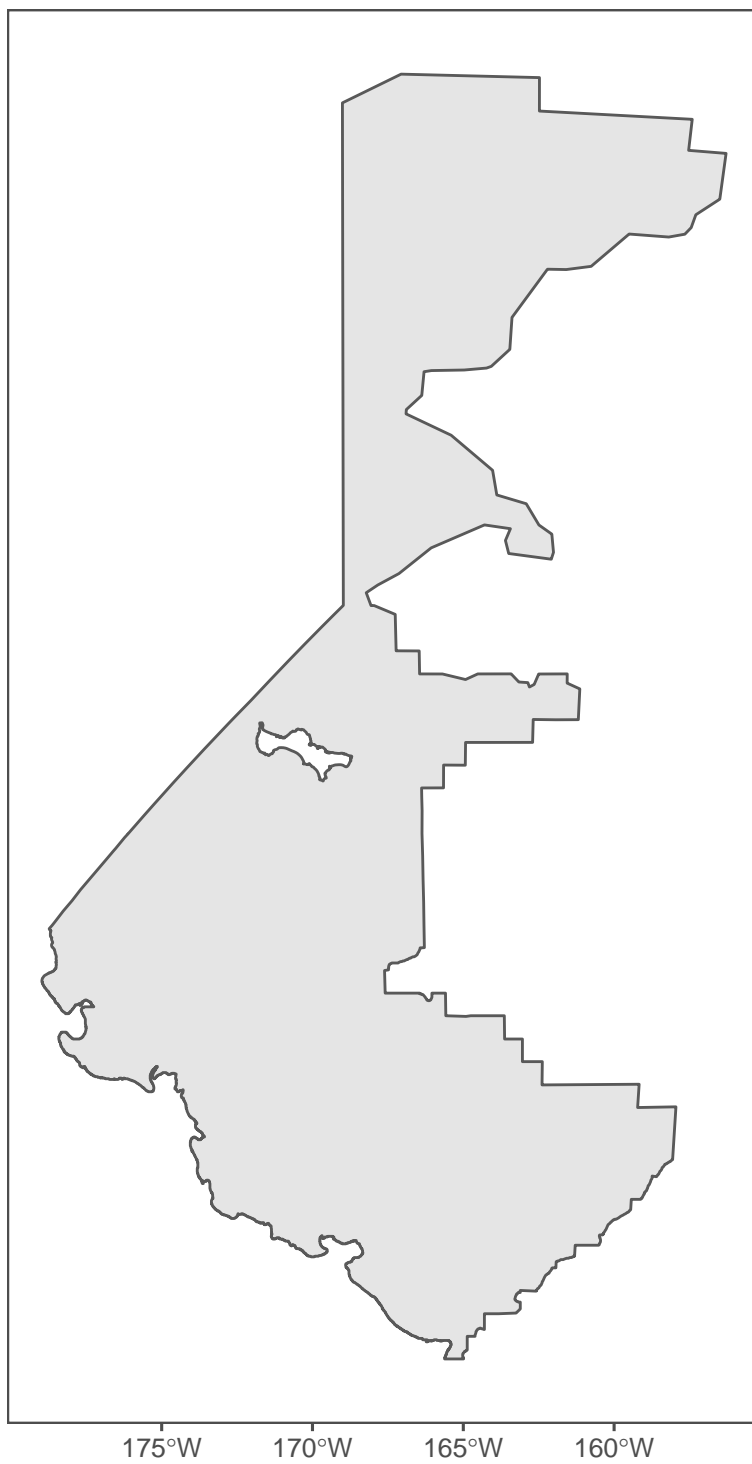




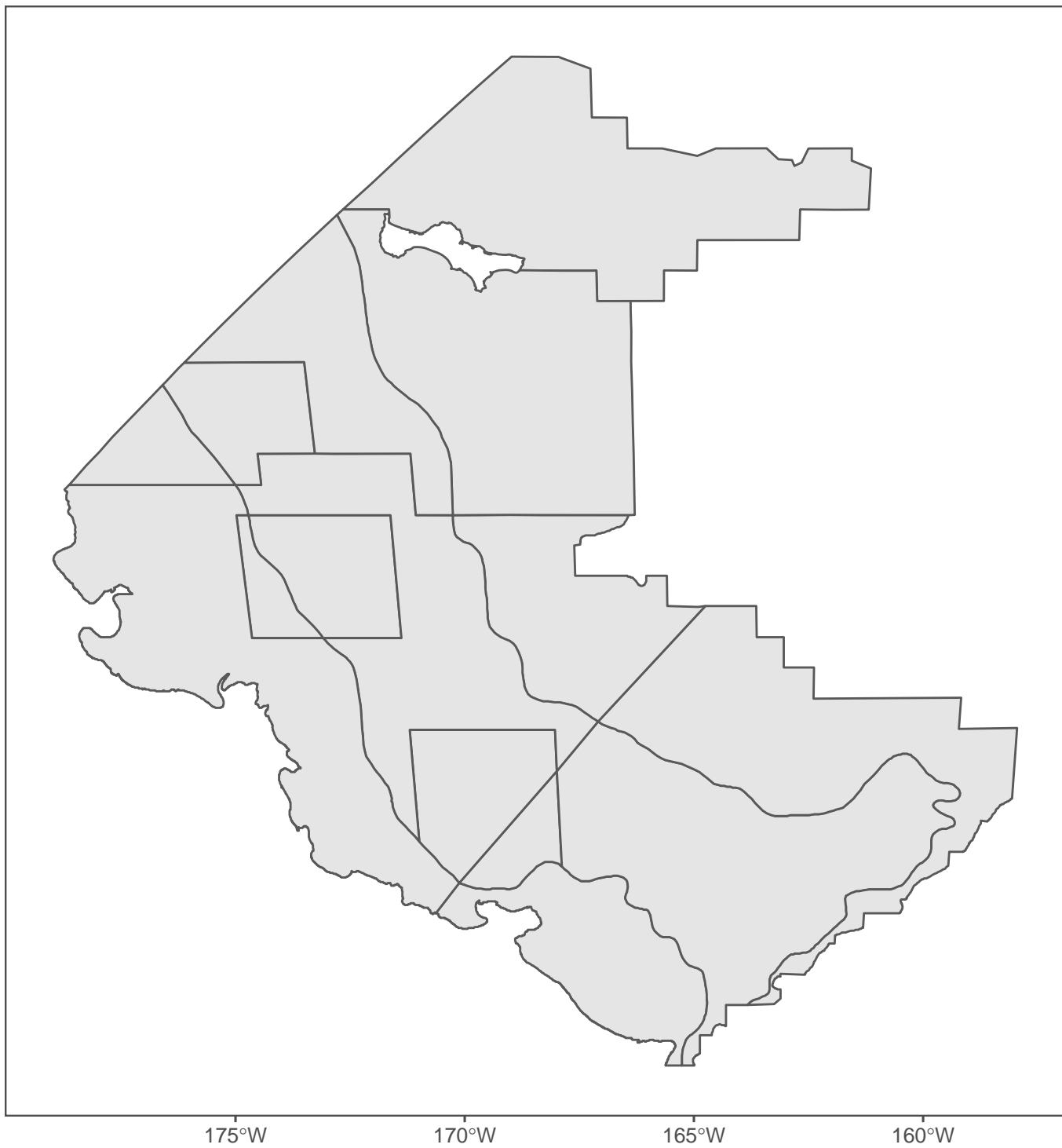
File: ebs_chukchi_strata.shp; CRS: NAD83

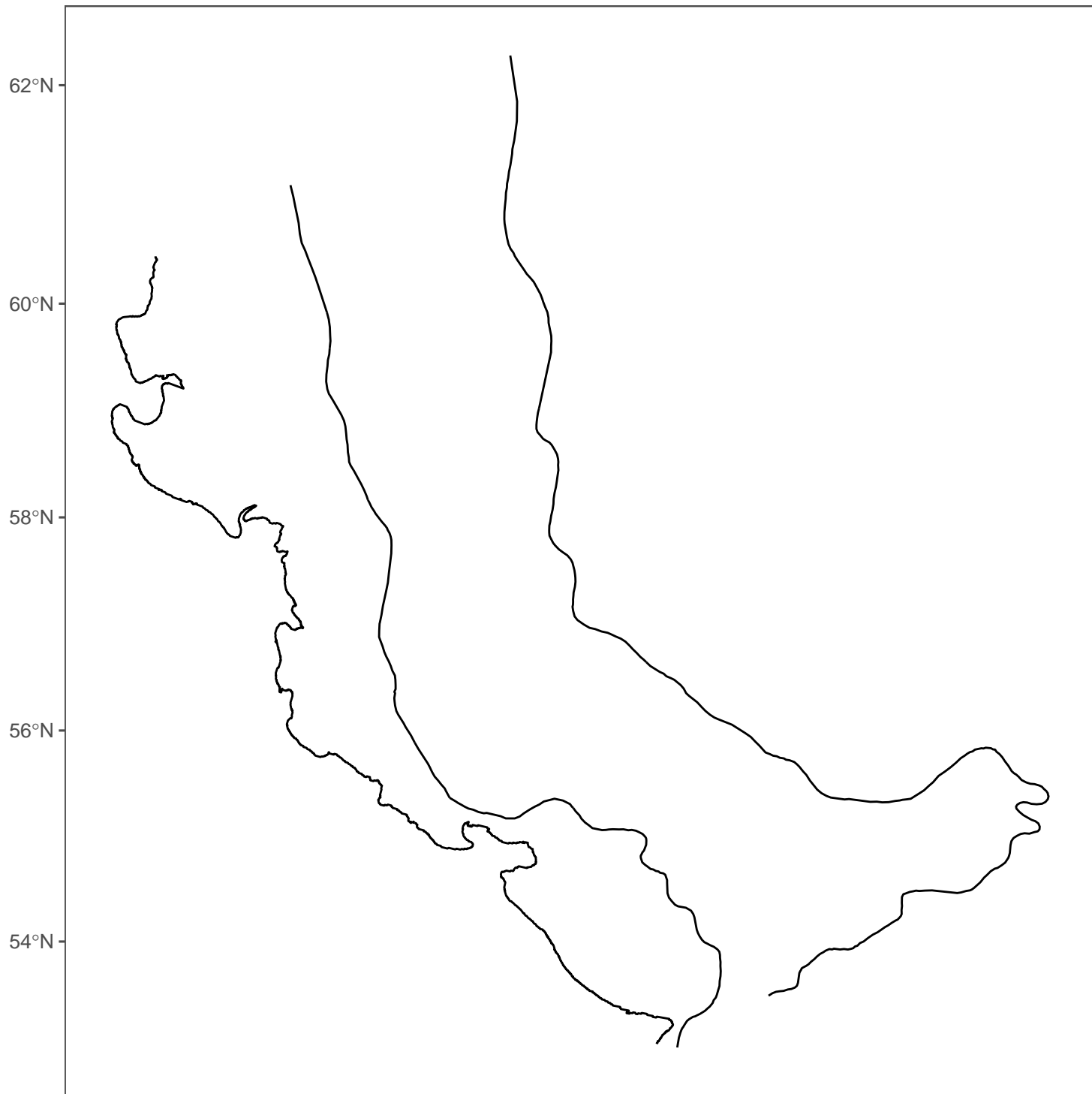


File: ebs_chukchi_survey_boundary.shp; CRS: NAD83

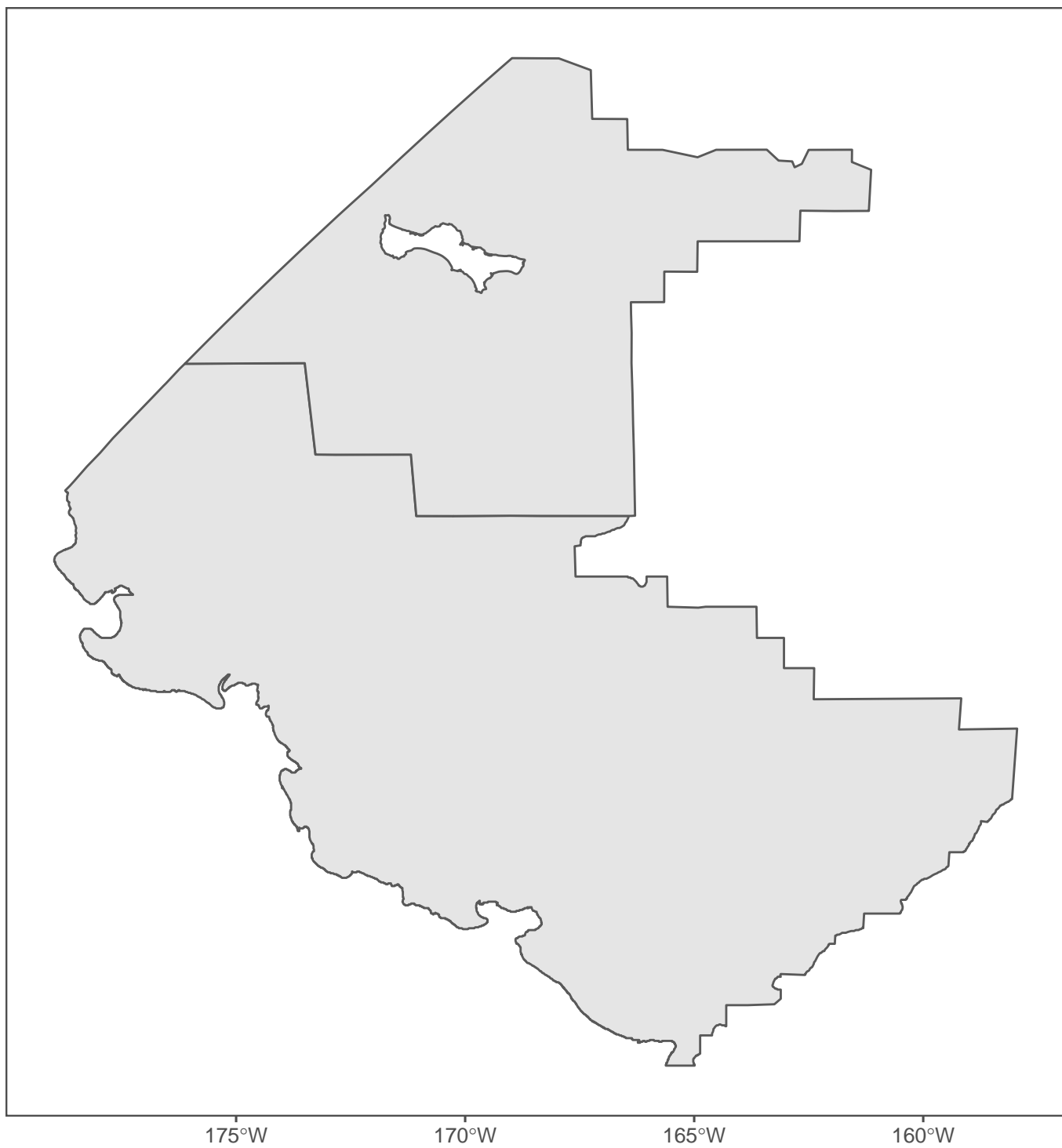


File: ebs_strata.shp; CRS: NAD83

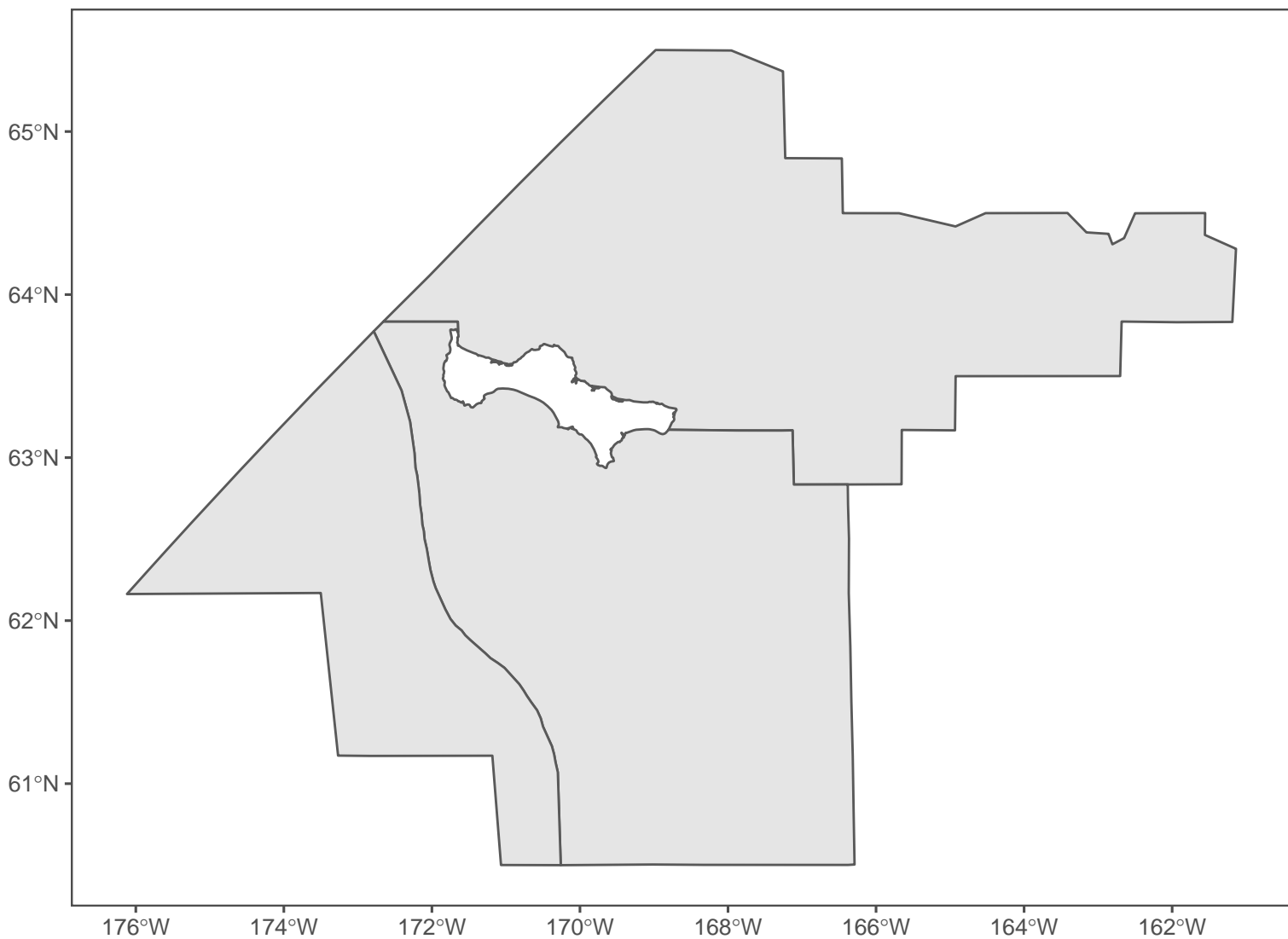




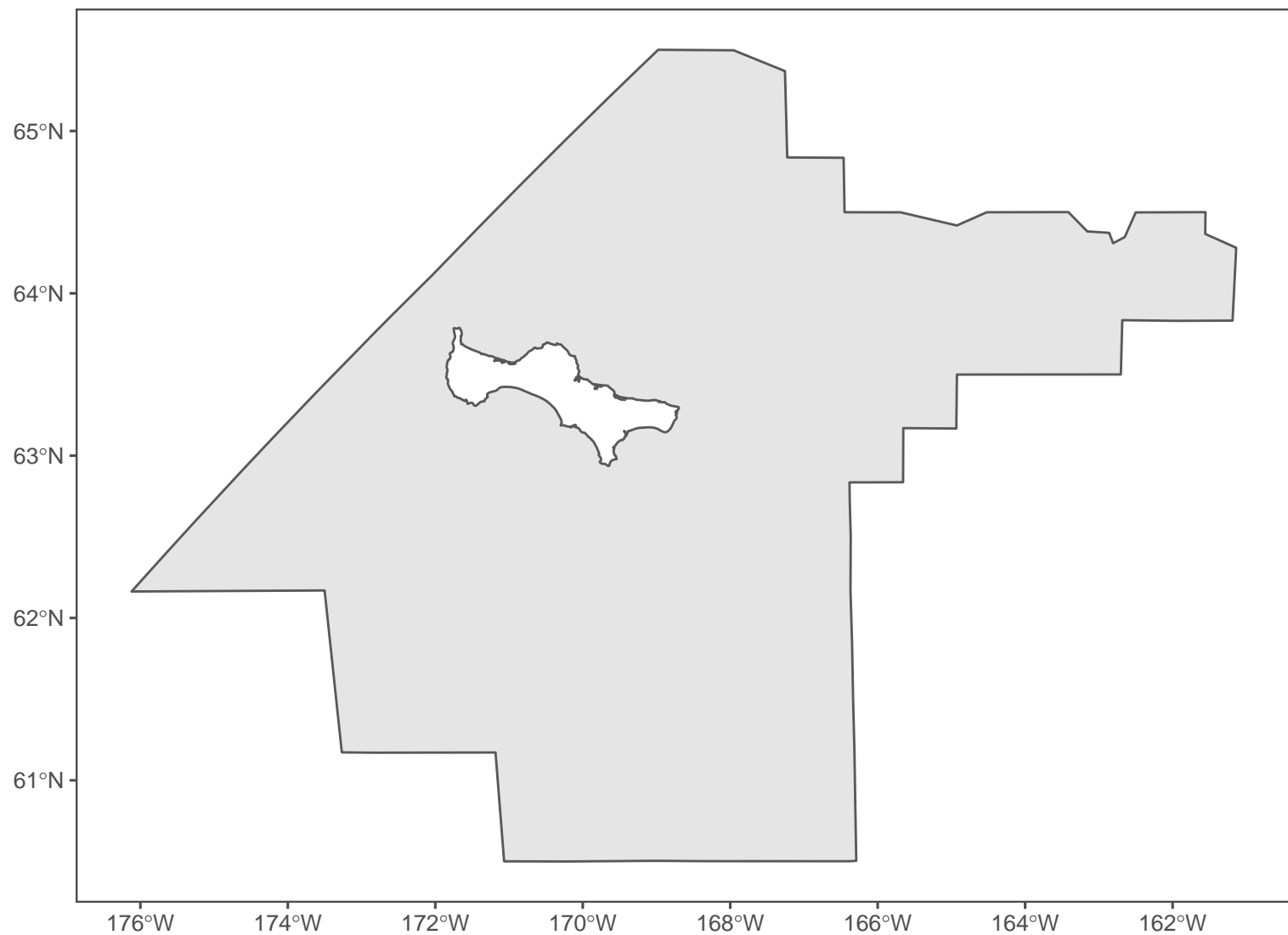
File: ebs_survey_boundary.shp; CRS: NAD83



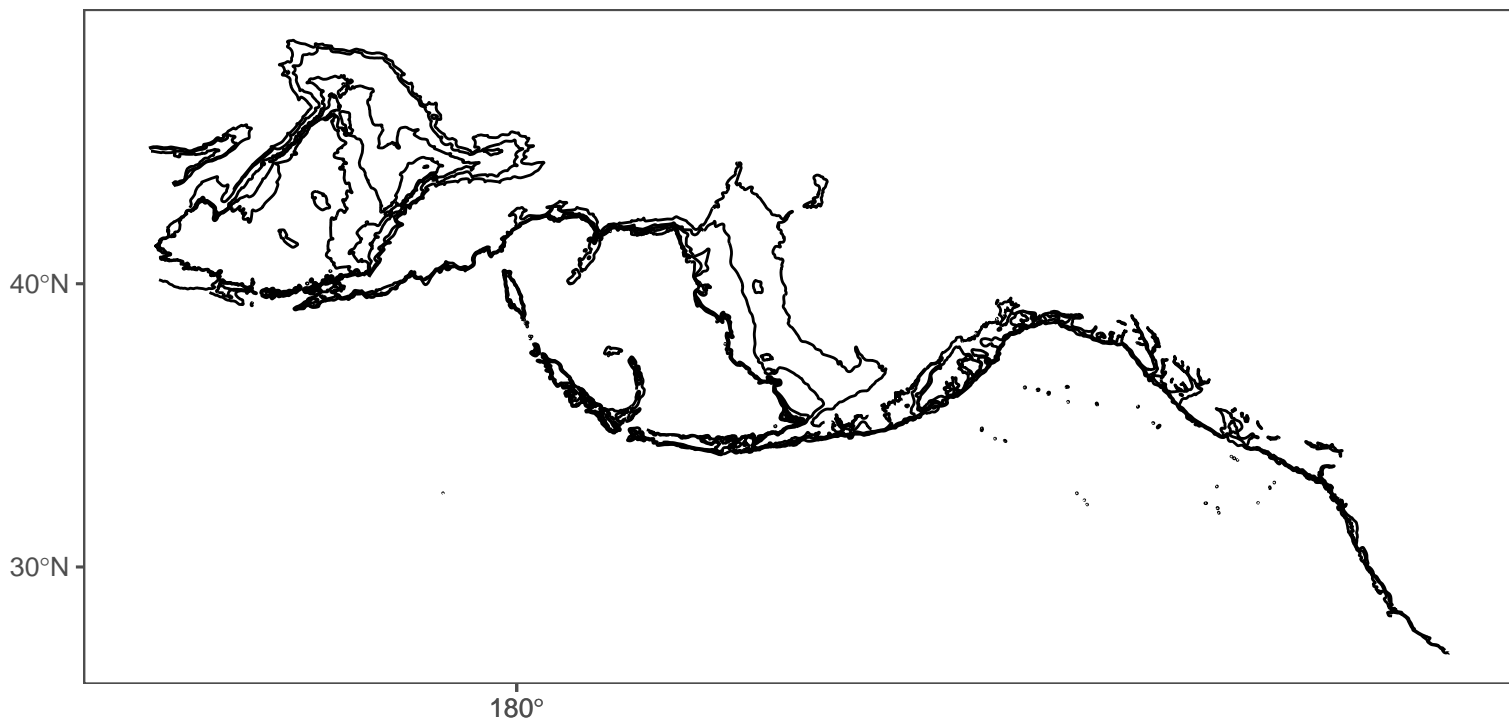
File: nebs_strata.shp; CRS: NAD83



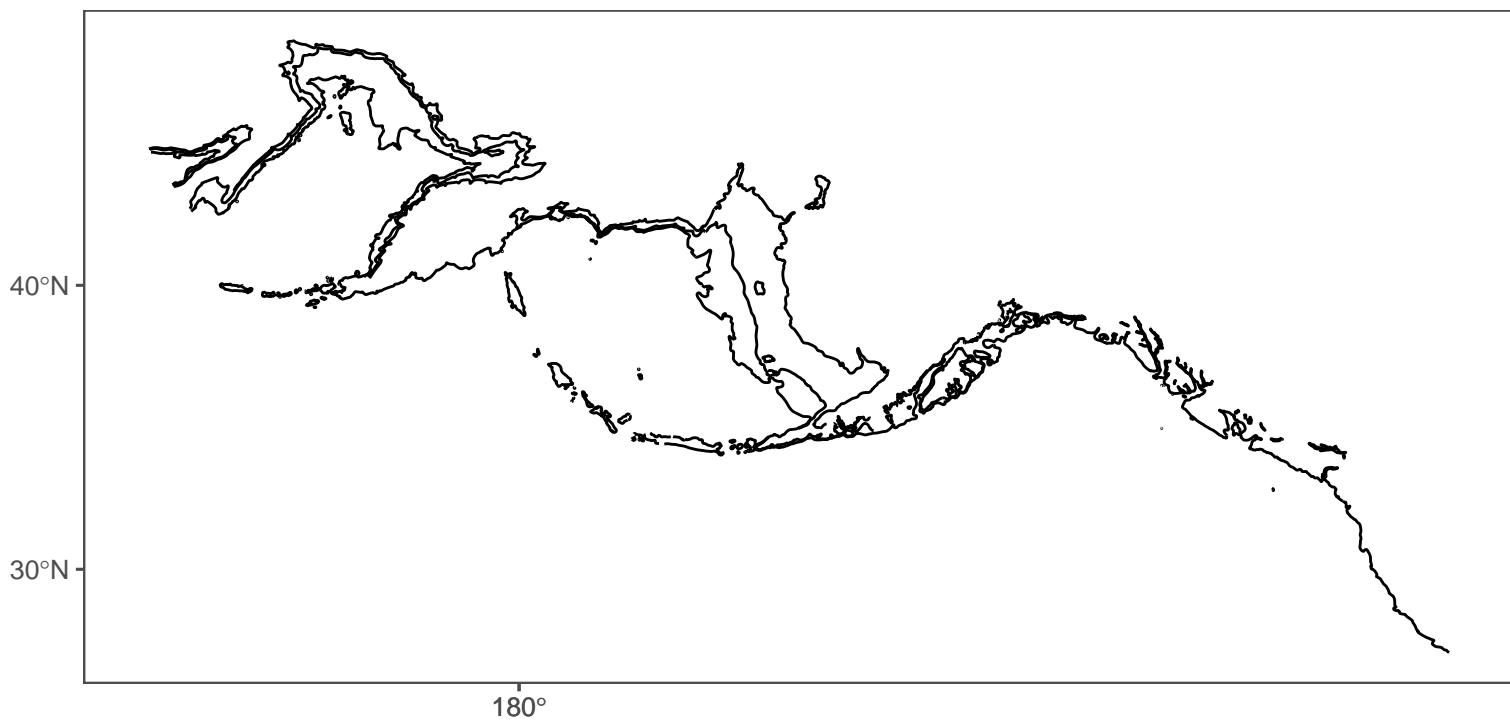
File: nebs_survey_boundary.shp; CRS: NAD83



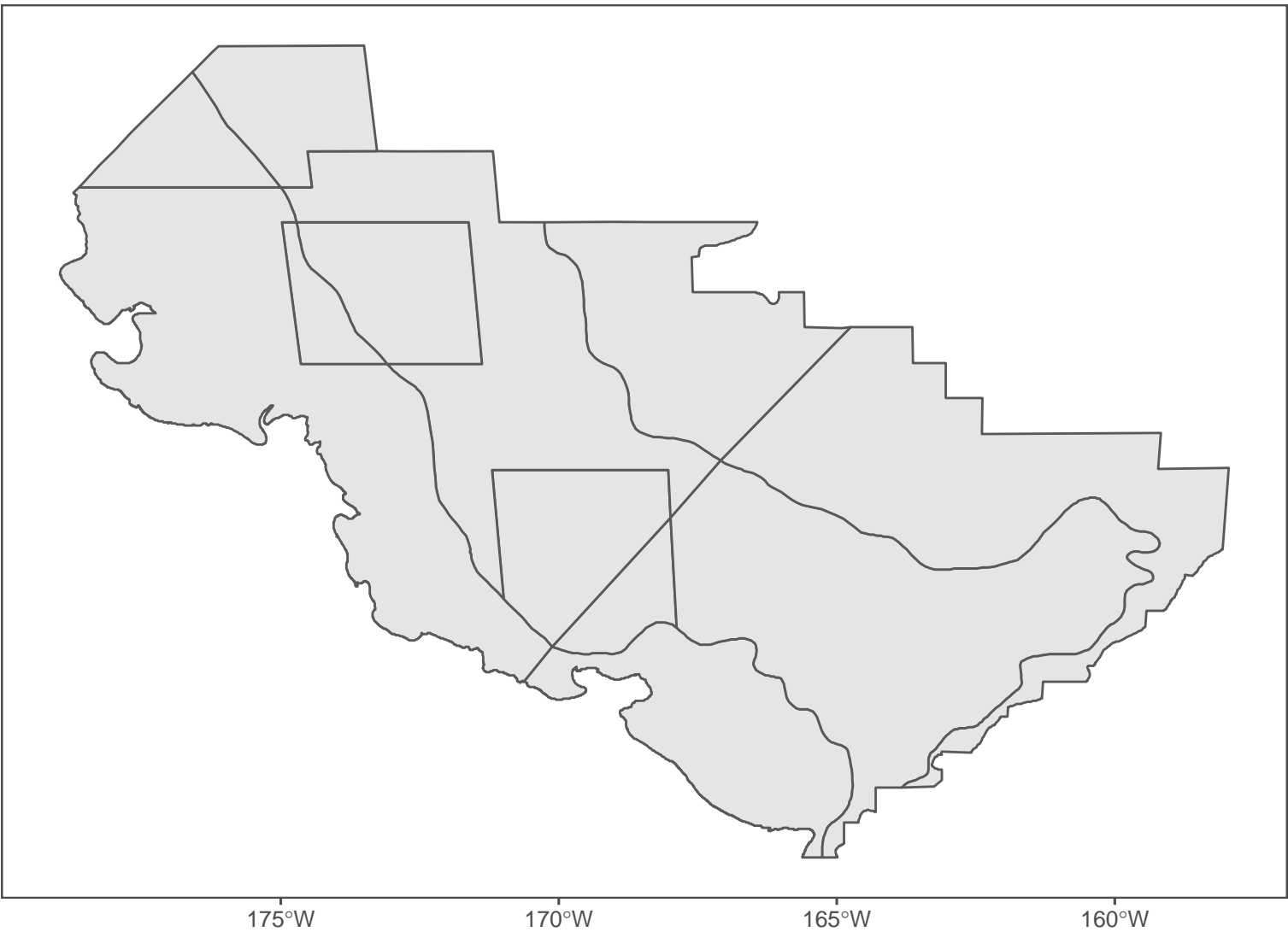
File: npac_0-1000_meters.shp; CRS: NAD_1983_Albers



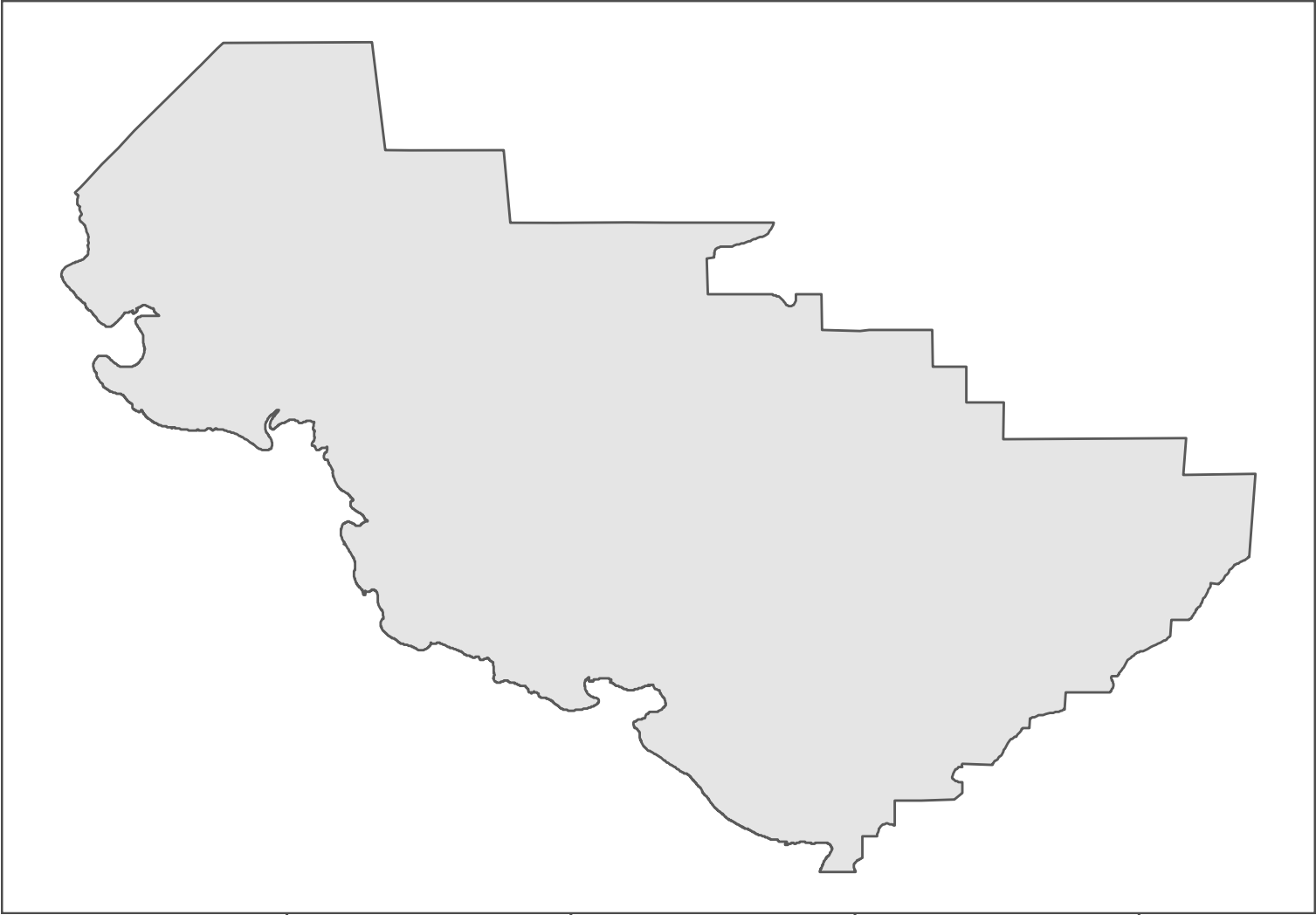
File: npac_0-200_meters.shp; CRS: NAD_1983_Albers



File: sebs_strata.shp; CRS: NAD83



File: sebs_survey_boundary.shp; CRS: NAD83



175°W

170°W

165°W

160°W