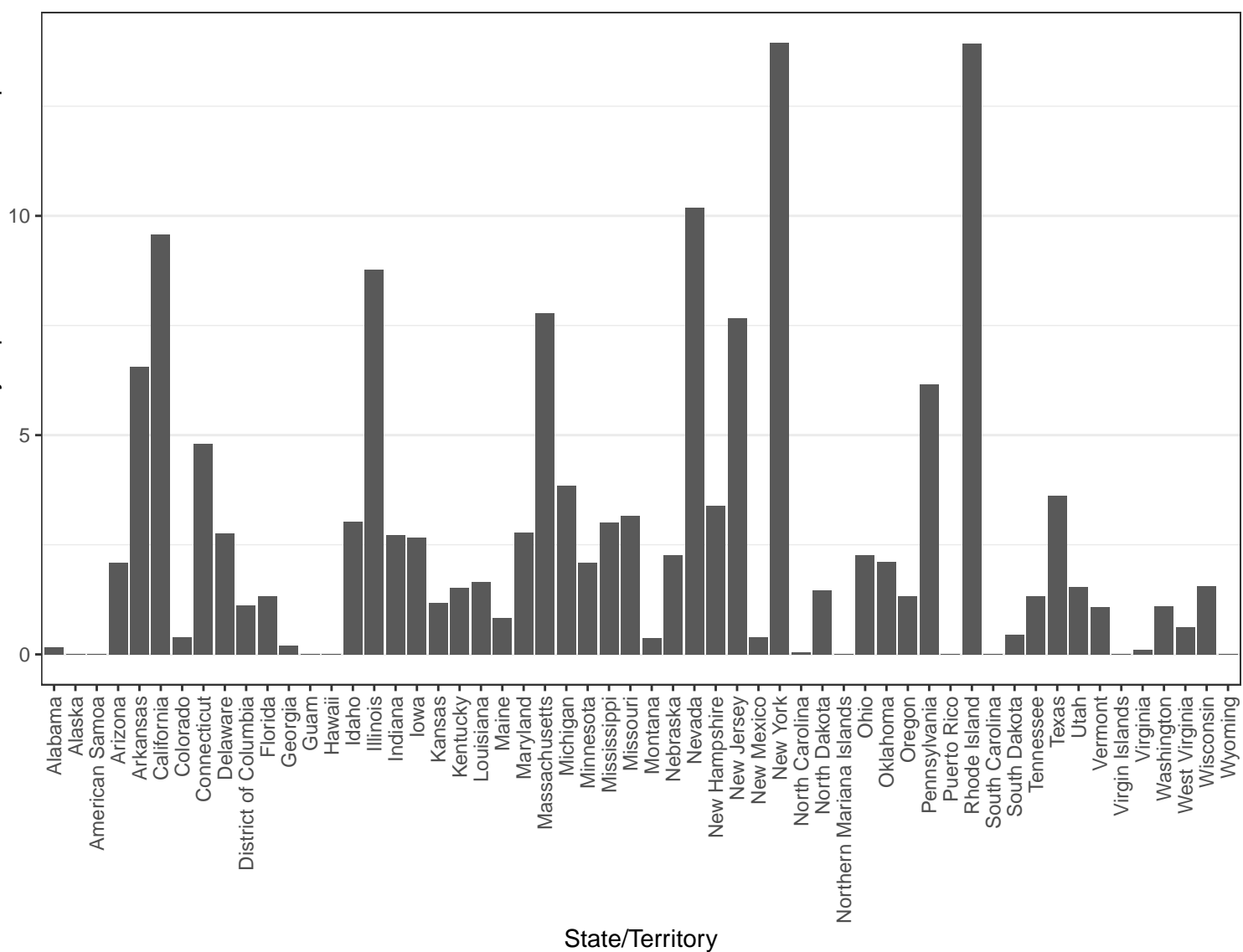
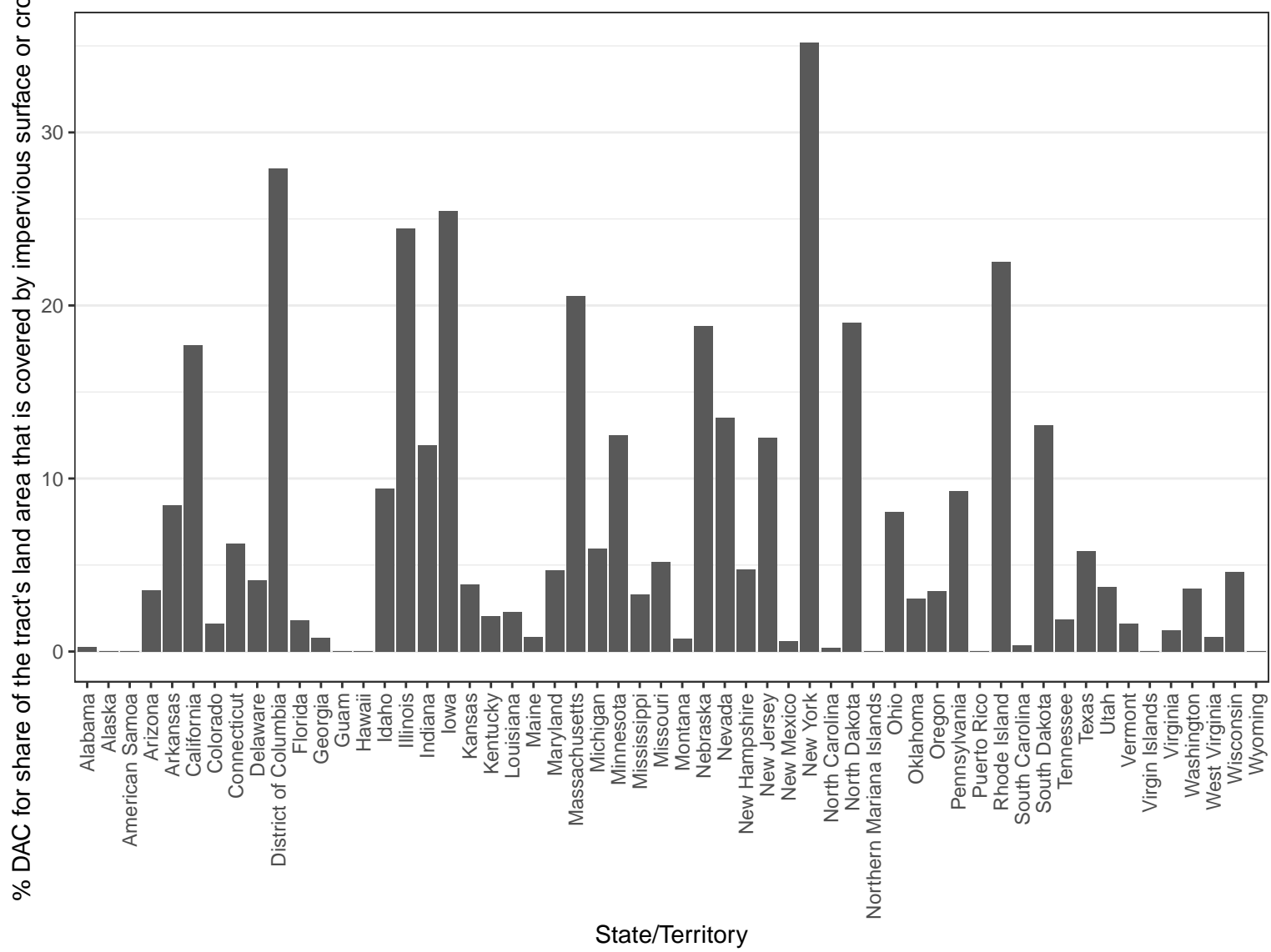
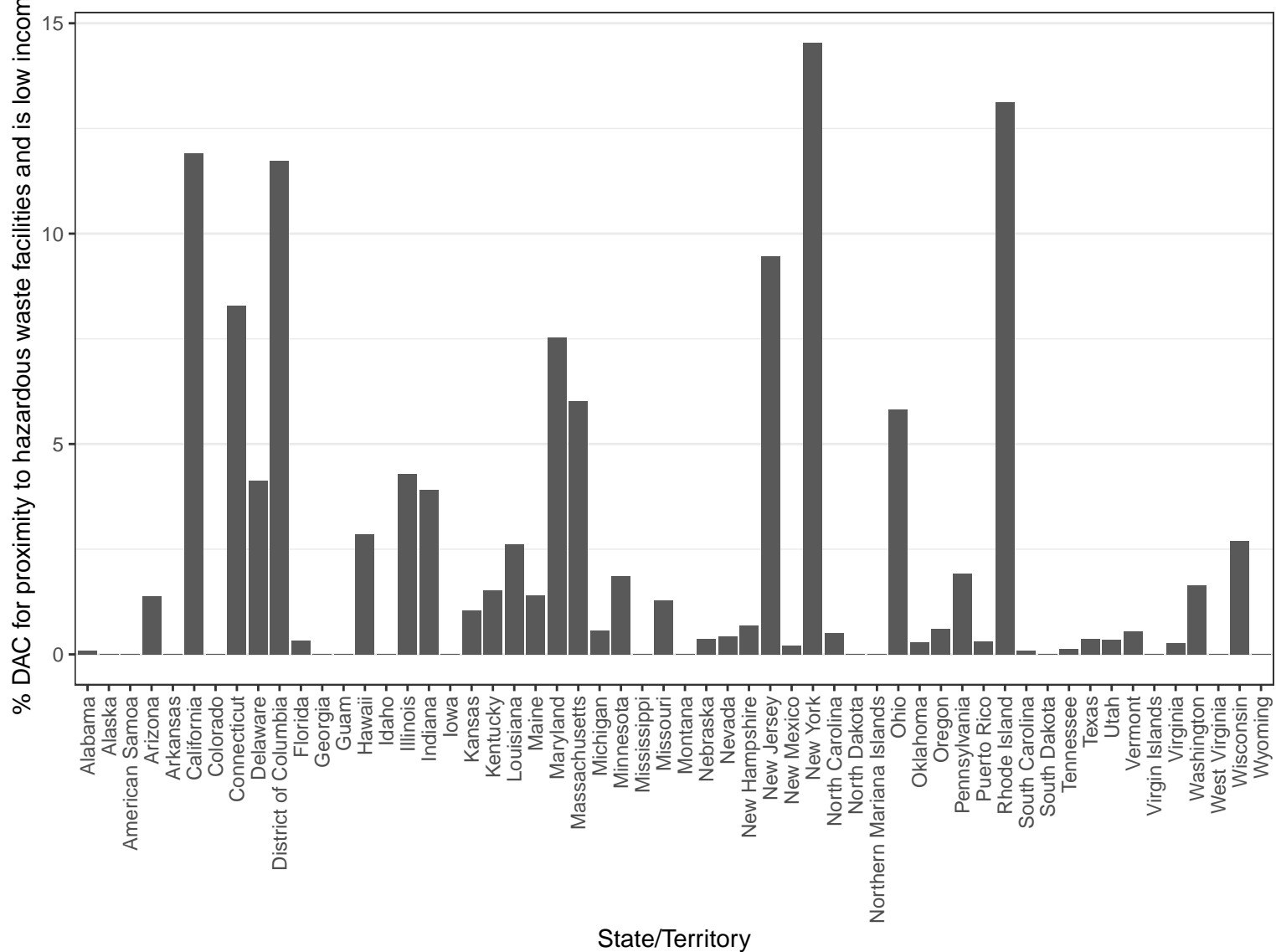


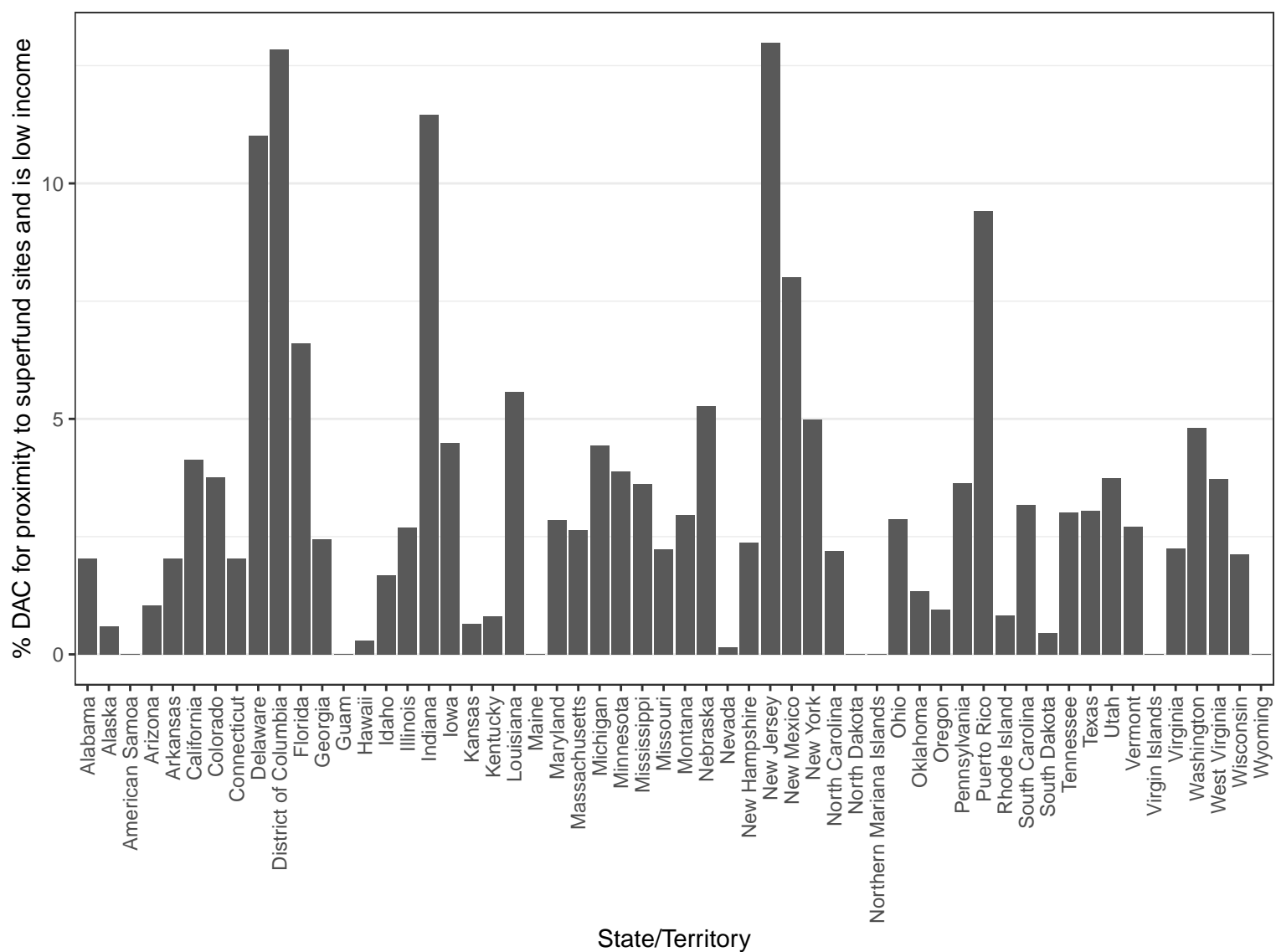
Percentage of land area that is covered by impervious surface or cropland as a share of the tract's land area

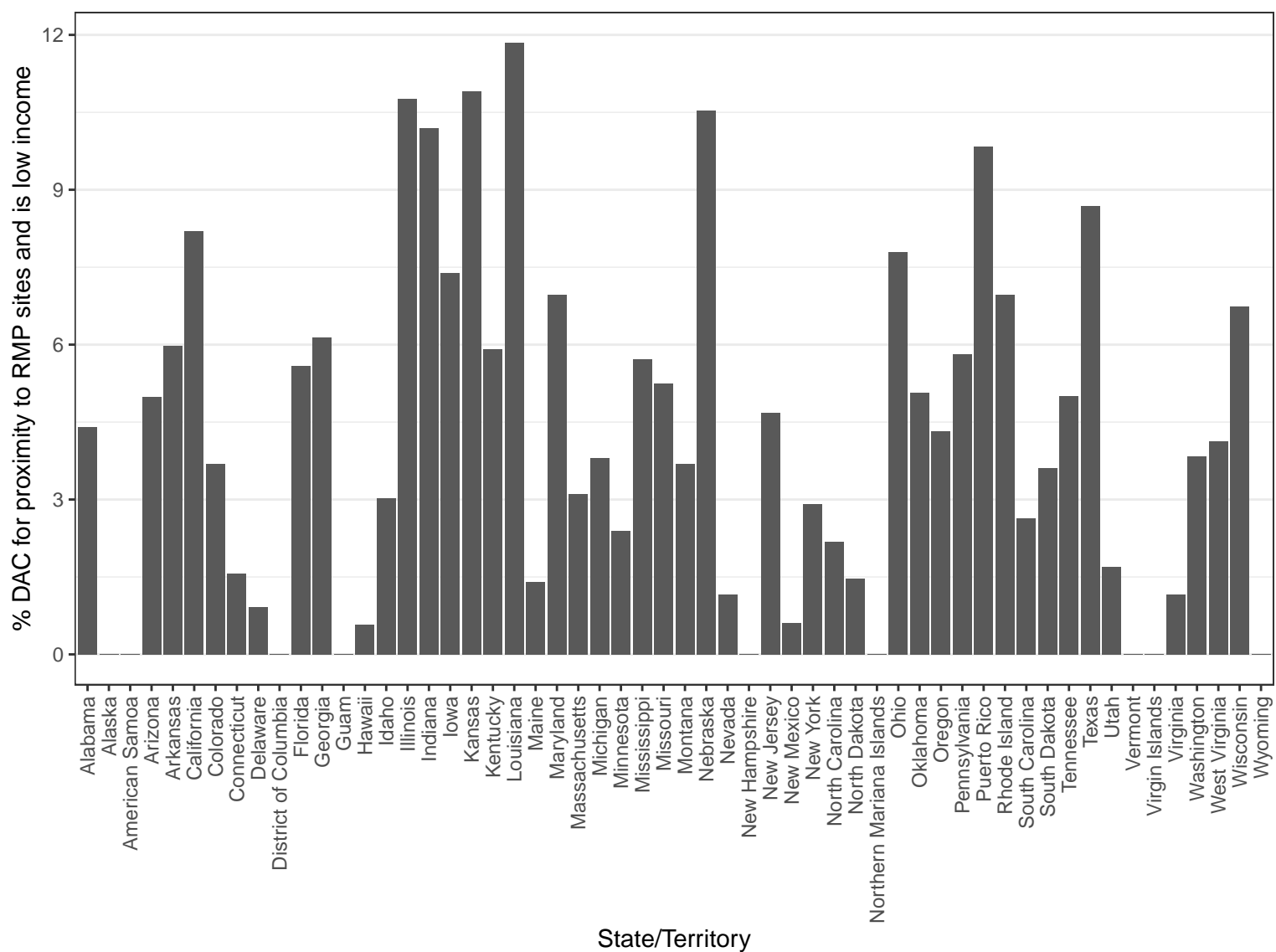


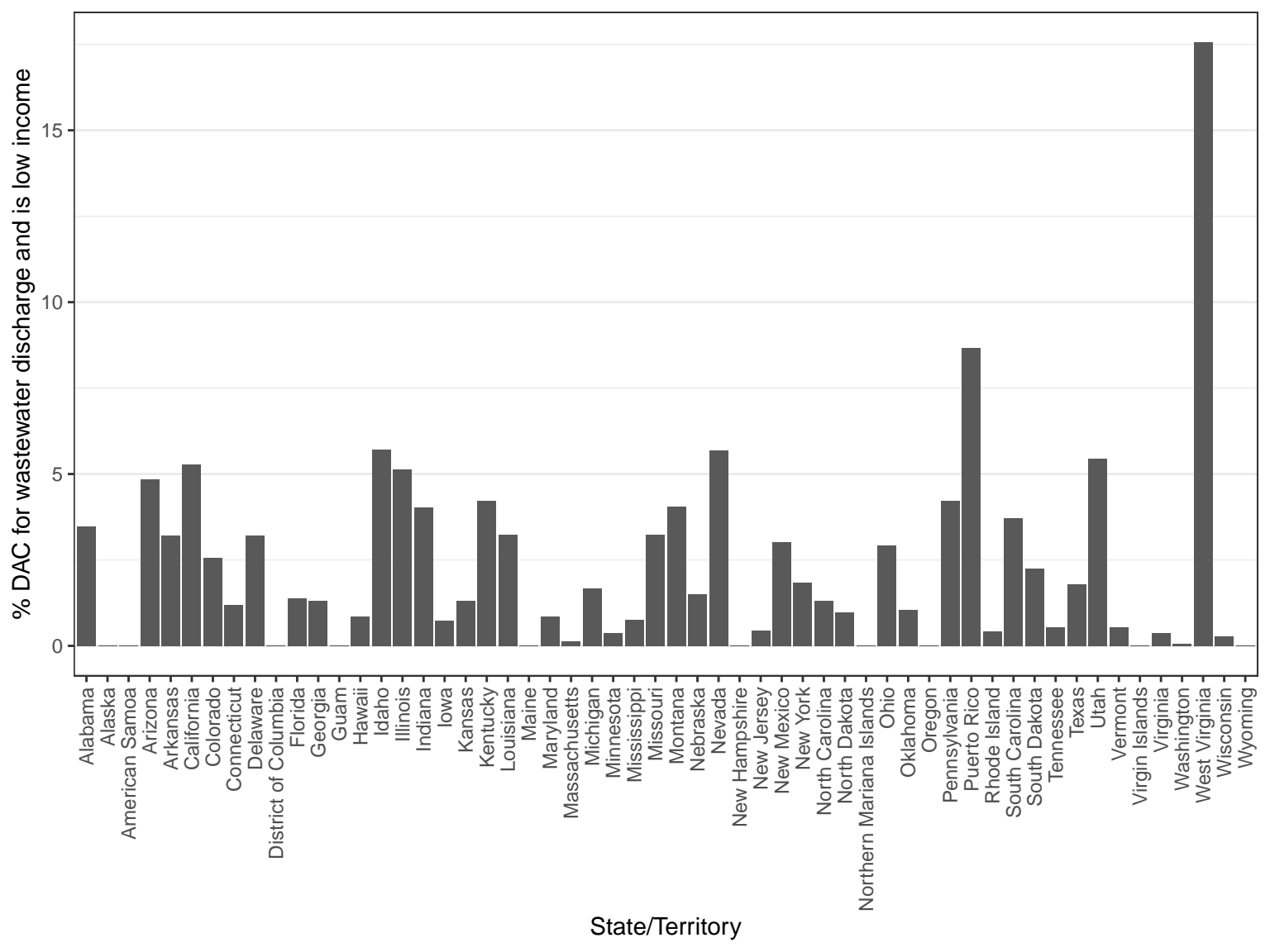


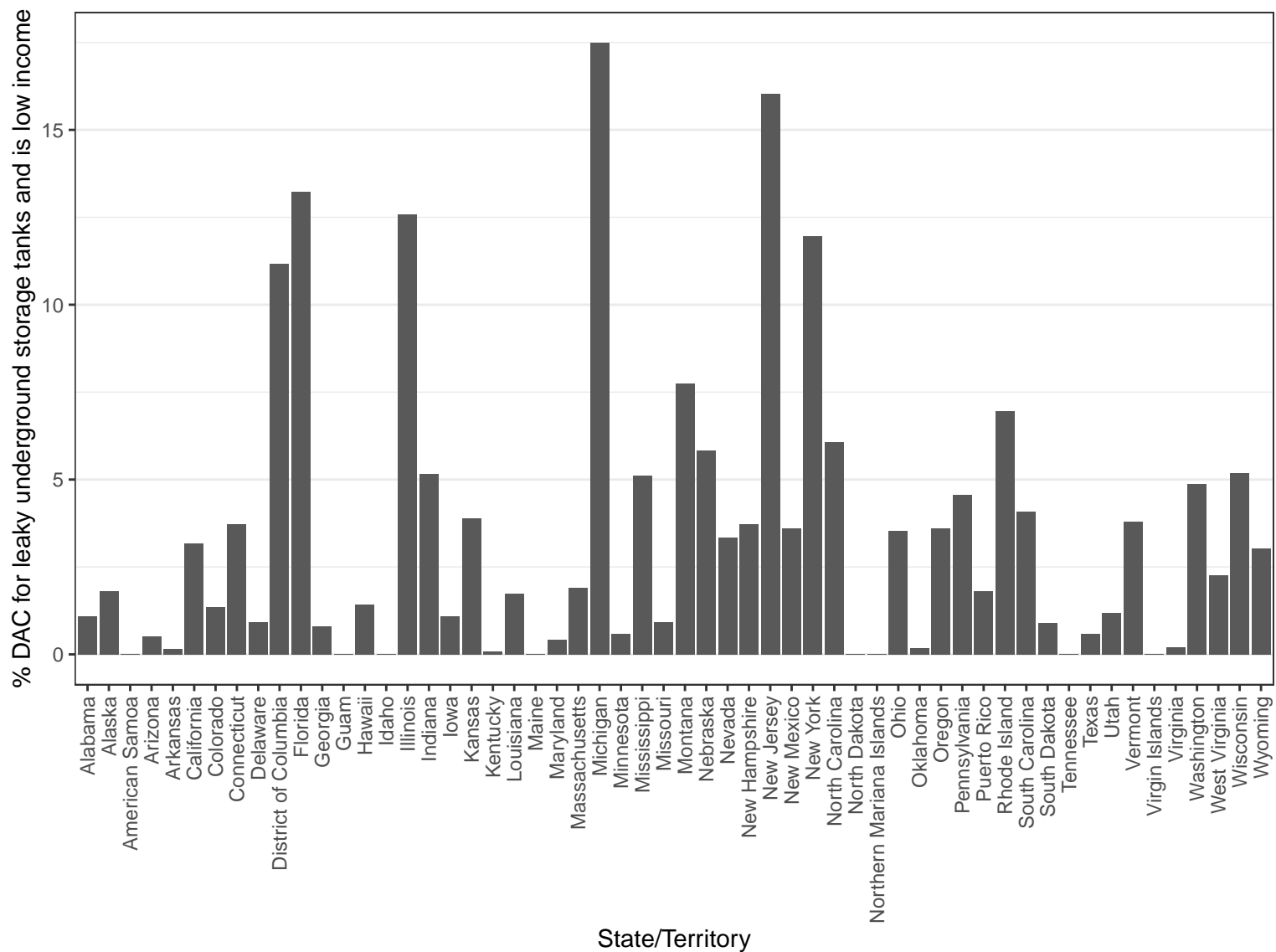












% DAC for asthma and is low income

