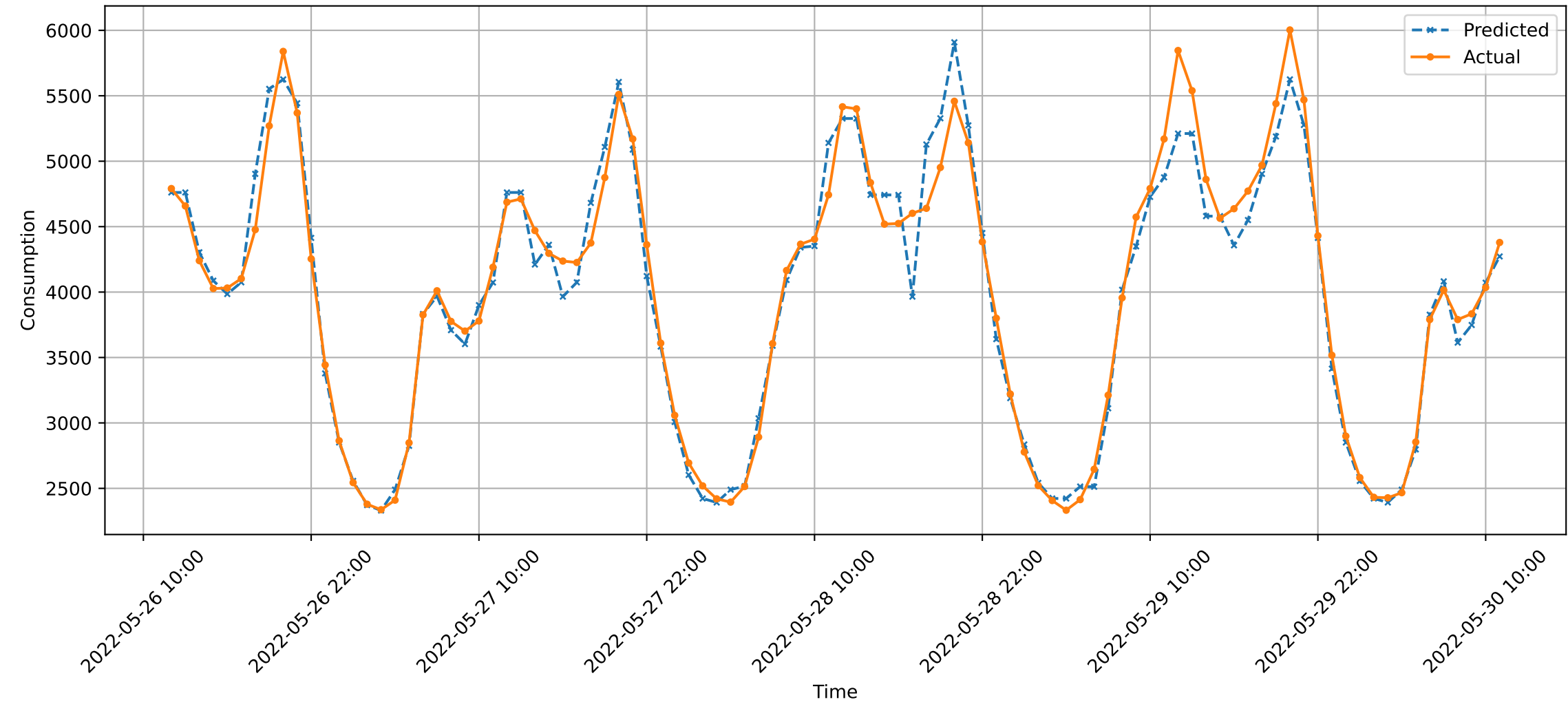
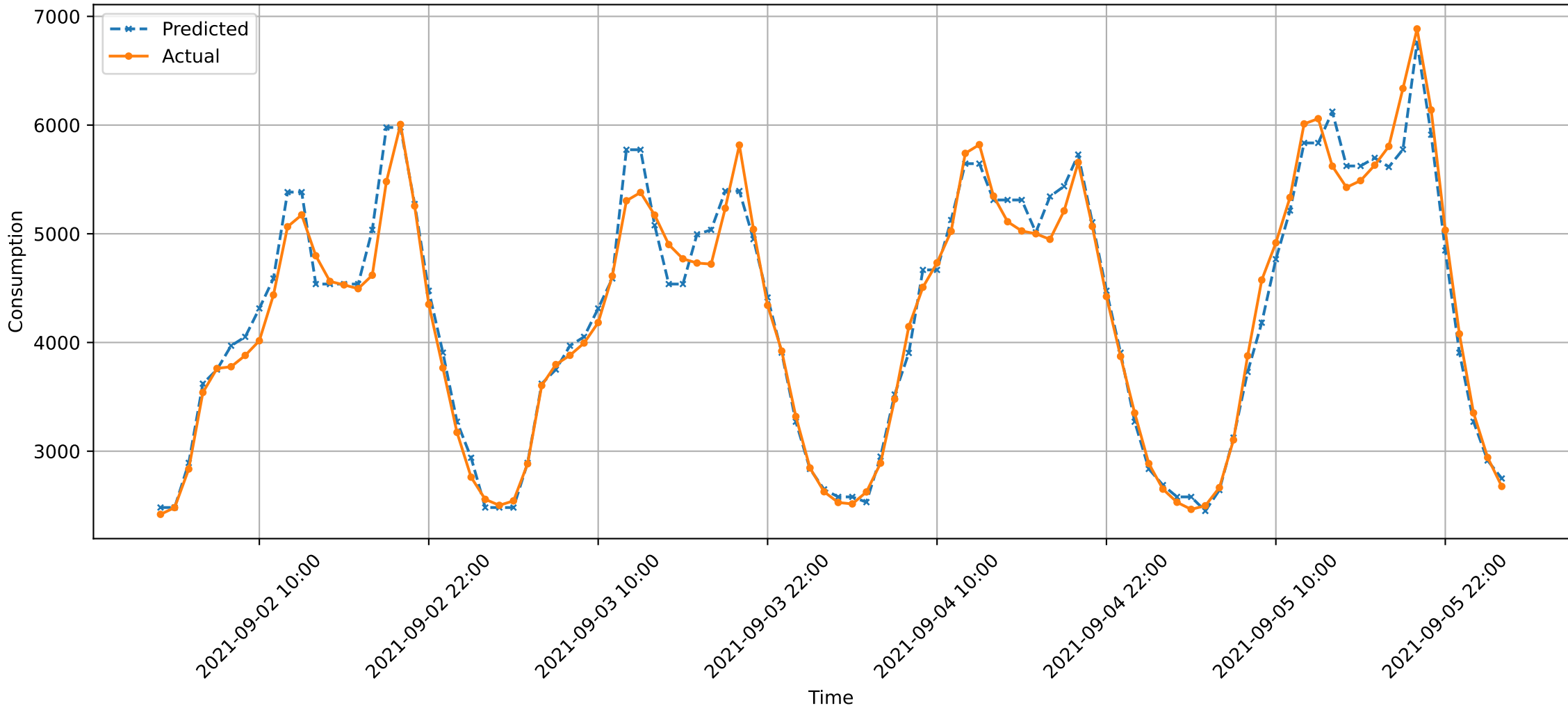


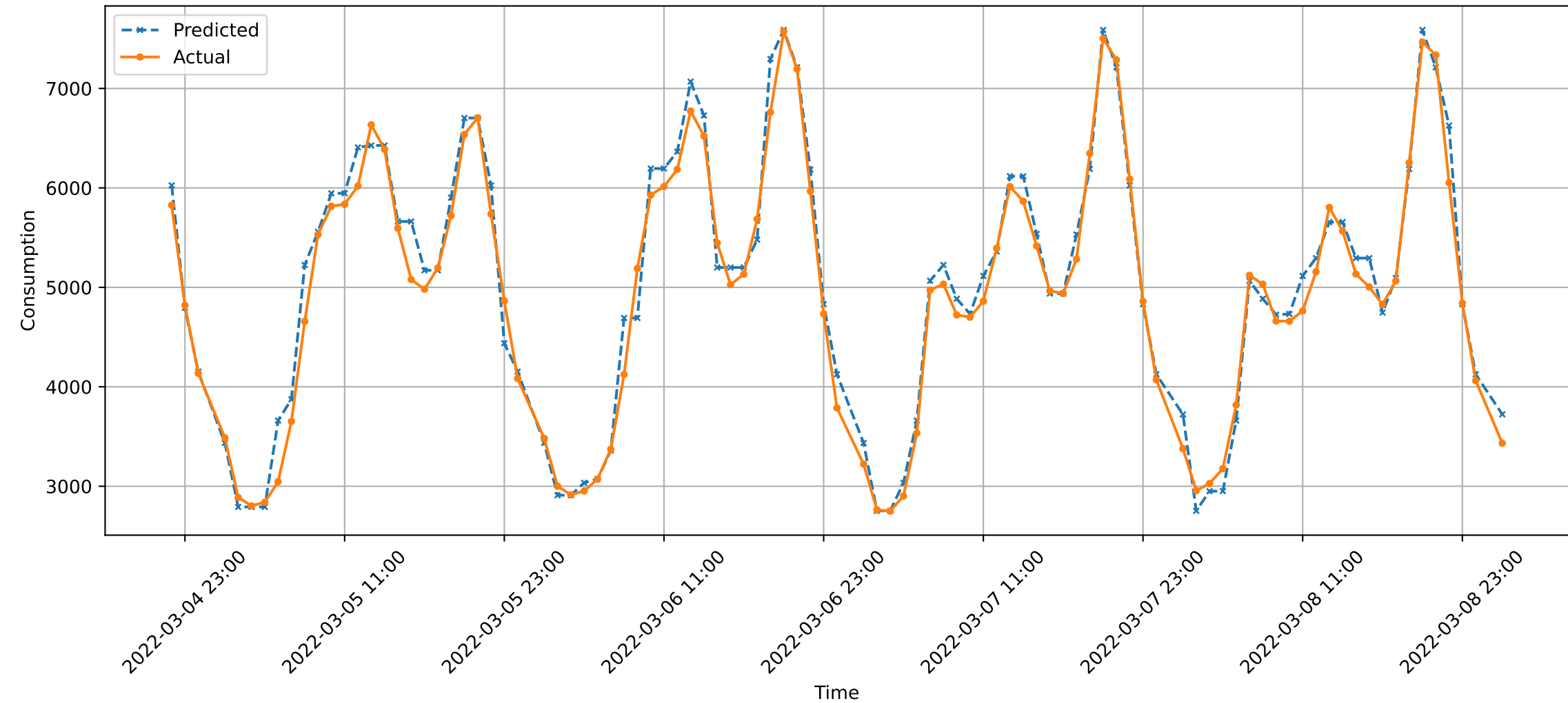
Actual vs Predicted Consumption
Postal Code: 25001 (Decision Tree)



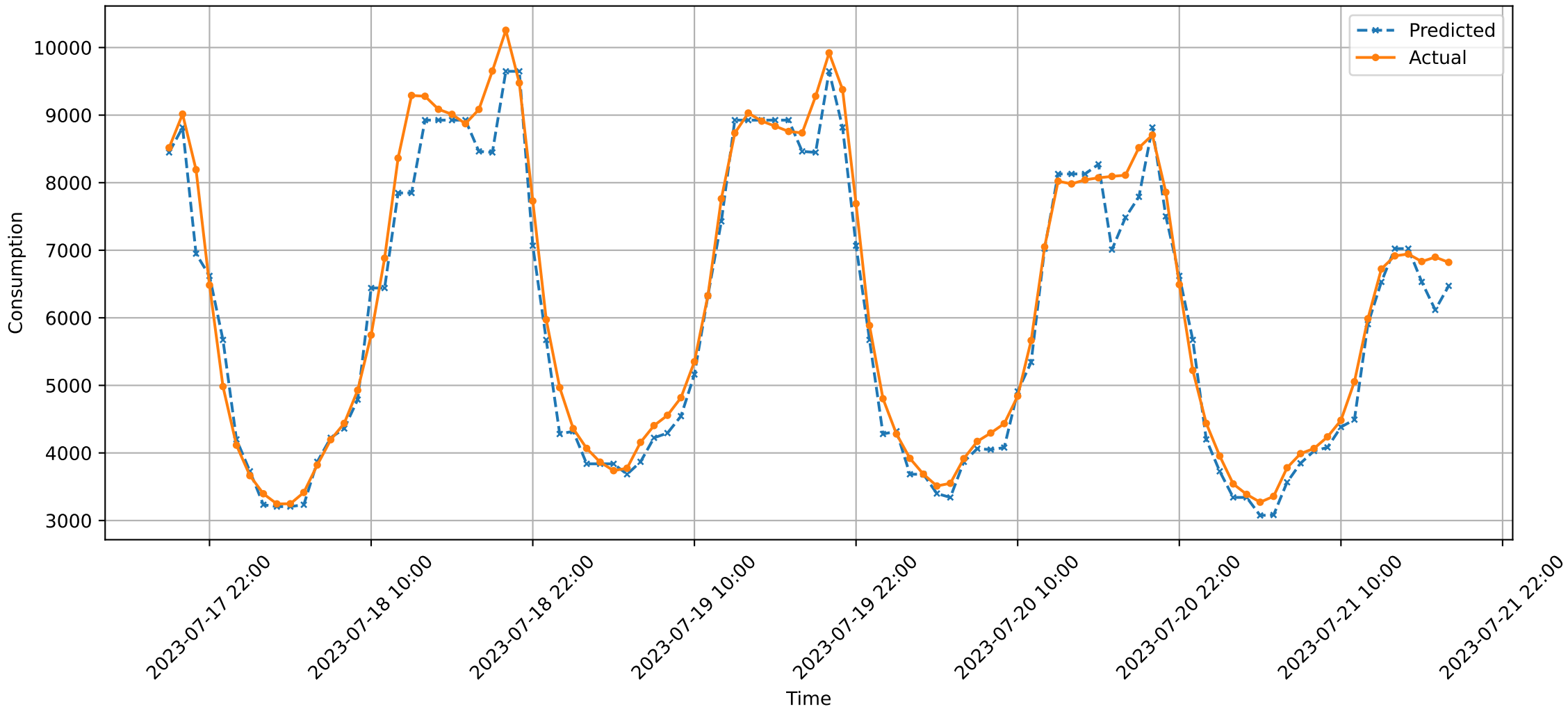
Actual vs Predicted Consumption
Postal Code: 25001 (Decision Tree)



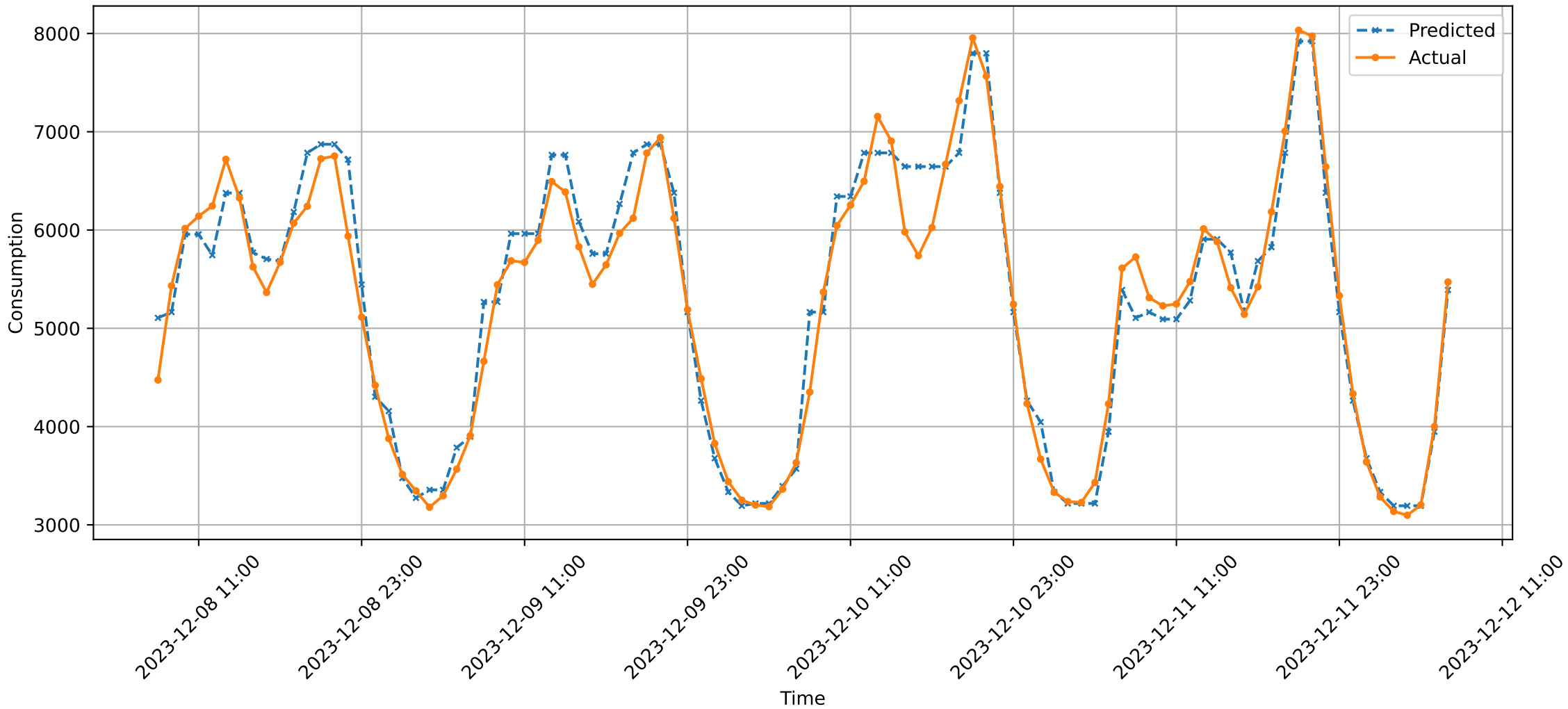
Actual vs Predicted Consumption
Postal Code: 25001 (Decision Tree)



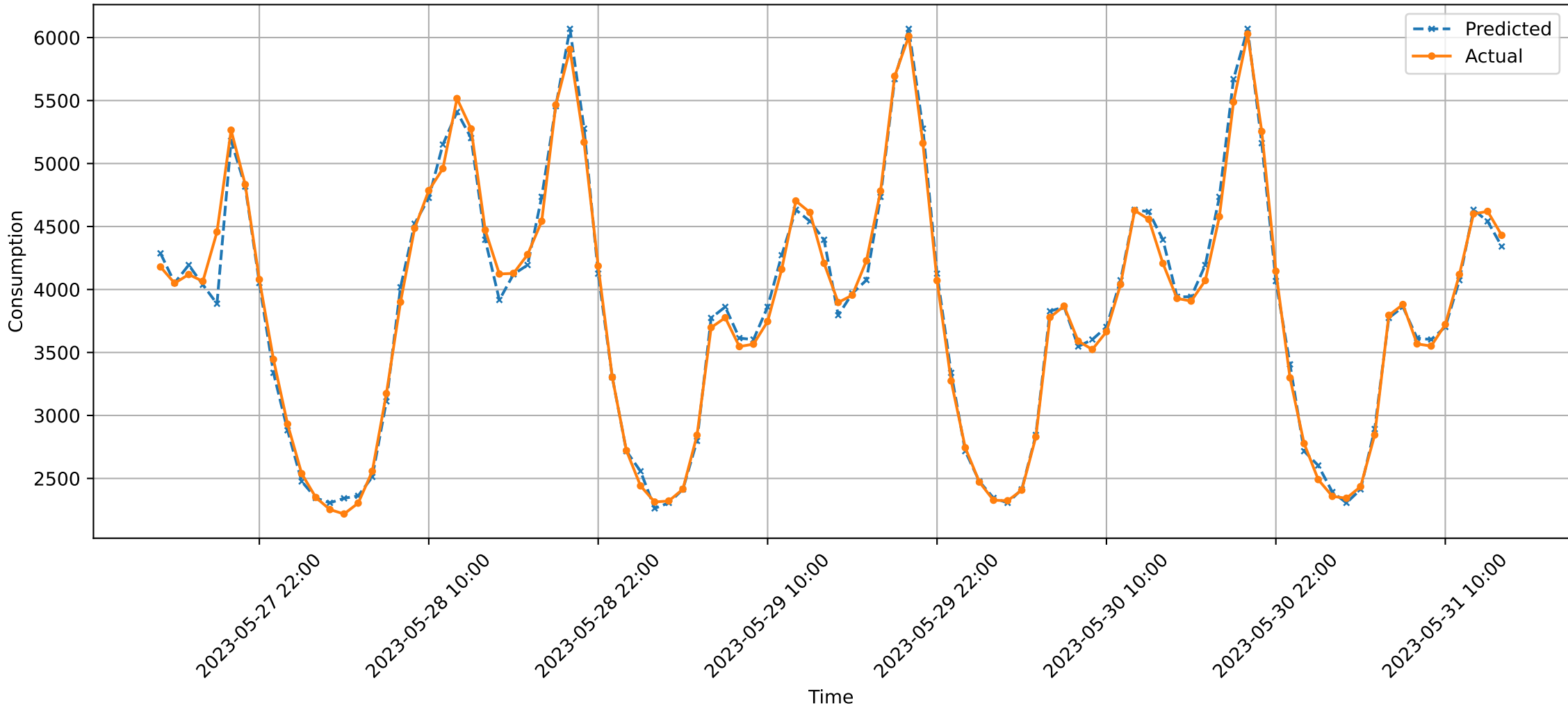
Actual vs Predicted Consumption
Postal Code: 25001 (Decision Tree)



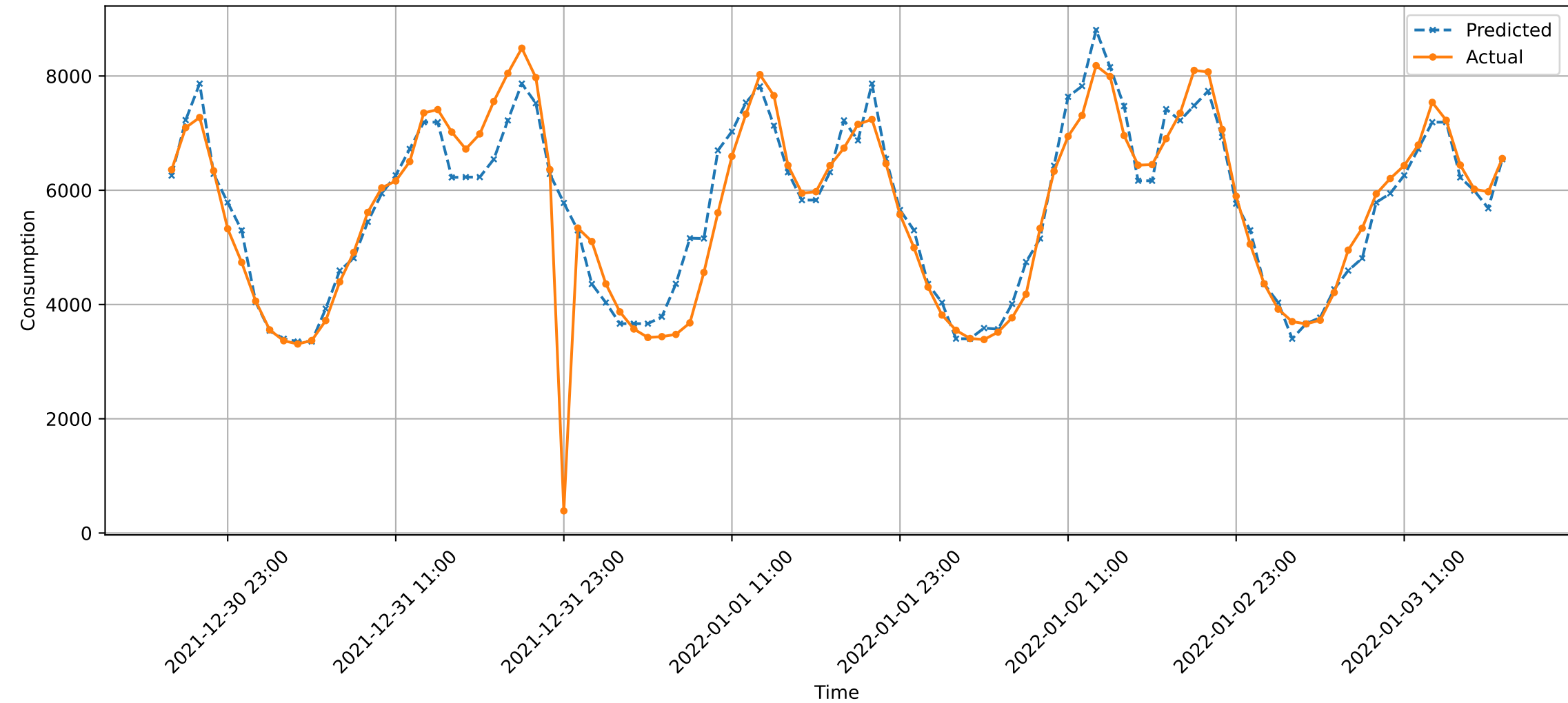
Actual vs Predicted Consumption
Postal Code: 25001 (Decision Tree)



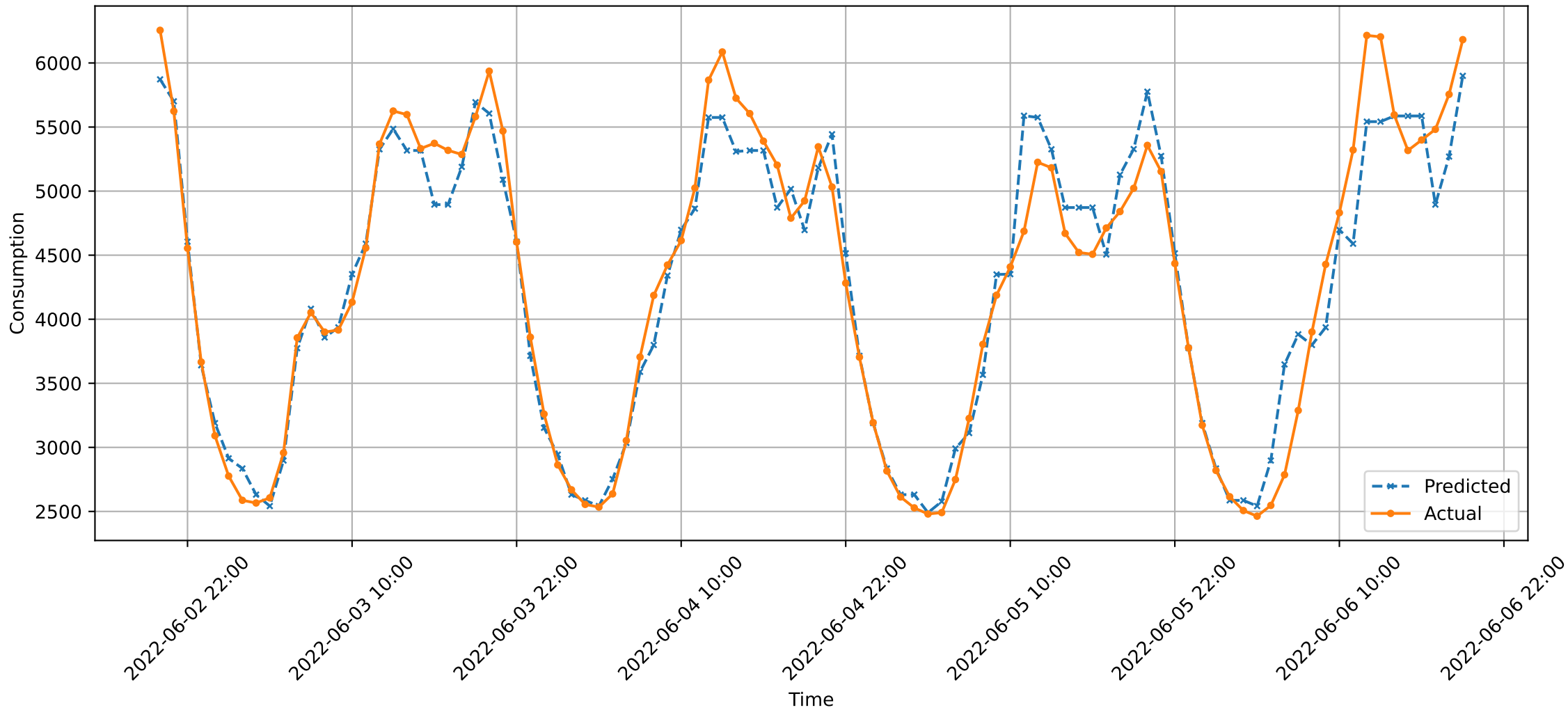
Actual vs Predicted Consumption
Postal Code: 25001 (Decision Tree)



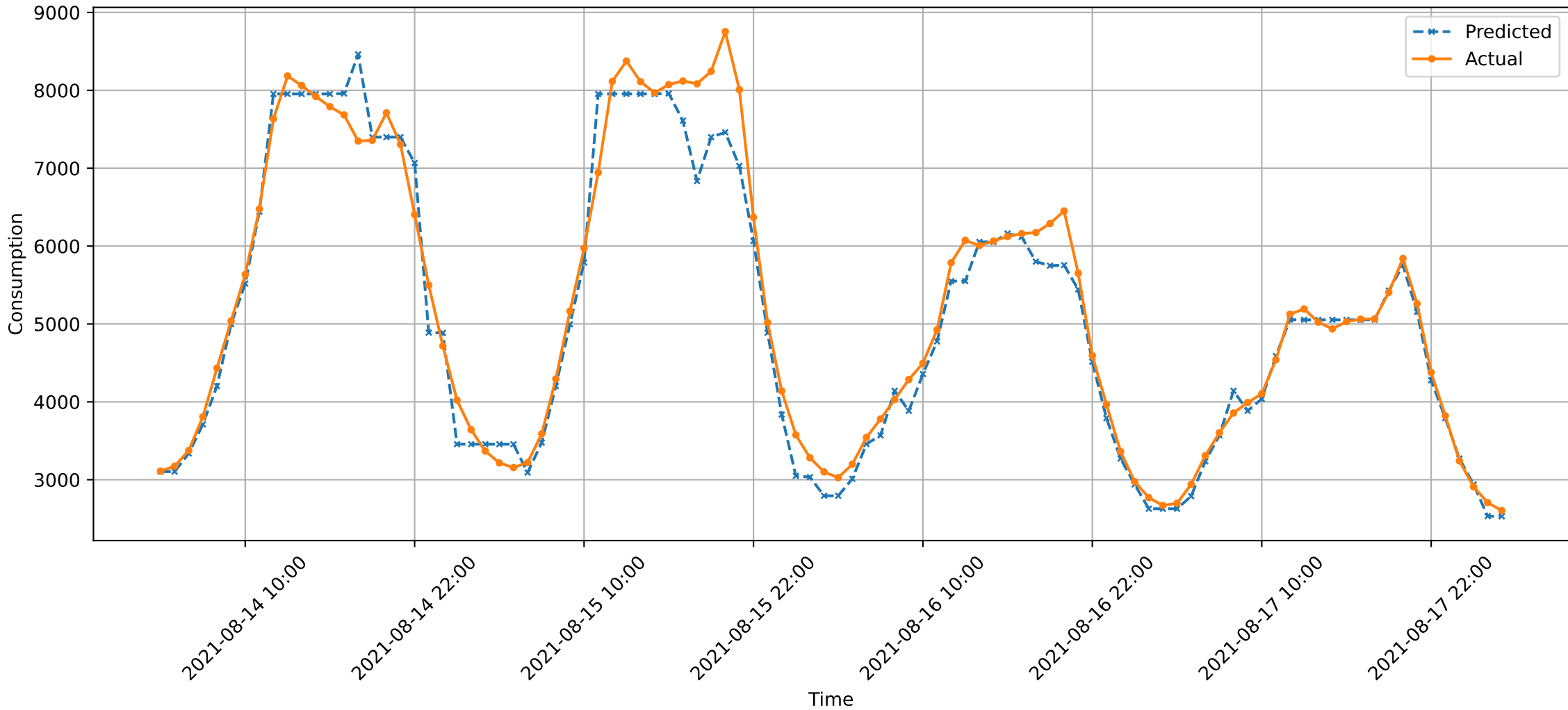
Actual vs Predicted Consumption
Postal Code: 25001 (Decision Tree)



Actual vs Predicted Consumption
Postal Code: 25001 (Decision Tree)



Actual vs Predicted Consumption
Postal Code: 25001 (Decision Tree)



Actual vs Predicted Consumption
Postal Code: 25001 (Decision Tree)

