


SASKATCHEWAN

FIRE BAN* MAP















14 Jul 2021

122 active RM fire bans*

43 active UM fire bans*

* This map contains advisories and partial fire bans.
Please confirm type with your local Fire Chief.

-  Provincial Park Fire Ban
-  Provincial Forest Fire Ban
-  UM Fire ban (if in effect)
-  RM Fire ban (if in effect)

-  NAD Line
-  UM (Urban Municipality)
-  RM (Rural Municipality)
-  First Nation Reserve
-  Provincial Park
-  National Park
-  Provincial Boundary
-  Waterbodies

0 50 100 200
Kilometers

Updated once per day
(Monday to Friday only)

Saskatchewan Public Safety Agency
GIS Services

Saskatchewan
PUBLIC SAFETY AGENCY

Information as depicted is subject to change,
therefore the Government of Saskatchewan assumes
no responsibility for discrepancies at time of use.

