
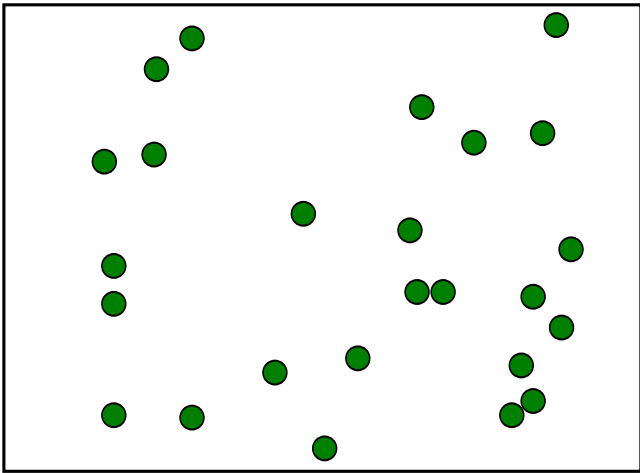



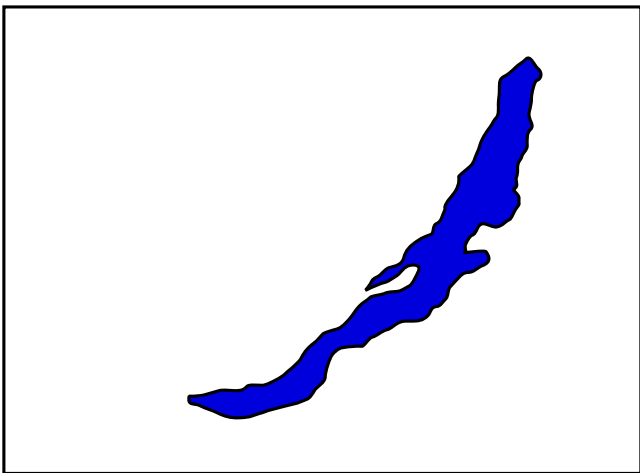


Primitiva	Entidad espacial	Representación	Atributos																								
Puntos			<table><tr><th>ID</th><th>Altura</th><th>Diámetro Normal</th></tr><tr><td>1</td><td>17.5</td><td>35</td></tr><tr><td>2</td><td>22</td><td>45.6</td></tr><tr><td>3</td><td>15</td><td>27.2</td></tr><tr><td>4</td><td>19.7</td><td>36.1</td></tr><tr><td>.</td><td></td><td></td></tr><tr><td>.</td><td></td><td></td></tr><tr><td>.</td><td></td><td></td></tr></table>	ID	Altura	Diámetro Normal	1	17.5	35	2	22	45.6	3	15	27.2	4	19.7	36.1	.			.			.		
	ID	Altura	Diámetro Normal																								
	1	17.5	35																								
2	22	45.6																									
3	15	27.2																									
4	19.7	36.1																									
.																											
.																											
.																											
Líneas			<table><tr><th>Ancho máx(m)</th><th>Calado máx(m)</th><th>Longitud(km)</th></tr><tr><td>15</td><td>4.3</td><td>35</td></tr><tr><td>6.3</td><td>,</td><td>3.9</td></tr><tr><td></td><td></td><td>5.2</td></tr></table>	Ancho máx(m)	Calado máx(m)	Longitud(km)	15	4.3	35	6.3	,	3.9			5.2												
	Ancho máx(m)	Calado máx(m)	Longitud(km)																								
15	4.3	35																									
6.3	,	3.9																									
		5.2																									
Polígonos			<table><tr><th>Superficie(km)²</th><th>Profundidad máx(m)</th></tr><tr><td>31494</td><td>1637</td></tr></table>	Superficie(km) ²	Profundidad máx(m)	31494	1637																				
Superficie(km) ²	Profundidad máx(m)																										
31494	1637																										