




# Ferdinan Dagolemba Tobondo

E-mail  : [ferdinandtobondo@gmail.com](mailto:ferdinandtobondo@gmail.com)  
LinkedIn  : Ferdinan Dagolemba Tobondo  
Whatsapp  : 0821-9414-5809

Have experienced in Administration, GIS and survey mapping on my previous job at PT. BUKAKA TEKNIK UTAMA (PLTA Poso Energy site Project) and Forestry Departement of Central Sulawesi. I can work as a Team and individually and make sure to make significant contribute to the company.

## PROFILE




Name :  
Ferdinan Dagolemba Tobondo, S.Si

Place, Date of Birth :  
Poso, July 23<sup>th</sup>, 1993

Address :  
KP. Tanah Merah Jl, Plumpang B,  
Rawa Badak Selatan, Koja, Jakarta  
Utara.

GPA  
3.51

## HOBBIES

 Exercise  
 Reading  
 Music

## EDUCATION

2013-2017 : Universitas Negeri Makassar – Faculty of Mathematics and Natural Science – Geography Major (Final Project “Pemetaan Wilayah Rawan Banjir di DAS Meko SubDAS Poso, Desa Meko, Kecamatan Pamona Barat, Kabupaten Poso, Provinsi Sulawesi Tengah”)

## QUALIFICATION

July 2019 - November 2023 : Admin Staff & Drone Mapping Survey on PT.BUKAKA TEKNIK UTAMA (PLTA Poso Energy site Project in Sulewana, Poso Regency, Province of Central Sulawesi).

- Creating survey inventory recapitulation (Total Station and Waterpass)
- Prepared budget and repoting LPJ (Laporan Penanggung Jawab) for external site project.
- Make a flight plan mission for UAV / drone mapping.
- Make the GCP coordinates with GNSS (Emlid RS 2+ and Trimble R8S)
- Post Processing data from Drone mapping with Agisoft Metashape.

June 2018 - March 2019 : GIS Staff on Forestry Departement in Central Sulawesi.

- Provide a thematic Map to verify location for Forest Farmer Group (Kelompok Tani Hutan / KTH)
- Create a Funding proposal for Forest Farmer Group (Kelompok Tani Hutan / KTH)

## TRAININGS / SEMINARS

- Pelatihan Keterampilan Kerja Teknisi Jaringan Madya (Held by Pusat Pelatihan Kerja Daerah Jakarta Pusat – 19 Februari s/d 28 April 2025)
- Pemodelan 3D Gedung bertingkat menggunakan Software Google Sketchup (Held by Langen Teknik Satria – 29,30 April dan 01 Mei 2024)
- Pelatihan AutoCAD 2D : Membuat Gambar Kerja Bangunan Lengkap Struktur, Arsitektur dan MEP (Held by Langen Teknik Satria – 26 s/d 29 Maret 2024)
- Pengolahan Data LiDAR menjadi data topografi dan model tiga dimensi (Held by Aksara Consultant – 03 dan 04 Februari 2024)

## SKILL

- Network Administrative (LAN and Device configuration)
- Ms. Office (Word, Excel, PowerPoint)
- Drone Mapping & Post Processing (DJI, Agisoft, Pix4d Mapper)
- Utility Software for Mapping (Global Mapper, ArcGIS, CAD)
- GNSS Mapping (Emlid, Trimble)