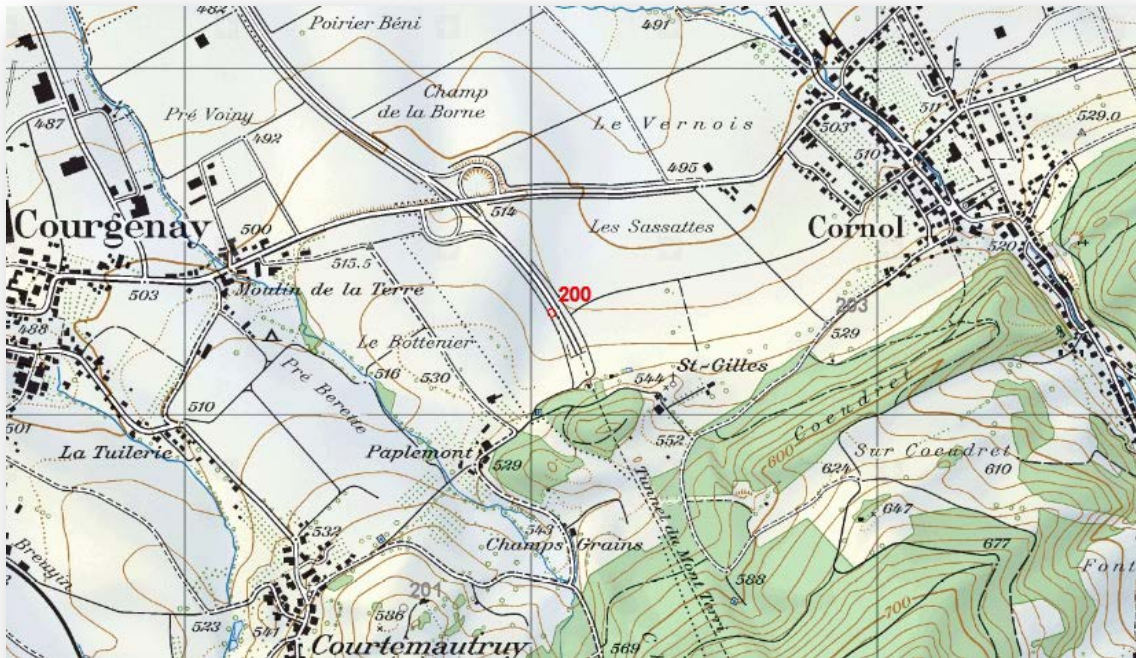




Mont Terri: Outer Geodetic Network (Portal)		200
Measurement Date:	2013	
Description:	Pillar from the construction of the Transjura Highway with centring device "Kern".	
Reference System: CH1903+ ; Reference Frame: LV95, Height: local LN02		
	E (East)	N (North)                      Height (LN02)
	E = 2578058.92 m	N = 1250296.07 m              H = 516.10 m
Accuracy	Please check the official coordinate list for high accuracy applications.	
<div></div> <div></div> <div></div>		
Notes:		