


Clyde River Application

Home → Sensors → Data ▼

Dashboard

 Favourite No Favourite Location Currently Set

Dashboard

★ Favourite Buoy 01 - Wray Street



Salinity →



Temperature →



Rainfall →

Clyde River Application

Home

Sensors

Data

All Salinity Levels

All Temperature Levels

All Rainfall Levels

Dashboard

★ Favourite

Buoy 01 - Wray Street

Salinity

Temperature

Rainfall

Clyde River Application

Home → Sensors → Data ▼

★ Favourite

Buoy 01 - Wray Street

Buoy 03 - Moonlight

Buoy 04 - Budd Island North

Buoy 01 - Wray Street

Buoy 01 - Wray Street

Recent Salinity Levels

Salinity

Time

Thresholds:

* Upper:

* Lower:

Clyde River Application

Home

Sensors

Data

Buoy 01 - Wray Street

Buoy 03 - Moonlight

Buoy 04 - Budd Island North

Buoy 01 - Wray Street

Buoy 01 - Wray Street

Recent Temperature Levels

Temperature

Time




Buoy 01 - Wray Street

- Buoy 01 - Wray Street
- Buoy 03 - Moonlight
- Buoy 04 - Budd Island North

Recent Temperature Levels

Temperature

Time



Clyde River Application

Home → Sensors → Data ▼

★ Favourite

Buoy 01 - Wray Street

Buoy 03 - Moonlight

Buoy 04 - Budd Island North

Buoy 01 - Wray Street

Buoy 01 - Wray Street

Recent Rainfall Levels

Rainfall

Time

1 / 1 / 21

Calendar icon

To

1 / 6 / 21

Calendar icon

Thresholds:
* Upper:
* Lower:

Clyde River Application

Home → Sensors → Data ▼

☆ Favourite

Buoy 01 - Wray Street

Buoy 03 - Moonlight

Buoy 04 - Budd Island North

Recent Salinity Levels

Salinity

Time

Status: Open

Thresholds:

* Upper:

* Lower:

Clyde River Application

Home

Sensors

Data

Buoy 01 - Wray Street

Buoy 03 - Moonlight

Buoy 04 - Budd Island North


Buoy 03 - Moonlight

Recent Temperature Levels

Status: Open

Temperature

Time



Clyde River Application

Home → Sensors → Data ▼

☆ Favourite

Buoy 01 - Wray Street

Buoy 03 - Moonlight

Buoy 04 - Budd Island North

Recent Rainfall Levels

Rainfall

Time

Status: Open

Thresholds:

* Upper:

* Lower:

1 / 1 / 21

Calendar icon

To

1 / 6 / 21

Calendar icon

Clyde River Application

[Home](#) → [Sensors](#) → [Data](#) ▼

Sensors

Buoy 01 - Wray Street

Buoy 03 - Moonlight

Buoy 04 - Budd Island North

Buoy 05 - Snapper Point NW

Fixed Depth - Rocky Point

Buoy 08 - Angry Man Pt.

Buoy 09 - Chinaman's Point

Buoy 10 - Waterfall Creek


Buoy 11 - Opp. Buckenbowra

Buoy 12 - Big island West


Buoy 13 - Double Bay

Clyde River Application


Home → Sensors → Data ▼

 Favourite


Buoy 01 - Wray Street



Salinity →




Temperature →




Rainfall →

Clyde River Application


Home → Sensors → Data ▼

 Favourite


Buoy 03 - Moonlight



Salinity →



Temperature →




Rainfall →

Clyde River Application


Home → Sensors → Data ▼

☆ Favourite →


Buoy 01 - Wray Street



Salinity →




Temperature →




Rainfall →

Clyde River Application


Home → Sensors → Data ▼

 Favourite →


Buoy 03 - Moonlight



Salinity →



Temperature →



Rainfall →

Clyde River Application

Home

Sensors

Data

Favourite

Buoy 03 - Moonlight

Salinity

Alert

Are you sure you want to replace your current favourite location?

Yes


No

Rainfall


Clyde River Application

Home → Sensors → Data ▼


Salinity Levels




Buoy 01 - Wray Street →




Buoy 03 - Moonlight →




Buoy 04 - Budd Island North



Buoy 05 - Snapper Point NW



Fixed Depth - Rocky Point




Buoy 08 - Angry Man Point


Clyde River Application

Home → Sensors → Data ▼


Temperature Levels




Buoy 01 - Wray Street →




Buoy 03 - Moonlight →




Buoy 04 - Budd Island North



Buoy 05 - Snapper Point NW



Fixed Depth - Rocky Point



Buoy 08 - Angry Man Point


Clyde River Application

Home


Sensors

Data


Rainfall Levels




Buoy 01 - Wray Street




Buoy 03 - Moonlight




Buoy 04 - Budd Island North



Buoy 05 - Snapper Point NW



Fixed Depth - Rocky Point



Buoy 08 - Angry Man Point