






stevenoh0908
WELLINSAUL SQUARE(JSLL)
AD Chart

Airport Communications

UNICOM: 415.2
ATIS: 510.6
TWR: 411.2 487.8
GND: 422.8 499.2
APP: 422.1 ;EAST: 425.8 ;WEST: 514.3
DEP: 423.7 ;EAST: 424.3 ;WEST: 508.5
DEL: 402.4
AS ASSIGNED: 404.1
EMERG: 400.1, 450.2
IC: 451.3 ;EAST
TRSA: 451.3 ;EAST 453.9 ;WEST 522.8

Altitude: 3 Stud

Chart Guide

 Taxiway
 Runway
 Gate
 Stand
 Hold Position

Copyright. stevenoh0908. 2020.

RWY 22

