

Figure 1: Estuary 1

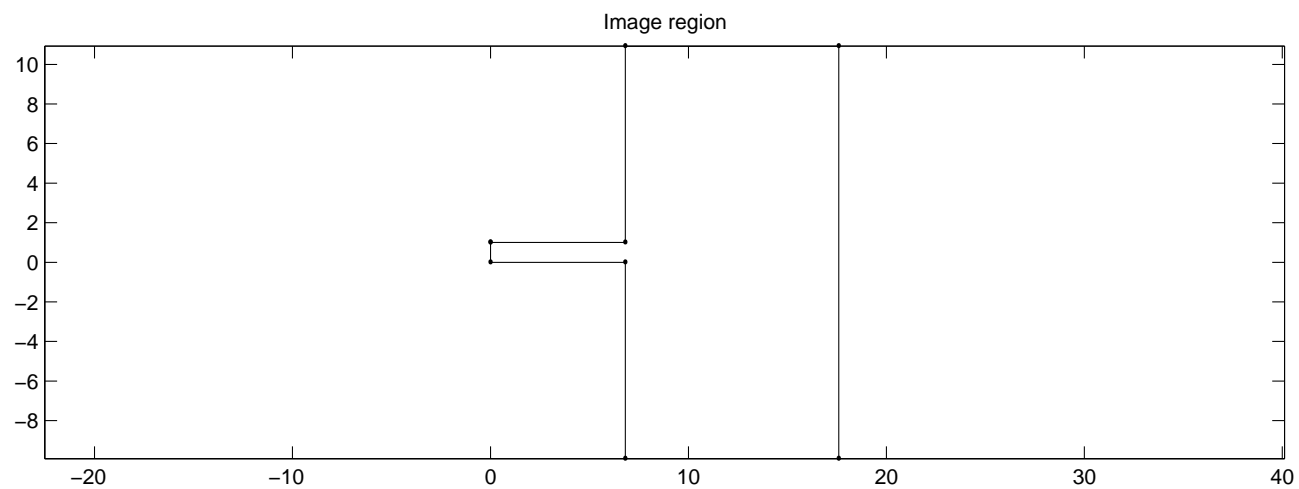
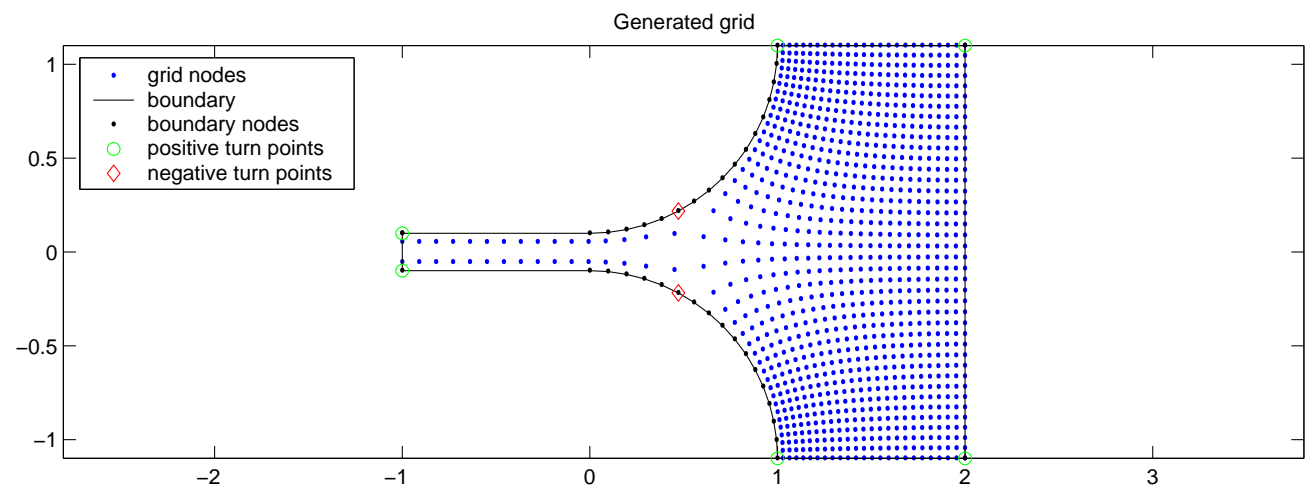


Figure 2: Estuary 2

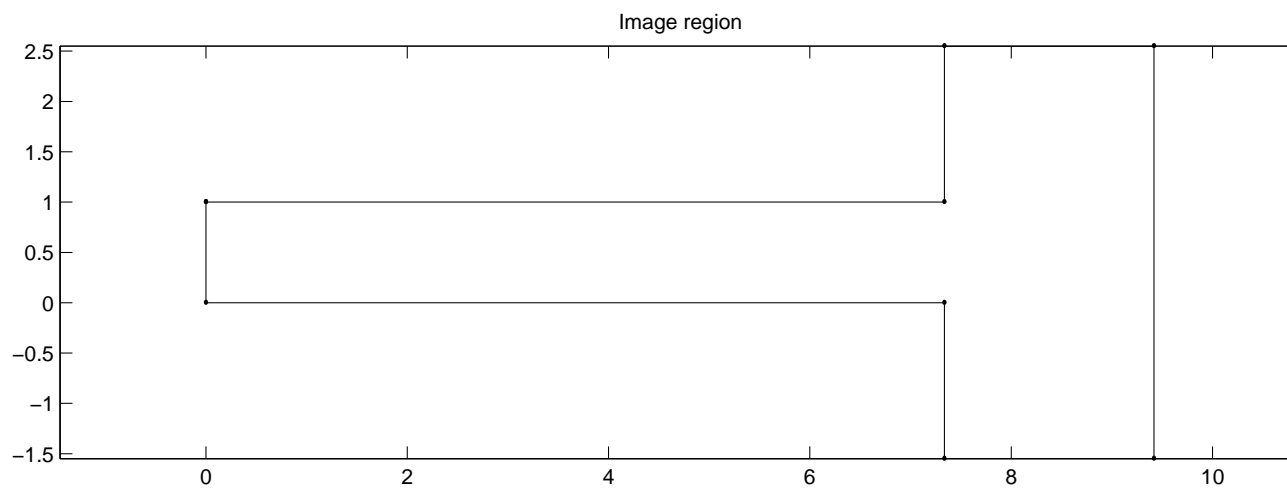
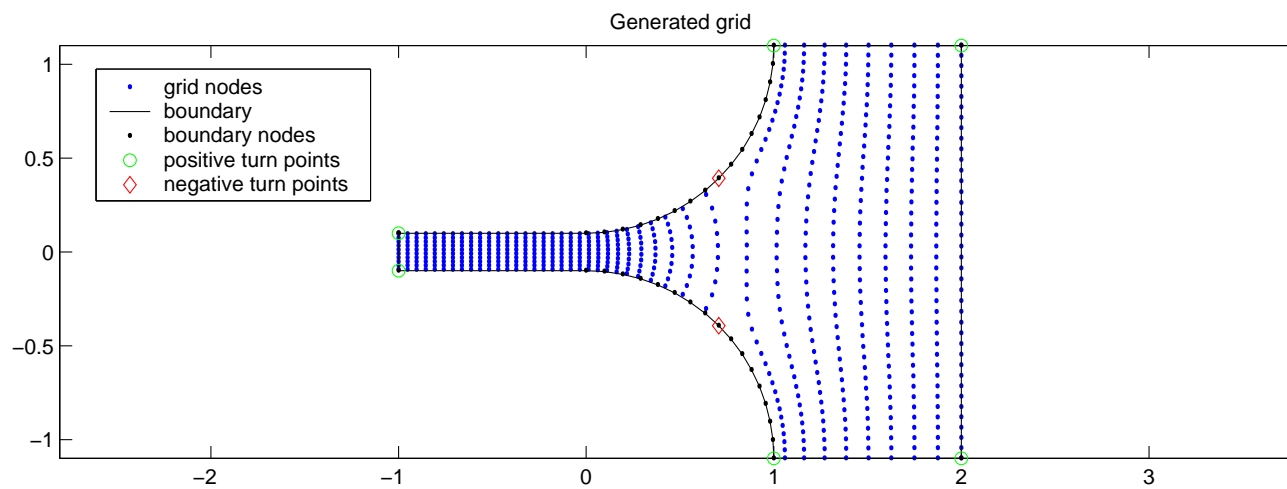


Figure 3: Estuary 2, different grid

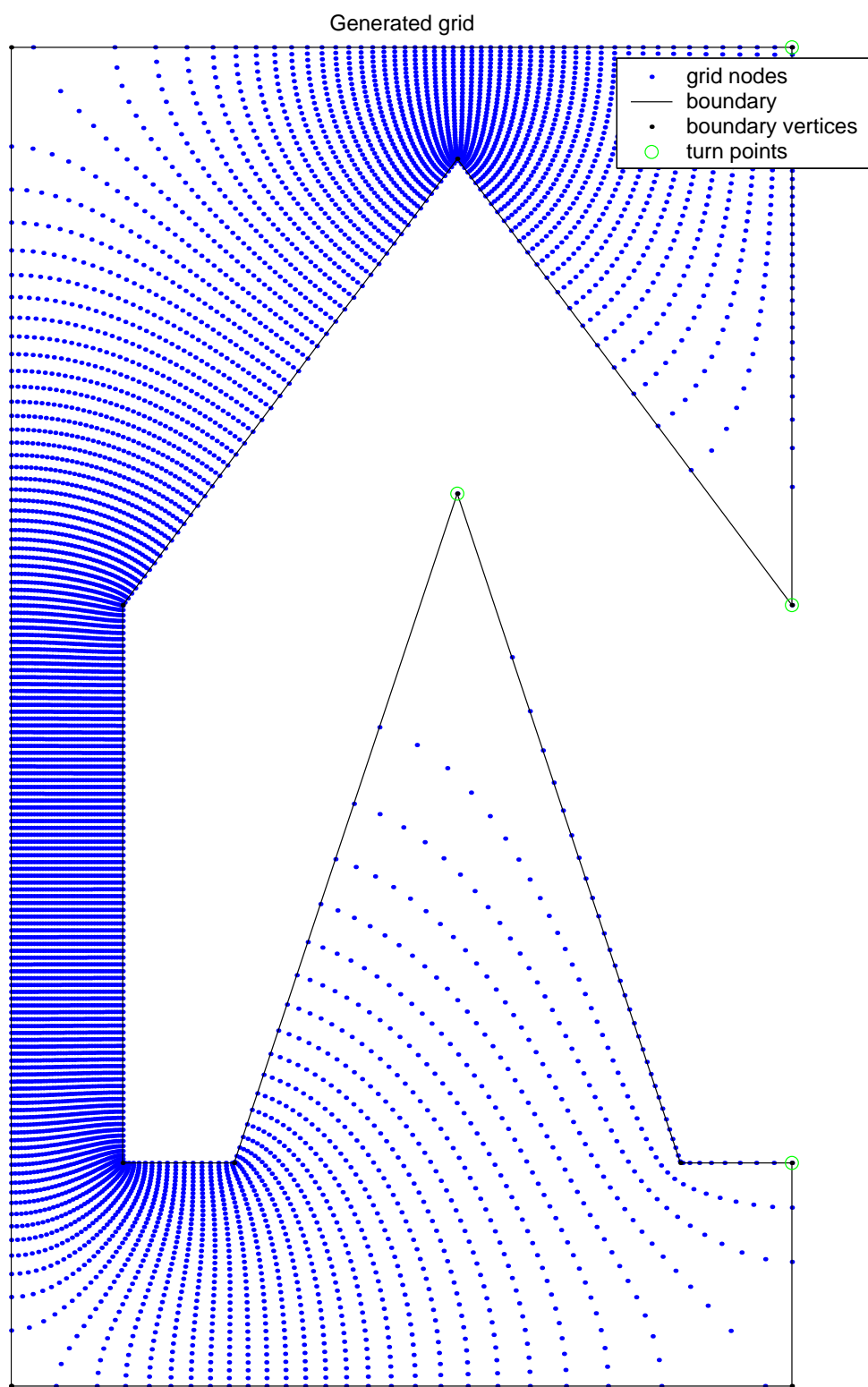


Figure 4: A shape from the CRDT article

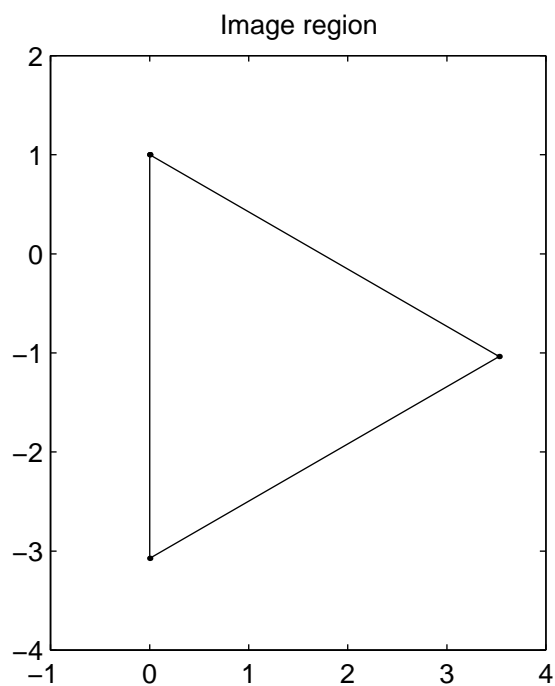
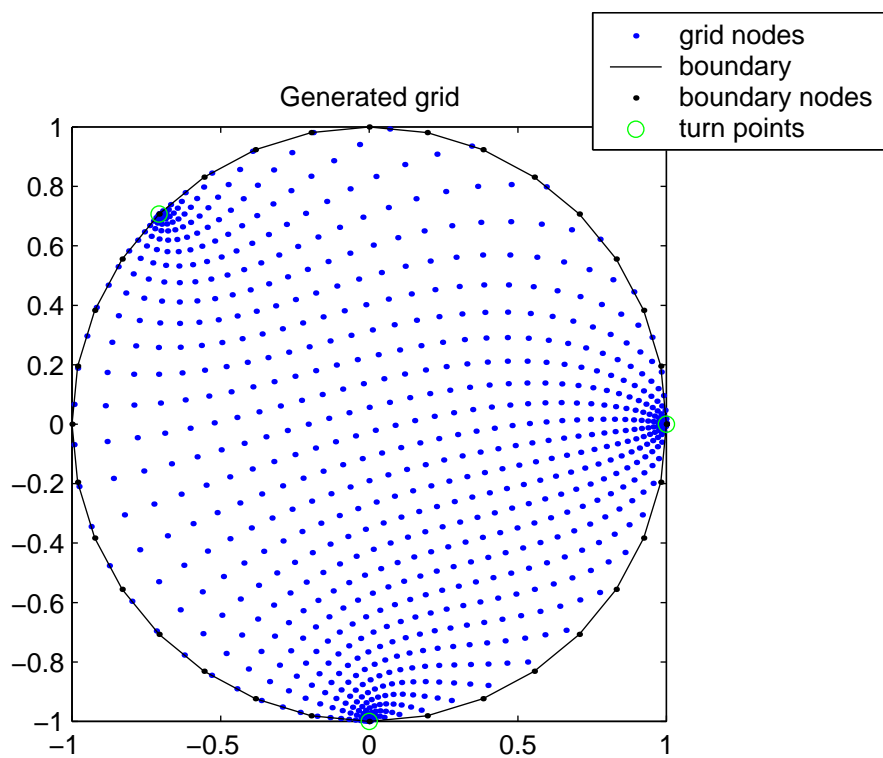


Figure 5: Circle to triangle – no sense at all

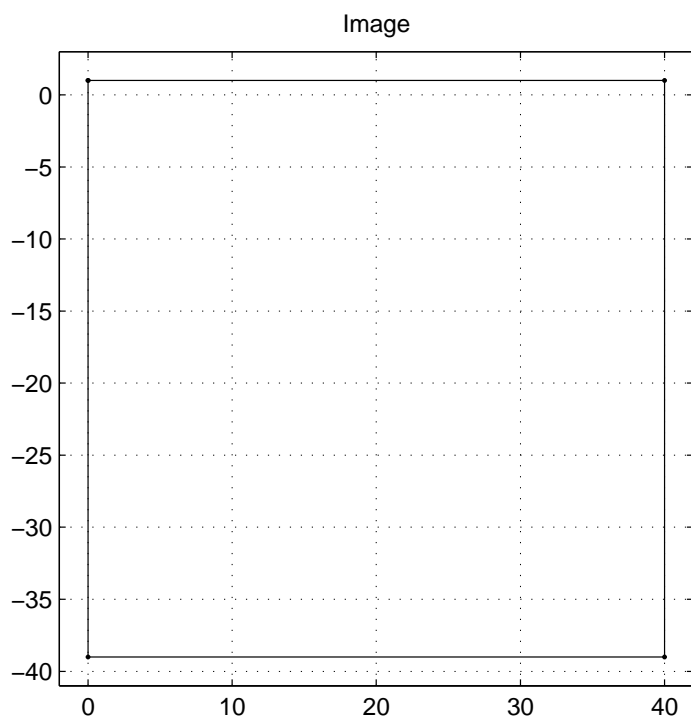
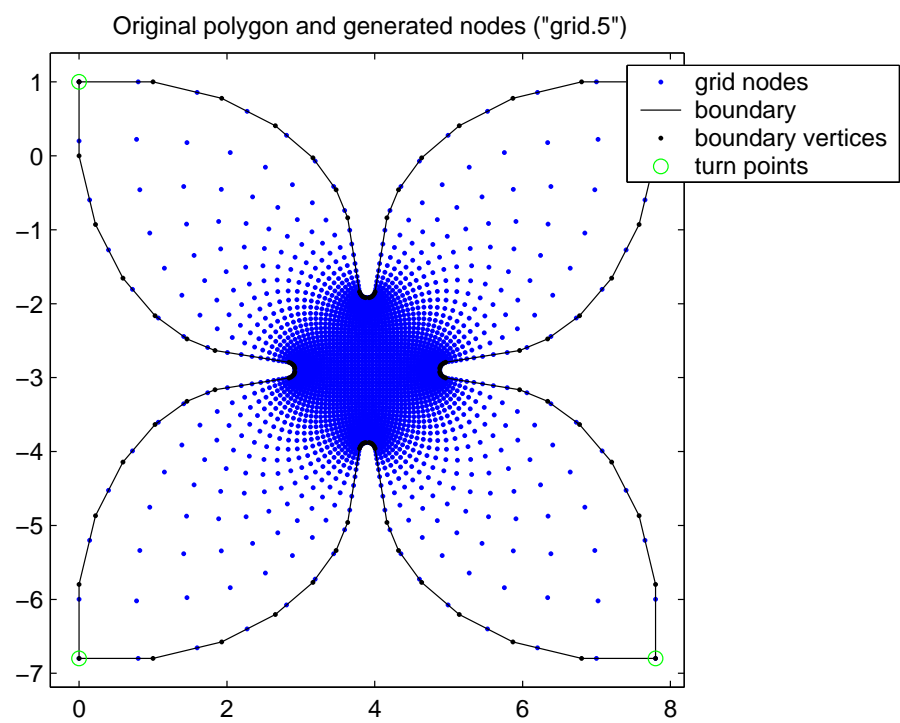


Figure 6: Just nice