

Critical Issues & Trends	
Fatalities	34
Registrations	Total Registrations: 683,684; Daily Registrations: 219,544
PDA's	Not scheduled
DSA	DSA has deployed 448 staff. Conducted 1,126 home visits, 2,809 survivor interactions, and 1,263 registrations.
Fuel	7+ days of fuel in the ports. 16% of stations Statewide have no fuel.
Shelters	45 total shelters with a total population of 3,225. Includes 12 Special Needs Shelters with a population of 617.
Hospitals	Nine (9 ) hospitals closed, four (4) evacuating. Two (2) operating on generator power
Schools	50 counties have open public school systems, remaining 17 counties are closed.
Power:	407,244 accounts without power 3.88% without power, 96.12% with power.
Ports:	<b>Open:</b> Port Pensacola, Panama City, Everglades, Jacksonville, Miami, Palm Beach, Canaveral, Fernandina, Manatee, Saint Petersburg, Tampa Bay; Fort Pierce <b>Open w/Restrictions:</b> Key West <b>Zulu:</b> None
Airports	Three (7) Airports closed. Five (3) open for emergency operations only.

Feeding		
	Salvation Army	Feeding Florida
Prepared Meals	107,363	741,113
Drinks	87,060	443,612
Snacks	48,355	0
MREs	129,048	0

Commodities				
Product Class	Ordered Qty	Shipped Qty	Geo Arrived Qty	Received Qty
Blanket	10,000	11,750	11,750	0
CUSI	90	152	0	48
Cot	5,624	6,068	3,575	0
Fuel	559,750	42,491	0	42,491
Generator	135	73	0	73
Hygiene	25,000	25,000	0	0
Meal	7,737,154	10,309,418	305,325	8,424,088
Sheeting	38,785	36,008	4,177	10,056
Tarp	35,846	38,275	5,194	26,021
Water	6,178,217	6,532,970	236,655	5,446,546

4337-DR-FL Mission Assignments		
Active MAs	220	Federal Share
FOS	187	\$202,108,946
DFA	33	\$294,799,00
State Cost Share		\$28,200,000
Total Obligated		\$496,907,946
Total Allocated		\$681,617,297

Activated Emergency Support Functions	
State	Federal
1, 2, 3, 4, 5, 6, 8, 9, 10, 11, 12, 13, 14, 15, 16, 17, 18	1, 2, 3, 4, 6, 8, 9, 10, 11, 12, 13, DCO

Evacuations (By County)	
Mandatory	None
Voluntary	None

Note: Updates in blue



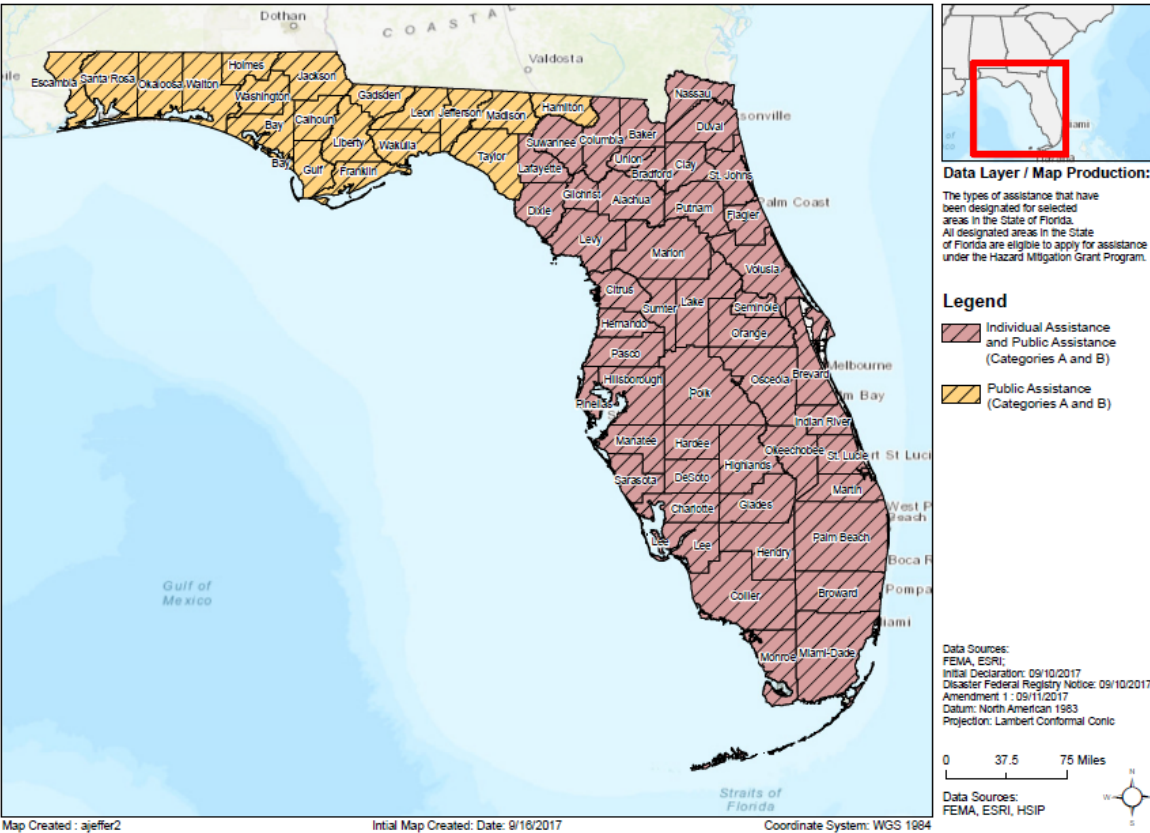
Common Operating Picture  
**FEMA-4337-DR-FL/ FEMA-3388-EM-SEM/ FEMA-3385-EM-FL**  
09/18/2017, 1000 EDT (Day 15)



FEMA

FEMA-4337-DR-FL		
Date Issued	Declaration	Counties
09/05/2017	FEMA-3385-EM-FL	Debris Removal and Emergency Protective Measures (Categories A and B) including direct federal assistance under the Public Assistance program for all 67 counties in the State of Florida.
09/10/2017	FEMA-4337-DR-FL	PA (Categories A , B) for all 67 counties, Hazard Mitigation, and IA for nine (9) counties: Charlotte, Collier, Hillsborough, Lee, Manatee, Miami-Dade, Monroe, Pinellas and Sarasota
09/11/2017	Amendment No. 1	IA for five (5) counties: Clay, Duval, Flagler, Putnam, and St. Johns
09/11/2017	Amendment No. 2	IA for two (2) counties: Broward and Palm Beach
09/13/2017	Amendment No. 3	IA for one (1) county: Polk
09/13/2017	Amendment No. 4	IA for four (4) counties: Brevard, Orange, Pasco, St. Lucie
09/13/2017	Amendment No. 5	IA for sixteen (16) counties: Citrus, Desoto, Glades, Hardee, Hendry, Hernando, Highlands, Indian River, Lake, Marion, Martin, Okeechobee, Osceola, Seminole, Sumter, Volusia
09/14/2017	Amendment No. 6	IA for nine (9) counties: Alachua, Baker, Bradford, Columbia, Gilchrist, Levy, Nassau, Suwannee, Union
09/16/2017	Amendment No. 7	IA for two (2) counties: Dixie, Lafayette

FEMA-4337-DR, Florida Disaster Declaration as of 09/16/2017  
FEMA-4337-DR



FEMA-3388-EM-SEM		
Date Issued	Declaration	Counties
09/08/2017	FEMA-3388-EM-SEM	Debris Removal and Emergency Protective Measures (Categories A and B) including direct federal assistance under the Public Assistance program for the Seminole Tribe of Florida.

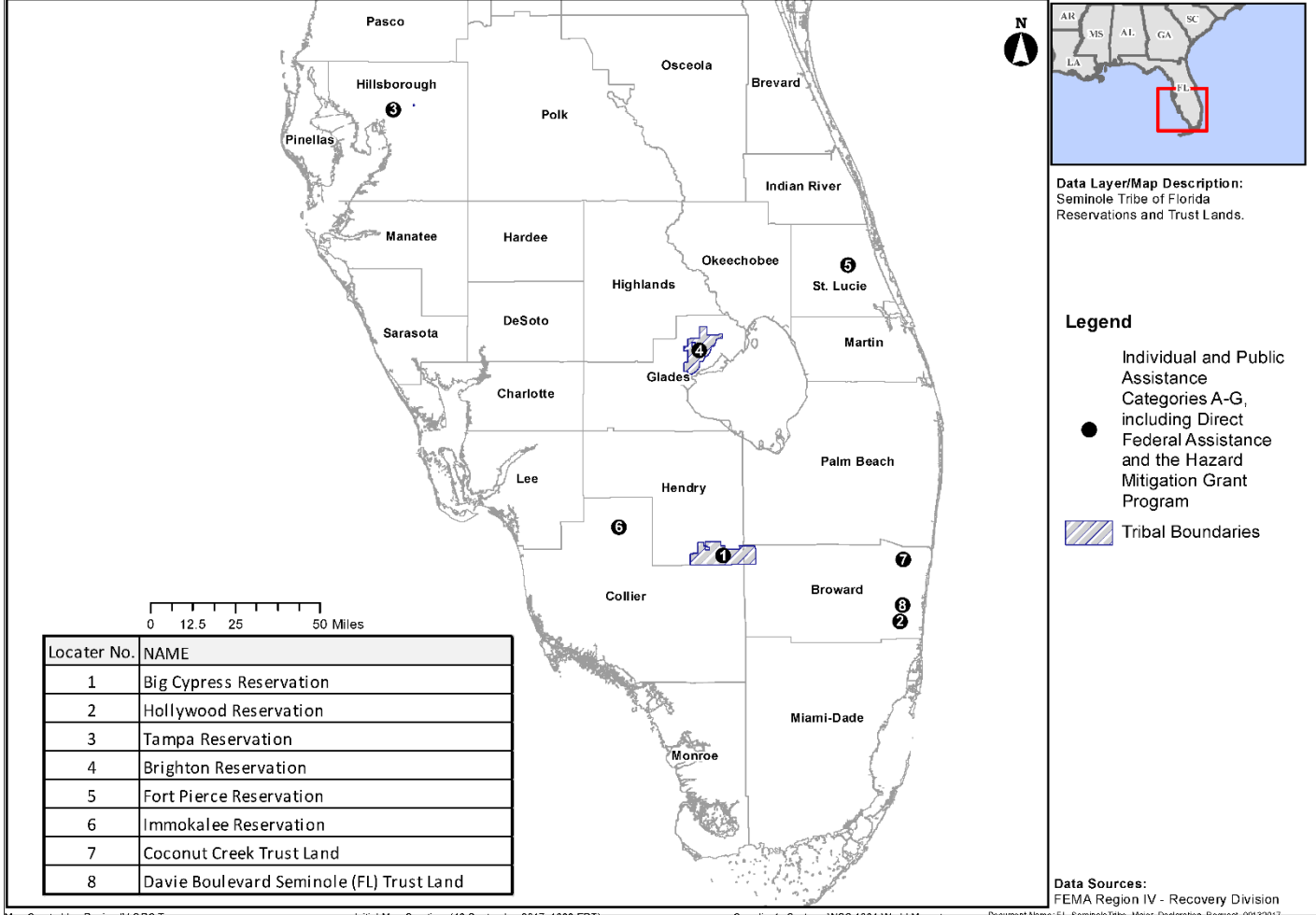
FEMA-3388-EM-SEM Mission Assignments		
Active MAs	7	Federal Share
FOS	3	\$15,000
DFA	4	\$2,200,000
Tribe Cost Share		\$925,000
Total Obligated		\$2,215,000
Total Allocated		\$4,066,000

3388-EM-SEM Staffing Summary	
Checking In	0
Deployed	5
On Rotation	0
On Medical	0
Checking Out	0
Checked Out	0
Demobilized	1

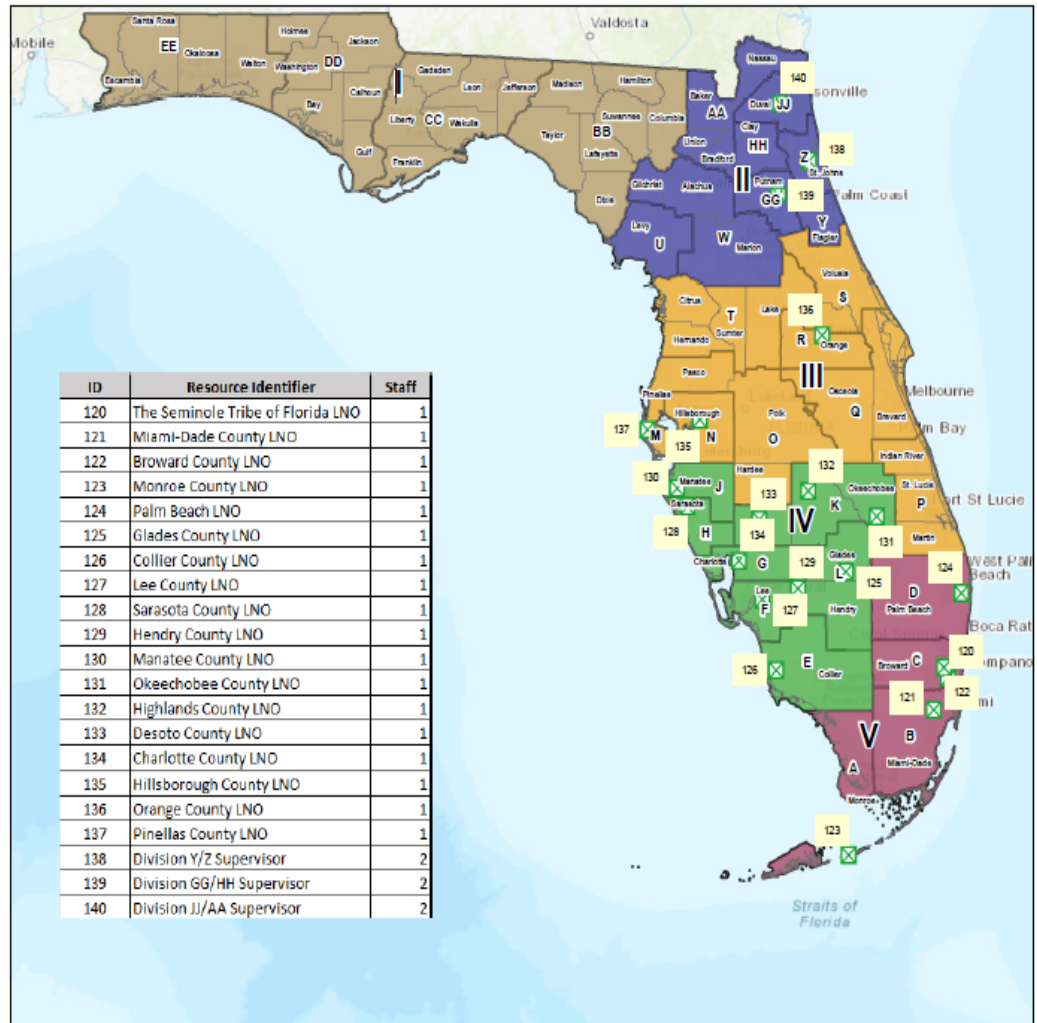
Request for Expedited Major Declaration Request – Seminole Tribe of Florida

September 12, 2017

FEMA-Hurricane Irma-DR

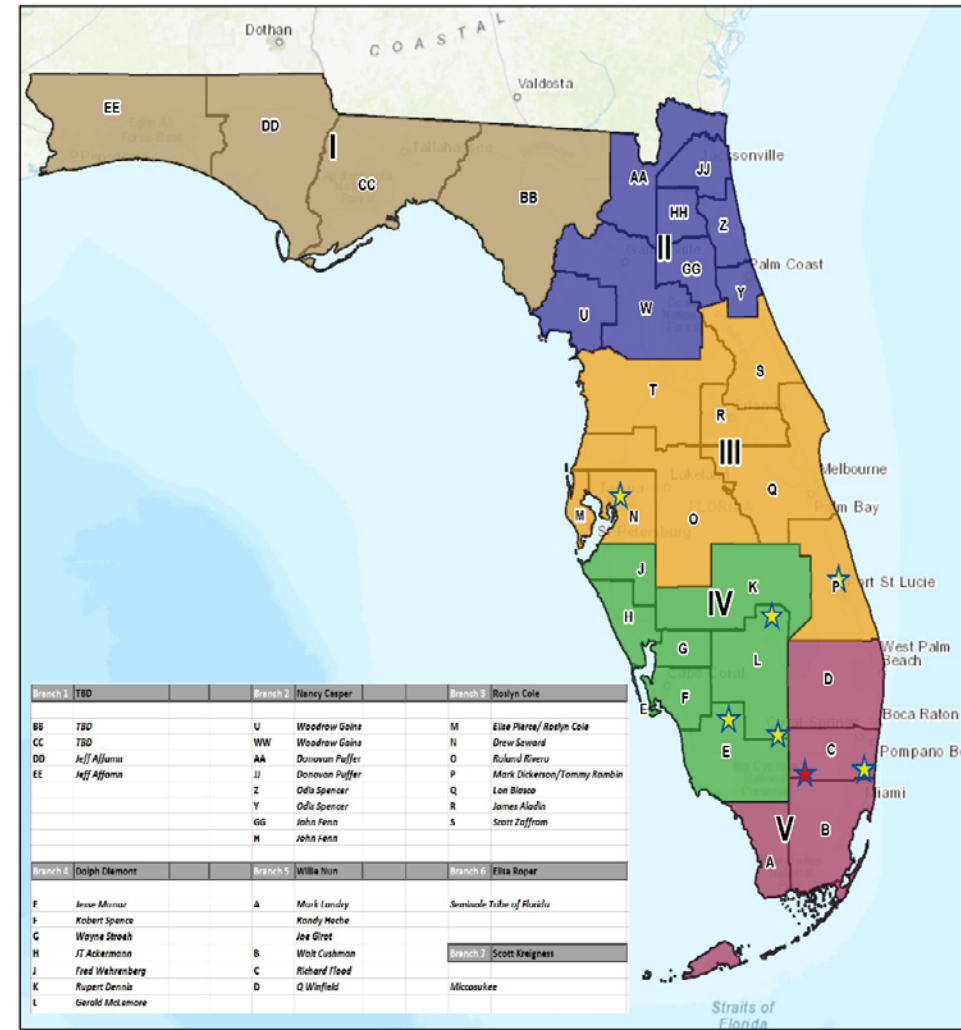


Force Laydown - Geographic Operations (17 September 2017, 1200 EDT)  
FEMA-4337-DR-FL



ID	Resource Identifier	Staff
120	The Seminole Tribe of Florida LNO	1
121	Miami-Dade County LNO	1
122	Broward County LNO	1
123	Monroe County LNO	1
124	Palm Beach LNO	1
125	Glades County LNO	1
126	Collier County LNO	1
127	Lee County LNO	1
128	Sarasota County LNO	1
129	Hendry County LNO	1
130	Manatee County LNO	1
131	Okeechobee County LNO	1
132	Highlands County LNO	1
133	Desoto County LNO	1
134	Charlotte County LNO	1
135	Hillsborough County LNO	1
136	Orange County LNO	1
137	Pinellas County LNO	1
138	Division Y/Z Supervisor	2
139	Division GG/HH Supervisor	2
140	Division JJ/AA Supervisor	2

Branch Structure for Hurricane Irma: (15 September 2017, 0500 EDT)  
FEMA-4337-DR-FL



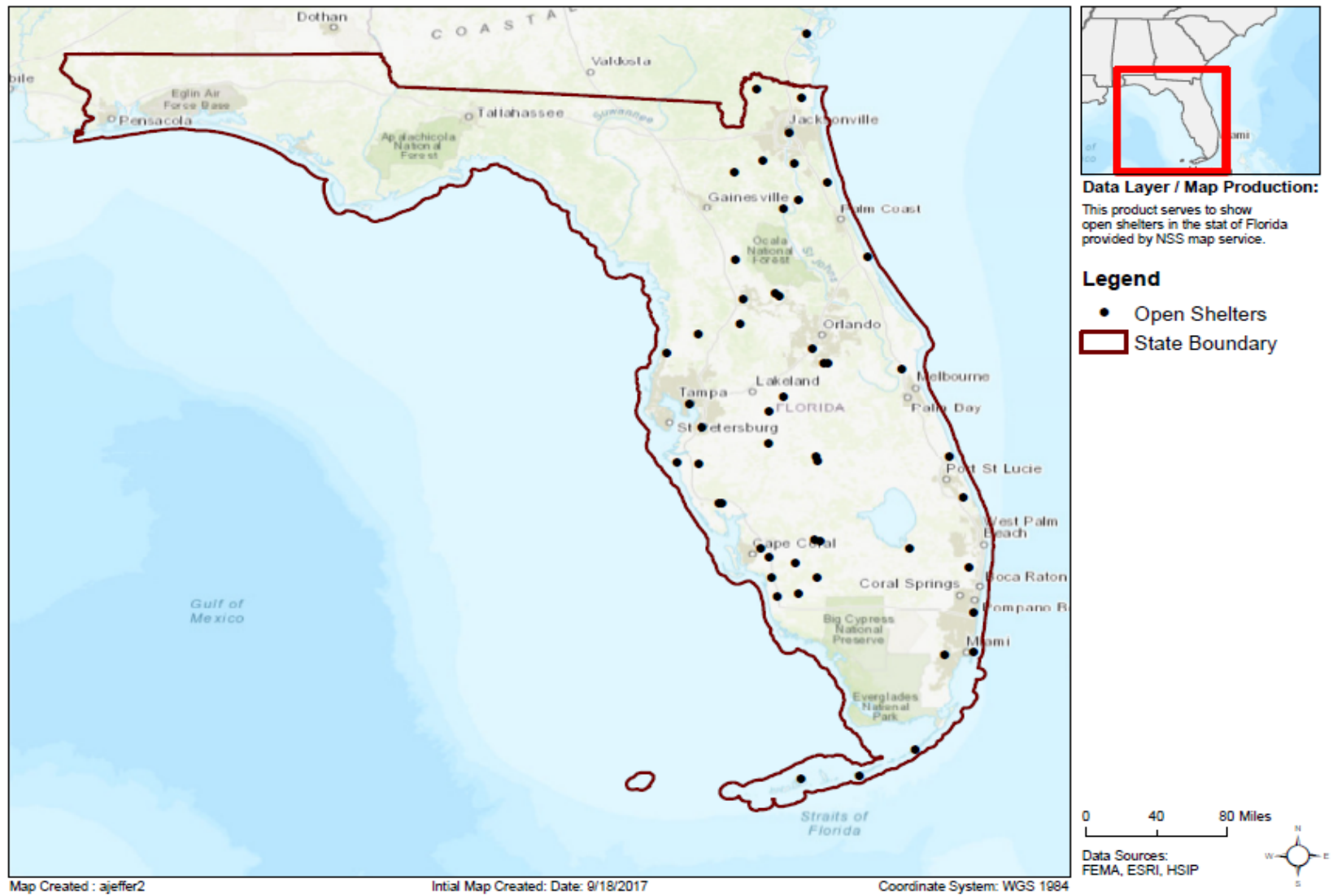
Branch 1: TBD	Branch 2: Nancy Casper	Branch 3: Rodlyn Cole
EE T80	U Woodrow Gains	M Elise Plante/ Rodlyn Cole
CC T80	WW Woodrow Gains	N Drew Seward
DD Jeff Affann	AA Donovan Puffer	O Roland Rivers
EE Jeff Affann	JJ Donovan Puffer	P Mark Dickerson/Tommy Rankin
	Z Odis Spencer	Q Lon Blasco
	Y Odis Spencer	R James Alford
	GG John Fenn	S Scott Zeffram
	H John Fenn	
Branch 4: Delph Diamont	Branch 5: Willie Nun	Branch 6: Elise Roper
E Anwar Munas	A Mark Landry	Seminole Tribe of Florida
F Robert Spence	Kandy Mathe	
G Wayne Storch	Joe Grot	Branch 7: Scott Kinggrass
H JT Ackermann	B Walt Cushman	
J Fred Wehrenberg	C Richard Flood	
K Rupert Dennis	D Q Winfield	Miccosukee
L Gerald McLemore		



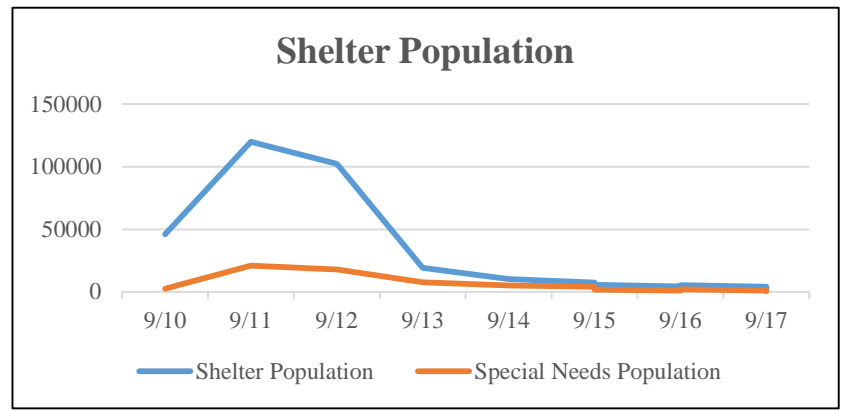
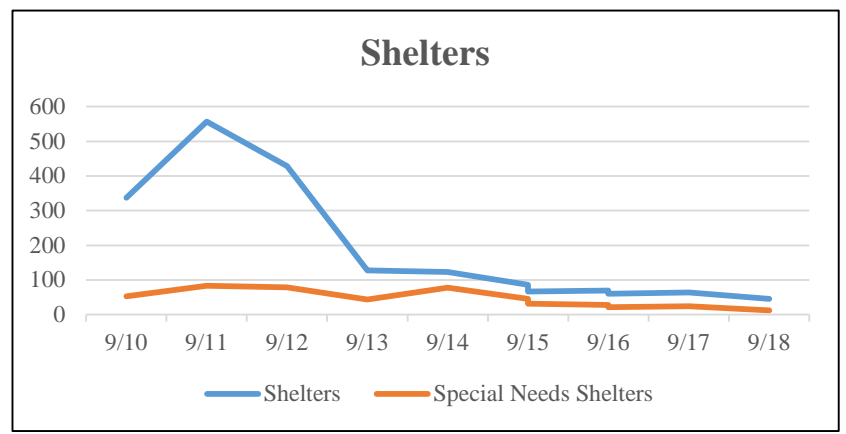


Open Shelters - Florida: (18 September 2017, 0600 EDT)

FEMA-4337-DR-FL



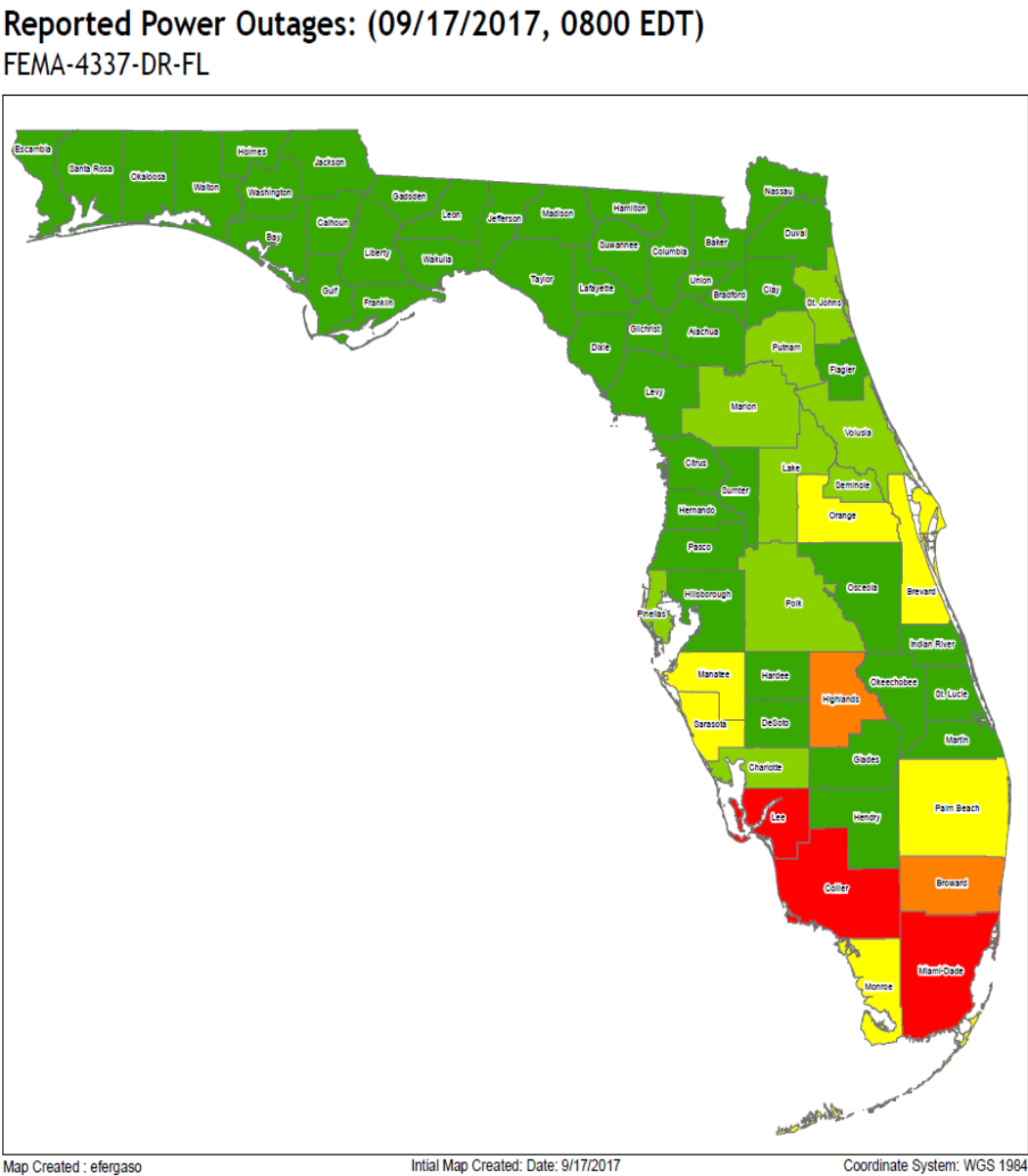
Sheltering	
Total Shelter Population:	3,225
Total Open Shelters:	45
Special Needs Shelters	
Total Special Needs Population:	617
Total Special Needs Shelters:	12



Note: Updates in blue

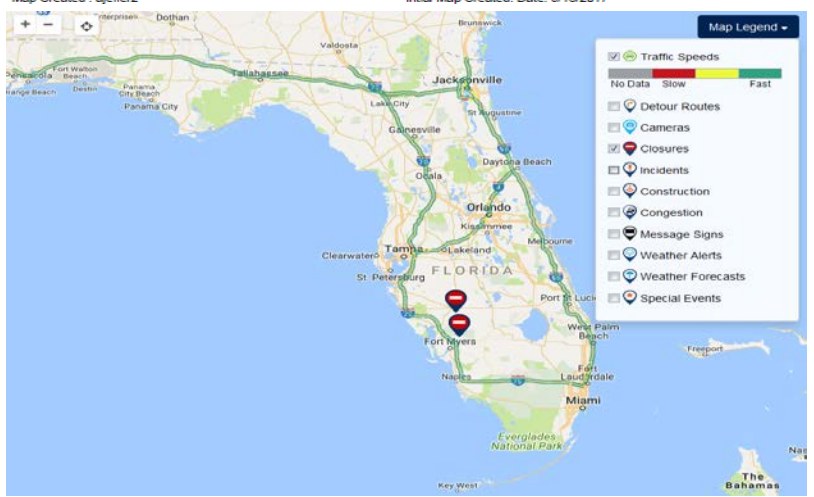
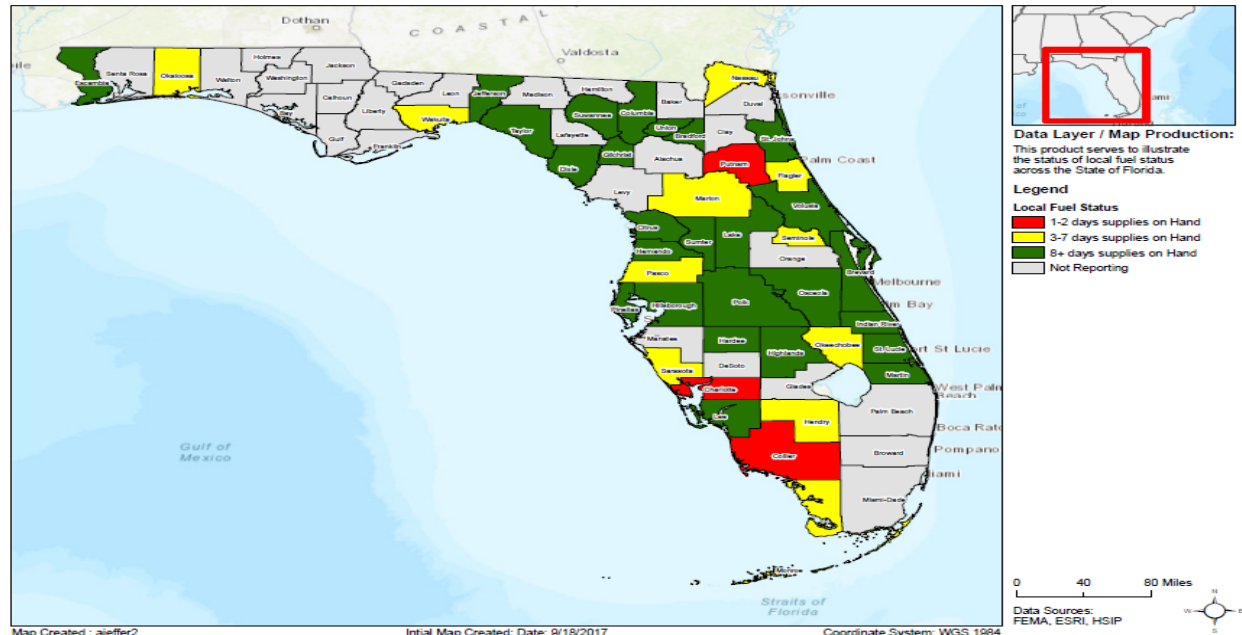
County	COUNTY TOTALS			
	Current Number	Number of	% With	% Out
ALACHUA	1,580	130,032	99%	1%
BAKER	310	11,363	97%	3%
BAY	0	115,629	100%	0%
BRADFORD	220	12,649	98%	2%
BREVARD	2,330	310,644	99%	1%
BROWARD	13,464	933,354	99%	1%
CALHOUN	0	3,936	100%	0%
CHARLOTTE	6,448	114,958	94%	6%
CITRUS	1,799	87,714	98%	2%
CLAY	20	94,839	100%	0%
COLLIER	70,446	245,911	71%	29%
COLUMBIA	20	33,363	100%	0%
DESOTO	2,630	17,571	85%	15%
DIXIE	0	10,017	100%	0%
DUVAL	312	449,842	100%	0%
ESCAMBIA	0	156,136	100%	0%
FLAGLER	1,280	58,019	98%	2%
FRANKLIN	0	10,202	100%	0%
GADSDEN	0	22,320	100%	0%
GILCHRIST	0	8,900	100%	0%
GLADES	661	7,254	91%	9%
GULF	0	10,909	100%	0%
HAMILTON	0	6,712	100%	0%
HARDEE	1,268	12,291	90%	10%
HENDRY	4,401	18,750	77%	23%
HERNANDO	443	94,940	100%	0%
HIGHLANDS	24,229	62,465	61%	39%
HILLSBOROU	0	632,953	100%	0%
HOLMES	0	10,423	100%	0%
INDIAN RIVER	240	91,545	100%	0%
JACKSON	0	26,161	100%	0%
JEFFERSON	0	8,113	100%	0%
LAFAYETTE	0	4,045	100%	0%
LAKE	12,044	177,867	93%	7%

County	COUNTY TOTALS			
	Current Number	Number of	% With	% Out
LEE	67,405	438,984	85%	15%
LEON	0	141,776	100%	0%
LEVY	20	24,710	100%	0%
LIBERTY	0	4,069	100%	0%
MADISON	0	10,708	100%	0%
MANATEE	11,370	209,757	95%	5%
MARION	7,200	189,091	96%	4%
MARTIN	210	93,400	100%	0%
MIAMI-DADE	52,880	1,137,086	95%	5%
MONROE	18,561	63,773	71%	29%
NASSAU	1,890	44,796	96%	4%
OKALOOSA	0	108,411	100%	0%
OKEECHOBEE	70	22,790	100%	0%
ORANGE	20,897	580,272	96%	4%
OSCEOLA	0	152,731	100%	0%
PALM BEACH	2,450	766,847	100%	0%
PASCO	0	270,095	100%	0%
PINELLAS	0	551,917	100%	0%
POLK	17,053	330,732	95%	5%
PUTNAM	1,110	41,266	97%	3%
SANTA ROSA	0	76,256	100%	0%
SARASOTA	22,800	263,835	91%	9%
SEMINOLE	17,586	210,503	92%	8%
ST. JOHNS	1,580	130,769	99%	1%
ST. LUCIE	270	153,830	100%	0%
SUMTER	1,221	73,610	98%	2%
SUWANNEE	380	22,757	98%	2%
TAYLOR	0	12,916	100%	0%
UNION	10	5,438	100%	0%
VOLUSIA	18,136	286,545	94%	6%
WAKULLA	0	15,463	100%	0%
WALTON	0	59,476	100%	0%
WASHINGTON	0	13,090	100%	0%
Tota	407,244	10,499,526	96.12%	3.88%

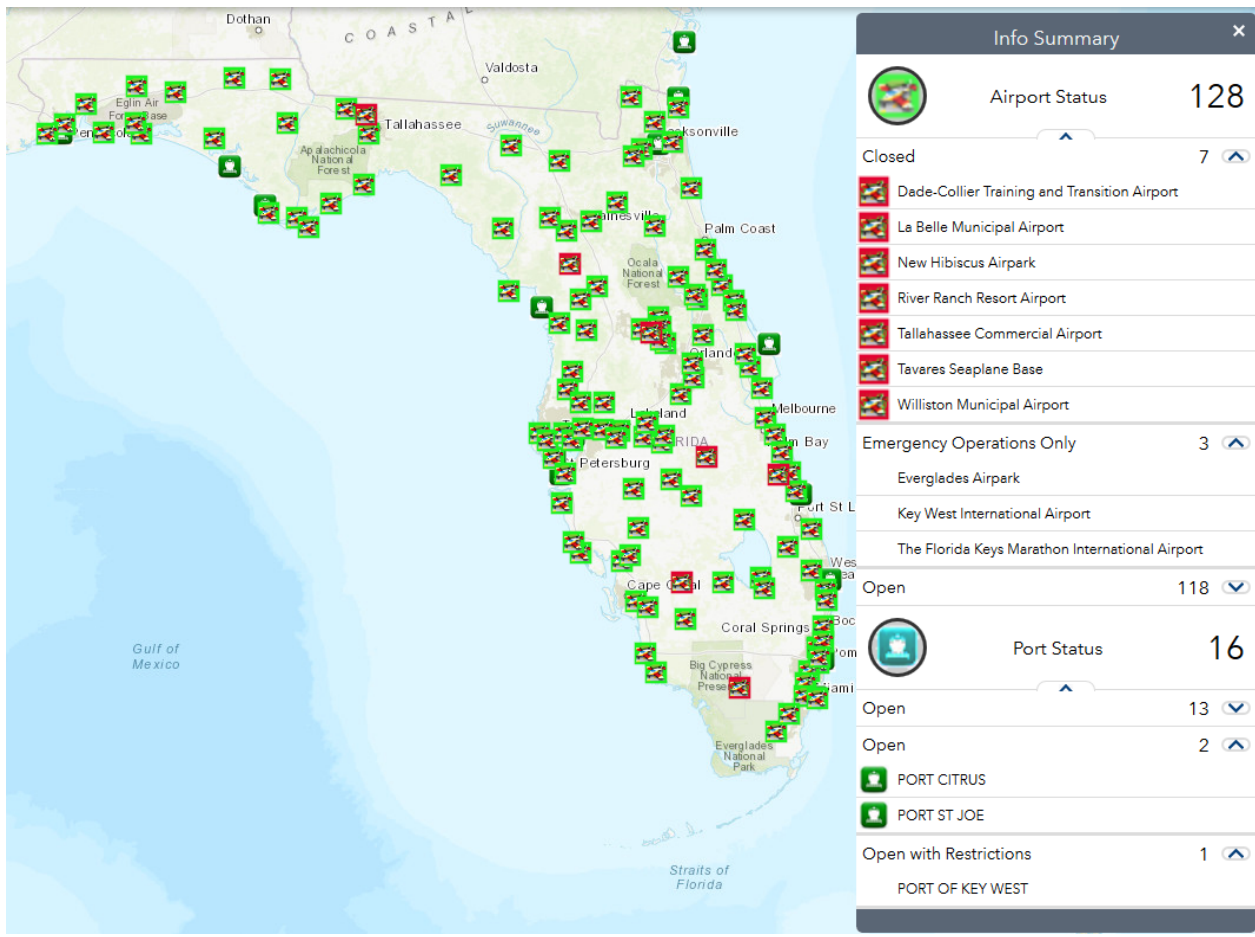




Local Fuel Status - Florida: (18 September 2017, 0100 EDT)  
FEMA-4337-DR-FL



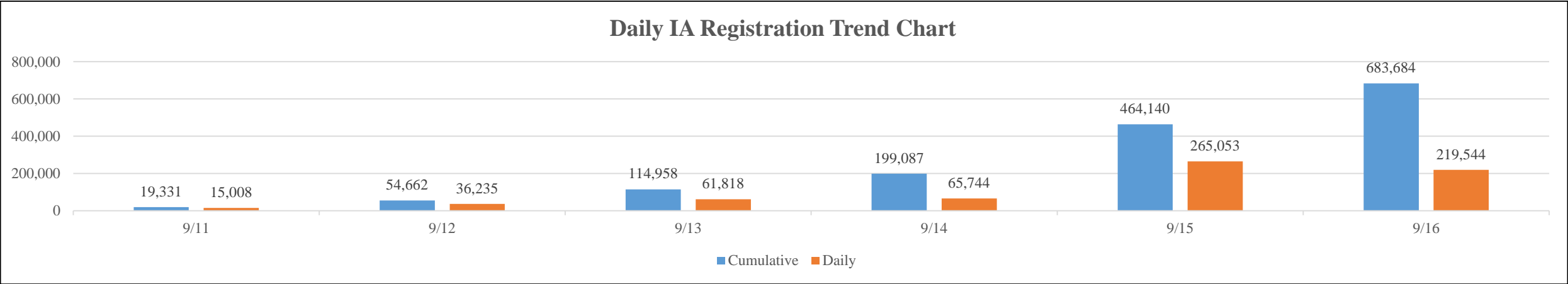
Roads & Bridges	
Central	None
Northeast:	None
Southwest:	SR-31
Southeast:	None



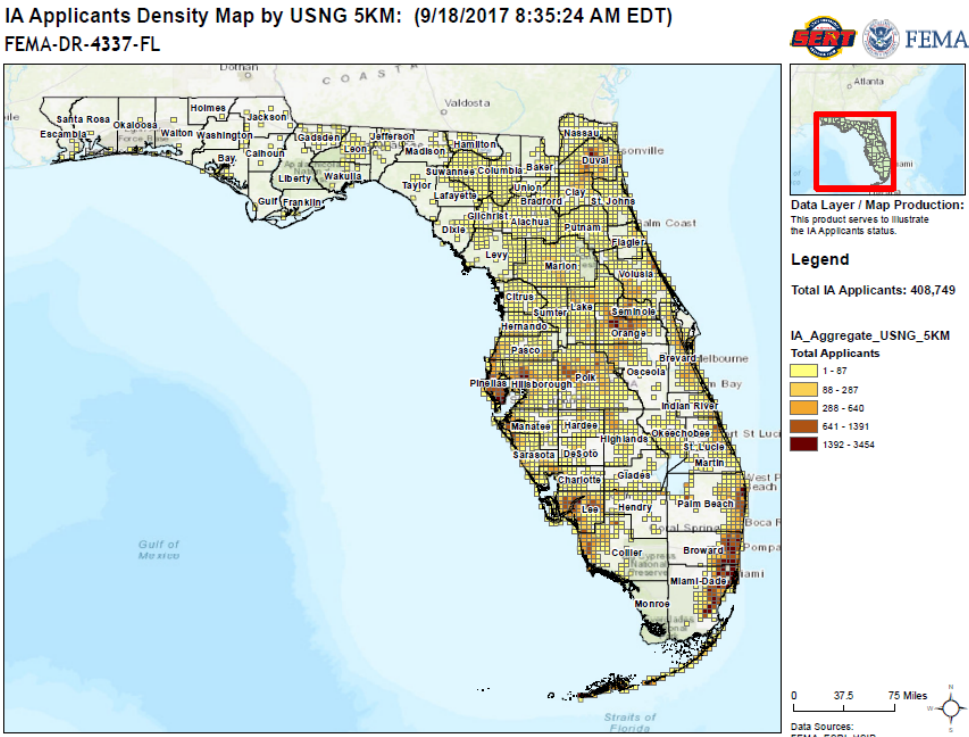
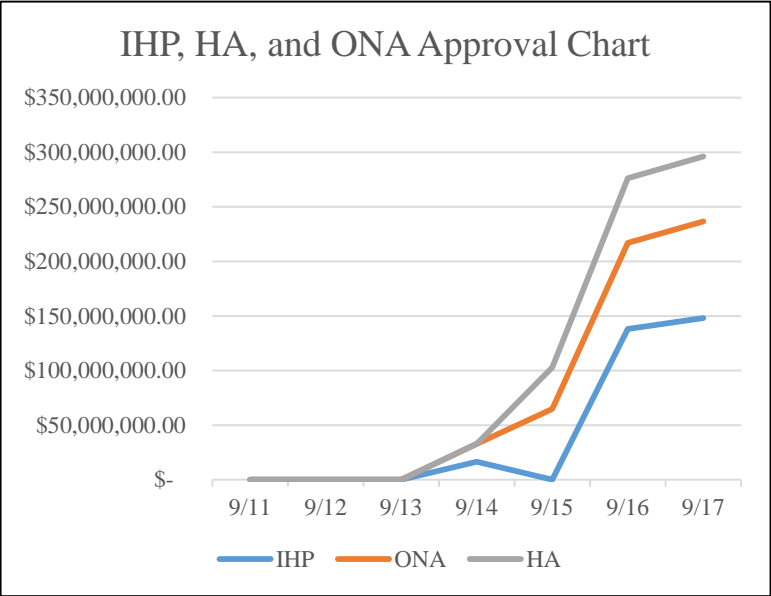
School/Office Closures	
Schools Closed:	13 counties report open public school systems, remaining 54 counties are closed.
Gov't Buildings Closed:	38 counties report open offices; 29 counties report closed offices. NOTE: Today is Sunday

Note: Updates in blue





Transitional Shelter Assistance	
Households Currently Checked In	4,892
Occupied Hotel Rooms	0



Individual Assistance	
Total Registrations	642,193
Total IHP \$\$ Approved	\$148,054,496
Total ONA \$\$ Approved	\$88,479,478.50
Total HA \$\$ Approved	\$59,575,017.50
Max \$\$ Awards (0)	\$0

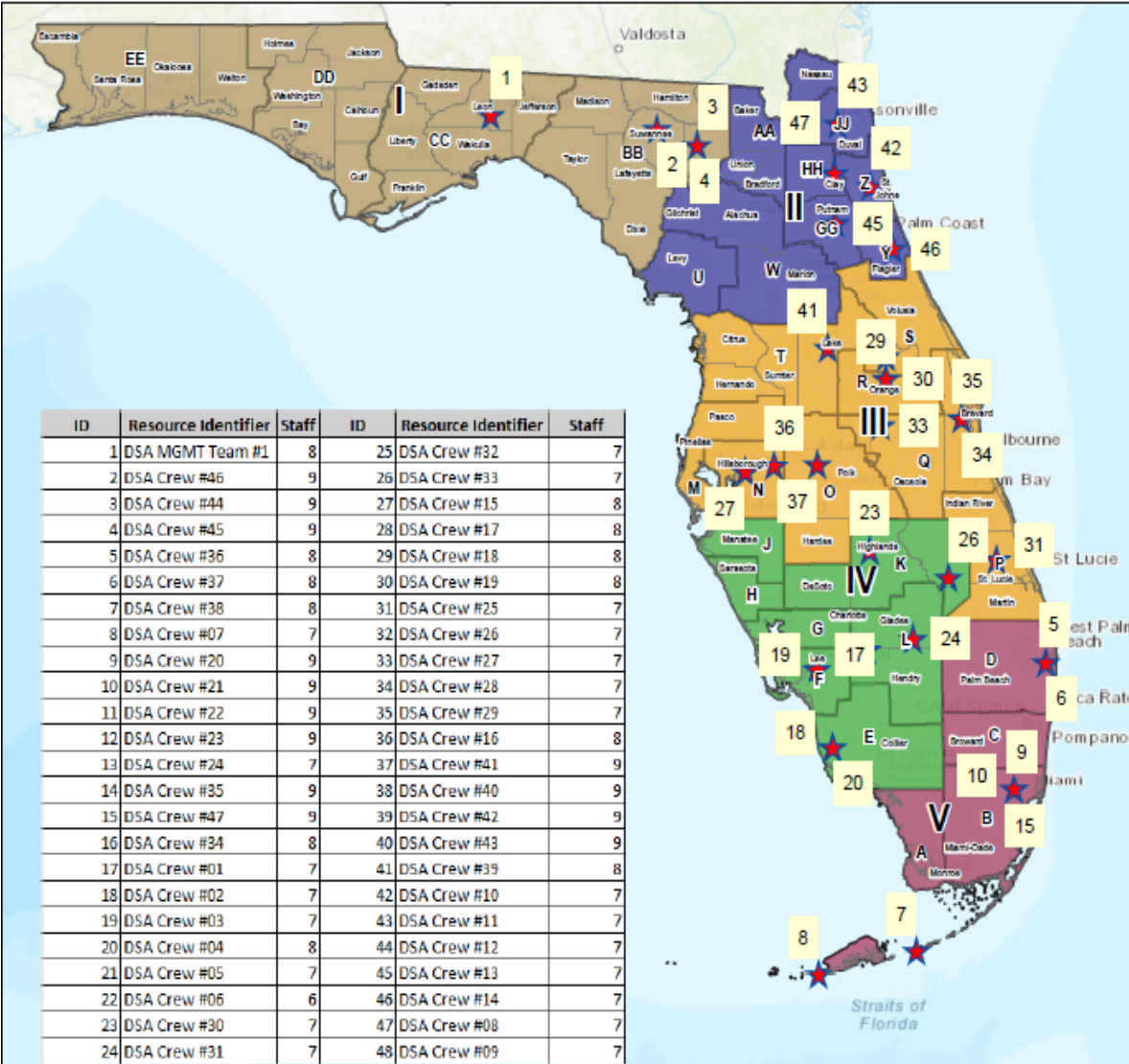
Housing Inspections	
Inspections	107,072
Total Inspections Returned	1,132
Outstanding	41
% Completed	0.00%

DRC Activity	
Totals Daily Visits	921
Total Cumulative Visits	2047
Total Daily Return Visits	0
Total Daily First Time Visits	0



Disaster Survivor Assistance		
DSATs in the Field		394
Counties with Active DSATs		45
Counties on Limited Presence		0000


Activity	Daily	Cumulative
Homes Visited	921	2047
Survivor Interactions	1011	3820
Survivor Registrations	514	1777
Case Updates	25	55
Case Inquiries	26	161
Whole Community Referrals	81	622
Community Locations Visited	18	88
Private Sector Visited	8	82
Public Space	6	47
Other	1	110

Force Laydown - DSA(16 September 2017, 1200 EDT)  
FEMA-4337-DR-FL



ID	Resource Identifier	Staff	ID	Resource Identifier	Staff
1	DSA MGMT Team #1	8	25	DSA Crew #32	7
2	DSA Crew #46	9	26	DSA Crew #33	7
3	DSA Crew #44	9	27	DSA Crew #15	8
4	DSA Crew #45	9	28	DSA Crew #17	8
5	DSA Crew #36	8	29	DSA Crew #18	8
6	DSA Crew #37	8	30	DSA Crew #19	8
7	DSA Crew #38	8	31	DSA Crew #25	7
8	DSA Crew #07	7	32	DSA Crew #26	7
9	DSA Crew #20	9	33	DSA Crew #27	7
10	DSA Crew #21	9	34	DSA Crew #28	7
11	DSA Crew #22	9	35	DSA Crew #29	7
12	DSA Crew #23	9	36	DSA Crew #16	8
13	DSA Crew #24	7	37	DSA Crew #41	9
14	DSA Crew #35	9	38	DSA Crew #40	9
15	DSA Crew #47	9	39	DSA Crew #42	9
16	DSA Crew #34	8	40	DSA Crew #43	9
17	DSA Crew #01	7	41	DSA Crew #39	8
18	DSA Crew #02	7	42	DSA Crew #10	7
19	DSA Crew #03	7	43	DSA Crew #11	7
20	DSA Crew #04	8	44	DSA Crew #12	7
21	DSA Crew #05	7	45	DSA Crew #13	7
22	DSA Crew #06	6	46	DSA Crew #14	7
23	DSA Crew #30	7	47	DSA Crew #08	7
24	DSA Crew #31	7	48	DSA Crew #09	7






**Data Layer / Map Production:**  
This product serves to illustrate the locations for Federal assets responding to Hurricane Irma

**Legend**

**Functional Area**

 Disaster Survivor Assistance

0 37.5 75 Miles

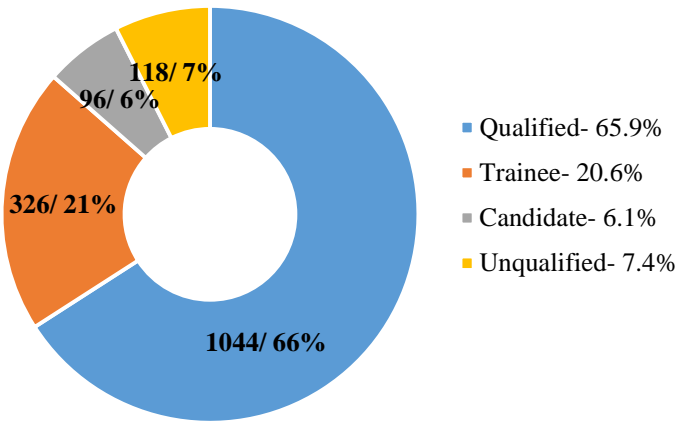
Data Sources:  
FEMA, ESRI, HSIP

Coordinate System: WGS 1984

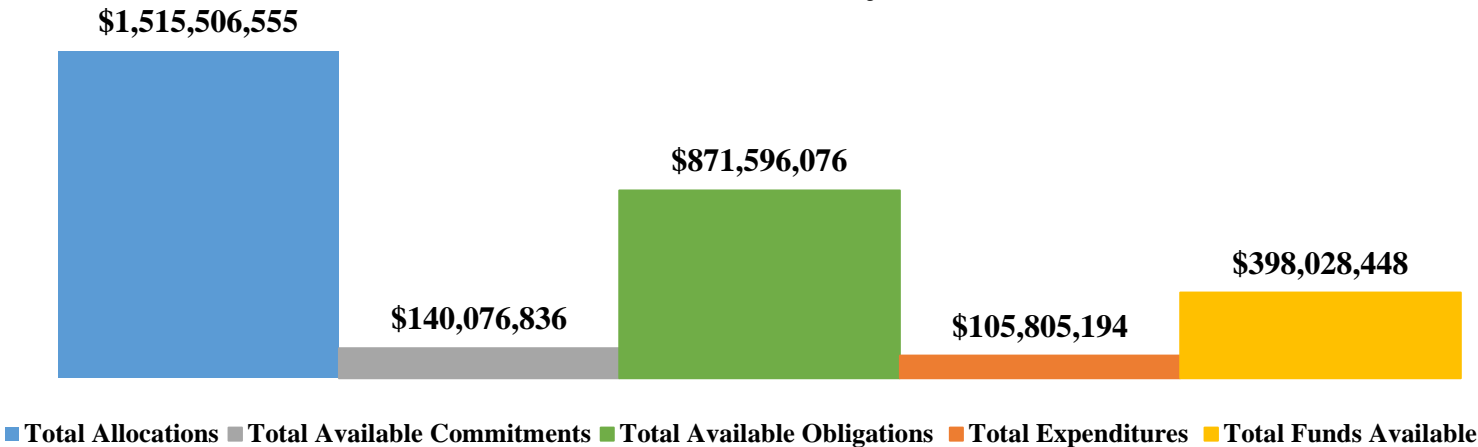


Deployment Proficiency

(# of people/ % of people)



Finance Summary

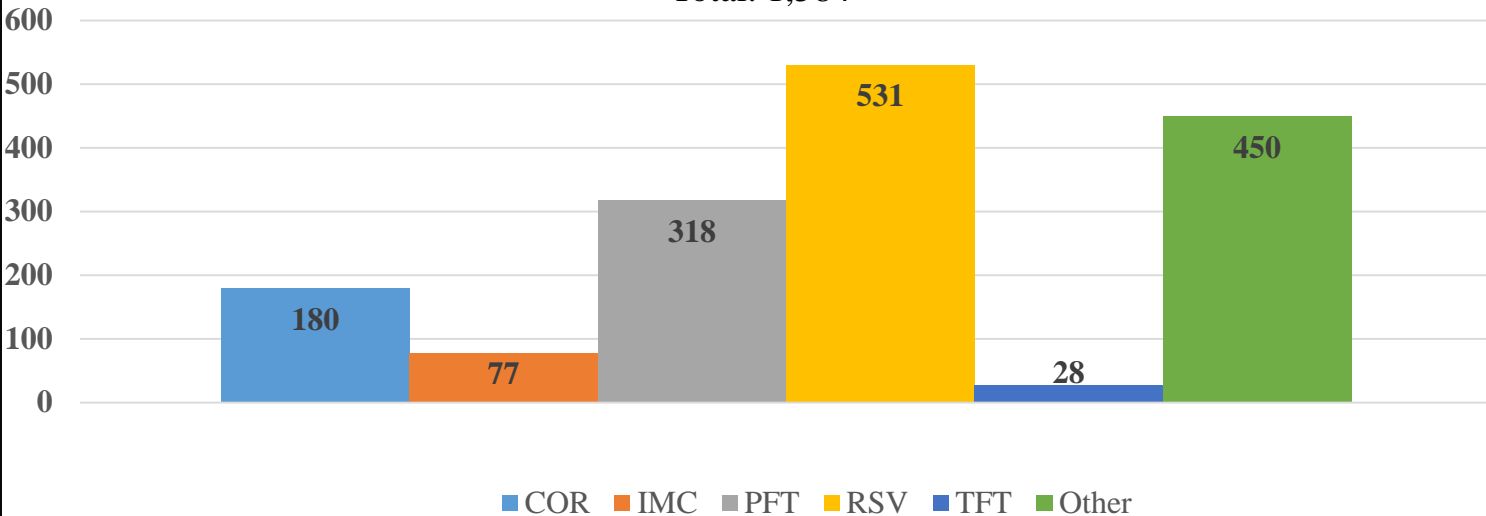


4337-DR-FL Staffing Summary

Checking In	177
Deployed	1,584
On Rotation	1
On Medical	0
Checking Out	0
Checked Out	10
Demobilized	34

Staffing By Employee Type

Total: 1,584





September 2017

