















Serial No.	User Name	Report Date	Time Stamp	Area	GPS	Picture	Report
1	ZSM Dhaka North	02/09/2021	9:24 AM	R923+VH4, Dhaka, Bangladesh	23.8022147, 90.3540744		Mirpur
2	ZSM Dhaka North	04/09/2021	8:45 AM	Q9X3+R2H, Dhaka, Bangladesh	23.7993917, 90.3526777		Mirpur
3	ZSM Dhaka North	04/09/2021	9:10 AM	R9C8+M6J, Dhaka 1216, Bangladesh	23.8217188, 90.3655054		Mirpur
4	ZSM Dhaka North	04/09/2021	11:08 AM	2 Rd No. 11, Dhaka 1216, Bangladesh	23.8148394, 90.3665638		Mirpur
5	ZSM Dhaka North	05/09/2021	9:30 AM	1g Avenue 3, Dhaka 1216, Bangladesh	23.8022705, 90.3518591		Mirpur
6	ZSM Dhaka North	05/09/2021	11:14 AM	Sir Salim Ullah Legacy, Azimpur Rd, Dhaka 1205, Bangladesh	23.7214781, 90.3878397		Mirpur
7	ZSM Dhaka North	06/09/2021	9:15 AM	10 Road No. 03, Dhaka, Bangladesh	23.8003433, 90.351605		Mirpur

Serial No.	User Name	Report Date	Time Stamp	Area	GPS	Picture	Report
8	ZSM Dhaka North	07/09/2021	8:57 AM	Q9X3+9CW, Dhaka, Bangladesh	23.7985175, 90.3535642		Mirpur
9	ZSM Dhaka North	08/09/2021	9:07 AM	15 Road No. 04, Dhaka, Bangladesh	23.8001177, 90.3518043		Mirpur
10	ZSM Dhaka North	09/09/2021	9:09 AM	R922+7WV, Dhaka, Bangladesh	23.8008379, 90.3522637		Mirpur
11	ZSM Dhaka North	09/09/2021	10:17 AM	Q986+47P, Dhaka, Bangladesh	23.7654001, 90.3607201		Mohammadpur
12	ZSM Dhaka North	11/09/2021	9:32 AM	Road No. 4, Dhaka, Bangladesh	23.8032856, 90.3497987		Mirpur
13	ZSM Dhaka North	11/09/2021	11:03 AM	11, 1216 Begum Rokeya Avenue, Dhaka 1216, Bangladesh	23.814792, 90.3663579		Mirpur
14	ZSM Dhaka North	12/09/2021	9:15 AM	R922+7WV, Dhaka, Bangladesh	23.8008543, 90.352302		Mirpur

Serial No.	User Name	Report Date	Time Stamp	Area	GPS	Picture	Report
15	ZSM Dhaka North	12/09/2021	10:25 AM	Unnamed Road, Dhaka, Bangladesh	23.8044327, 90.3561759		Mirpur
16	ZSM Dhaka North	12/09/2021	12:26 PM	1205 New Market Backside Road, Dhaka 1205, Bangladesh	23.733333, 90.3827514		Mirpur
17	ZSM Dhaka North	13/09/2021	9:08 AM	1 Rd Number 5, Dhaka 1216, Bangladesh	23.8027041, 90.3501731		Mirpur
18	ZSM Dhaka North	14/09/2021	9:23 AM	Rd No. 1, Dhaka, Bangladesh	23.8008388, 90.3512871		Mirpur
19	ZSM Dhaka North	15/09/2021	9:11 AM	10 Road No. 02, Dhaka 1216, Bangladesh	23.800877, 90.3523894		Mirpur
20	ZSM Dhaka North	15/09/2021	2:07 PM	13 Tajmahal Rd, Dhaka, Bangladesh	23.7655368, 90.3612647		Mohammadpur
21	ZSM Dhaka North	16/09/2021	9:15 AM	10 Road No. 02, Dhaka 1216, Bangladesh	23.8008916, 90.3523595		Mirpur



Serial No.	User Name	Report Date	Time Stamp	Area	GPS	Picture	Report
22	ZSM Dhaka North	19/09/2021	9:21 AM	Road No. 4, Dhaka, Bangladesh	23.8032572, 90.3497924		Mirpur
23	ZSM Dhaka North	19/09/2021	10:35 AM	R934+WCW, Dhaka, Bangladesh	23.8049118, 90.3561236		Mirpur
24	ZSM Dhaka North	20/09/2021	9:25 AM	House-8/9 ,Road-03 Block New C, à çà ¾à •à ¾, Bangladesh	23.8031543, 90.3499276		Mirpur
25	ZSM Dhaka North	20/09/2021	1:40 PM	20 Tajmahal Rd, Dhaka, Bangladesh	23.7654151, 90.3608723		Mohammadpur
26	ZSM Dhaka North	21/09/2021	9:28 AM	13 Rd No. 1, Dhaka, Bangladesh	23.8033297, 90.3497667		Mirpur
27	ZSM Dhaka North	22/09/2021	9:43 AM	House-59 ,Road-03 ,Block-B, à çà ¾à •à ¾ 1216, Bangladesh	23.8218423, 90.3660632		Mirpur
28	ZSM Dhaka North	23/09/2021	9:18 AM	R922+JMP, Dhaka, Bangladesh	23.8016749, 90.351528		Mirpur



Serial No.	User Name	Report Date	Time Stamp	Area	GPS	Picture	Report
29	ZSM Dhaka North	25/09/2021	9:06 AM	10 Road No. 02, Dhaka 1216, Bangladesh	23.8008613, 90.3522788		Mirpur
30	ZSM Dhaka North	25/09/2021	12:59 PM	New Market Backside Road, Dhaka 1205, Bangladesh	23.7339203, 90.3827833		New market
31	ZSM Dhaka North	26/09/2021	9:24 AM	1 Rd Number 5, Dhaka 1216, Bangladesh	23.8026334, 90.3504034		Mirpur
32	ZSM Dhaka North	26/09/2021	2:51 PM	House 1, à çà ¾à •à ¾ 1216, Bangladesh	23.8083818, 90.3731853		Mirpur
33	ZSM Dhaka North	26/09/2021	3:27 PM	67/5 Rd No. 4, Dhaka 1216, Bangladesh	23.8215757, 90.3665917		Mirpur
34	ZSM Dhaka North	26/09/2021	4:33 PM	Road No. 5, Dhaka, Bangladesh	23.7998177, 90.3527126		Mirpur
35	ZSM Dhaka North	26/09/2021	5:03 PM	5 Road No. 03, Dhaka, Bangladesh	23.7999633, 90.3507627		Mirpur

Serial No.	User Name	Report Date	Time Stamp	Area	GPS	Picture	Report
36	ZSM Dhaka North	27/09/2021	9:37 AM	36 Road No. 02, Dhaka, Bangladesh	23.8013776, 90.3517435		Mirpur
37	ZSM Dhaka North	27/09/2021	11:04 AM	23 Tajmahal Rd, Dhaka, Bangladesh	23.7653519, 90.3608085		Mohammadpur
38	ZSM Dhaka North	27/09/2021	1:07 PM	Mukti Joddha Market, Dhaka 1216, Bangladesh	23.7982273, 90.3513515		Mirpur
39	ZSM Dhaka North	28/09/2021	9:59 AM	R922+JMP, Dhaka, Bangladesh	23.8017329, 90.3516008		Mirpur
40	ZSM Dhaka North	28/09/2021	1:58 PM	Q9X2+9H5, Dhaka, Bangladesh	23.7984325, 90.3514817		Mirpur
41	ZSM Dhaka North	28/09/2021	1:59 PM	Mukti Joddha Market, Dhaka 1216, Bangladesh	23.7984856, 90.3514894		Mirpur
42	ZSM Dhaka North	28/09/2021	2:21 PM	Mukti Joddha Market, Dhaka 1216, Bangladesh	23.7983488, 90.3514351		Mirpur

Serial No.	User Name	Report Date	Time Stamp	Area	GPS	Picture	Report
43	ZSM Dhaka North	29/09/2021	9:19 AM	R922+R4C, Dhaka, Bangladesh	23.801873, 90.3503998		Mirpur
44	ZSM Dhaka North	29/09/2021	2:41 PM	Mukti Joddha Market, Dhaka 1216, Bangladesh	23.7983258, 90.3512962		Mirpur
45	ZSM Dhaka North	30/09/2021	9:31 AM	R922+JM Dhaka, Bangladesh	23.8015098, 90.3517071		Mirpur
46	ZSM Dhaka North	30/09/2021	2:01 PM	Road No. 5, Dhaka, Bangladesh	23.7998299, 90.352868		Mirpur
47	ZSM Dhaka North	02/10/2021	9:23 AM	1/8 Rd No. 1, Dhaka, Bangladesh	23.8034889, 90.3498772		Mirpur
48	ZSM Dhaka North	02/10/2021	12:27 PM	2 Nilambar Shaha Rd, Dhaka, Bangladesh	23.7265363, 90.3728268		Mohammadpur
49	ZSM Dhaka North	02/10/2021	1:00 PM		23.7321422, 90.3701386		new market

Serial No.	User Name	Report Date	Time Stamp	Area	GPS	Picture	Report
50	ZSM Dhaka North	02/10/2021	1:01 PM	50 Ganaktuli Rd, Dhaka 1205, Bangladesh	23.7321422, 90.3701386		new market
51	ZSM Dhaka North	04/10/2021	9:01 AM	Q9X3+J76, Dhaka, Bangladesh	23.7990674, 90.3530692		Mirpur