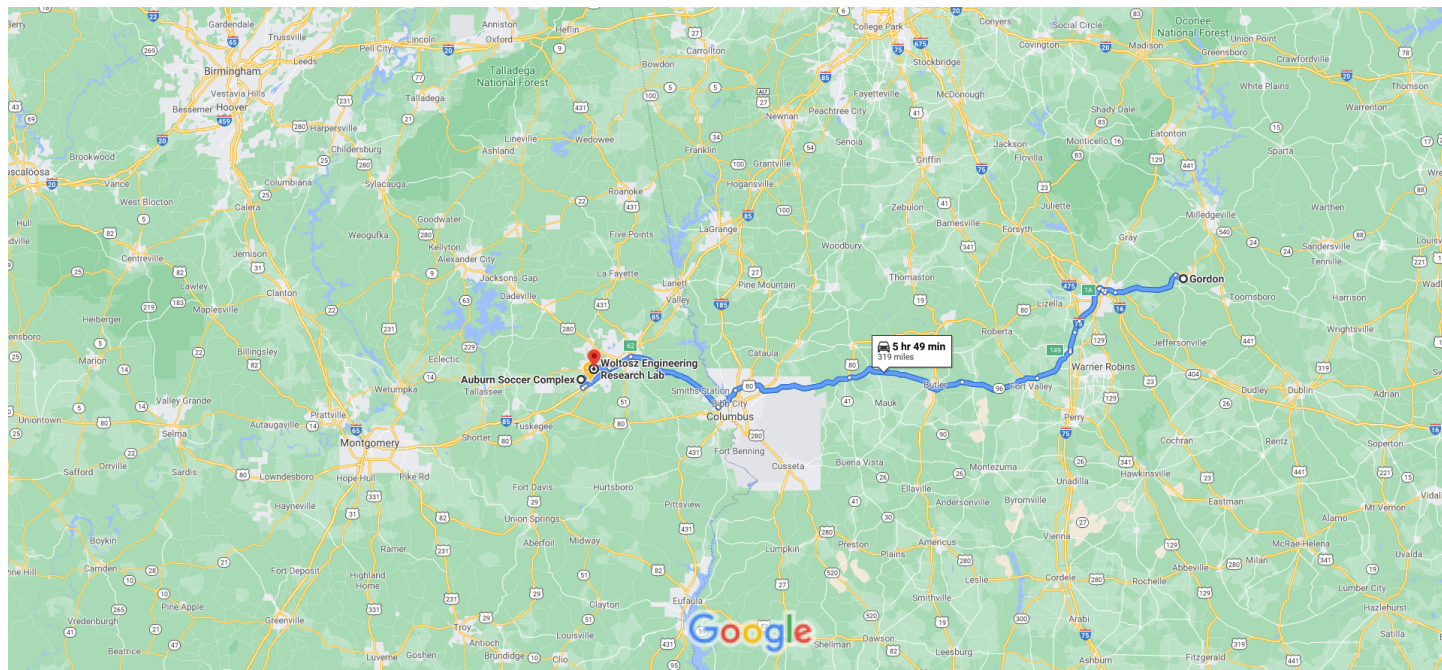




Woltosz Engineering Research Lab to Woltosz Engineering Research Lab

Drive 319 miles, 5 hr 49 min



Map data ©2021 Google 10 mi

Woltosz Engineering Research Lab

Auburn, AL 36849

- ↑ 1. Head west toward Dormitory Dr/War Eagle Way
177 ft
- 2. Turn right onto Dormitory Dr/War Eagle Way
0.2 mi
- 3. Turn right onto S Donahue Dr
0.1 mi
- 4. Turn left onto W Magnolia Ave
0.2 mi
- ↑ 5. Continue onto Wire Rd
3.5 mi
- 6. Turn right
[Destination will be on the left](#)
0.3 mi


12 min (4.3 mi)


Auburn Soccer Complex


2340 Wire Rd, Auburn, AL 36832


Get on I-85 N from Wire Rd and Cox Rd


7 min (3.7 mi)

-  7. Head east toward Wire Rd

 0.3 mi
-  8. Turn left onto Wire Rd


 0.8 mi
-  9. Turn right toward Cox Rd


 92 ft
-  10. Continue onto Cox Rd


 2.2 mi
-  11. Turn left to merge onto I-85 N


 0.4 mi


Follow I-85 N, US-280 E/US-431 S and US-80 E to GA-540/SR 96 E in Geneva


-
- 1 hr 7 min (66.5 mi)
-  12. Merge onto I-85 N


 0.3 mi
 -  13. Keep left to stay on I-85 N

 11.3 mi
 -  14. Take exit 62 to merge onto US-280 E/US-431 S/Columbus Pkwy toward Phenix City

 [Continue to follow US-280 E/US-431 S](#)


 22.7 mi
 -  15. Turn left onto the US-80 E ramp to I-185/Columbus


 279 ft
 -  16. Continue onto US-80 E



 [Entering Georgia](#)


 32.1 mi


Get on I-75 N in Byron from GA-540

-
- 56 min (54.0 mi)
-  17. Continue onto GA-540/SR 96 E

 26.7 mi
 -  18. Continue straight to stay on GA-540/SR 96 E

 [Continue to follow GA-540](#)
 [Pass by Dollar General \(on the left in 2.5 mi\)](#)


 26.8 mi
 -  19. Continue onto GA-49 N


 453 ft
 -  20. Turn left to merge onto I-75 N


 0.4 mi


Follow I-75 N and US-23 S to GA-540/US-80 E in Bibb County


20 min (18.9 mi)


-  21. Merge onto I-75 N


6.5 mi
-  22. Keep right to stay on I-75 N

8.4 mi
-  23. Use the right lane to take the I-16 E exit

0.5 mi
-  24. Continue onto I-16 E


0.4 mi
-  25. Use the right 2 lanes to take exit 1A for U.S. 23 S/U.S. 129 N/GA-49 N

0.2 mi
-  26. Turn left onto GA-49 N/US-129 N/US-23 S/North Ave



0.1 mi
-  27. Turn right onto US-23 S


2.8 mi

Continue on GA-540. Drive to Milledgeville Rd in Gordon

- 18 min (16.8 mi)
-  28. Slight left onto GA-540/US-80 E

14.9 mi

 [Continue to follow GA-540](#)
 -  29. Turn right onto GA-18 E

1.1 mi
 -  30. Slight left onto Milledgeville Rd


0.7 mi

2 hr 47 min (160 mi)



Gordon


Georgia 31031

Follow GA-540 to Coliseum Dr in Macon


- 22 min (19.1 mi)
-  31. Head west on Milledgeville Rd toward S Main St/State Spur 18

0.7 mi

 [Pass by Flash Foods \(on the right\)](#)
 -  32. Turn right onto GA-18 W






1.1 mi
 -  33. Turn left onto GA-540

17.2 mi

 [Pass by Ez Mart \(on the right in 16.5 mi\)](#)




Take I-75 S to GA-49 S/GA-540 in Byron. Take exit 149 from I-75 S

17 min (17.7 mi)

-  34. Use the left 2 lanes to turn left onto Coliseum Dr
0.6 mi
-  35. Slight right to merge onto I-16 W
1.5 mi
-  36. Use any lane to merge onto I-75 S toward Valdosta
11.5 mi
-  37. Keep left to stay on I-75 S
3.9 mi
-  38. Take exit 149 toward Byron/Fort Valley
0.3 mi








Continue to Columbus

1 hr 22 min (80.0 mi)

-  39. Turn right onto GA-49 S/GA-540
9.7 mi
-  40. Turn right onto GA-49 Connector W/GA-540
 [Pass by Hardee's \(on the right in 63.5 mi\)](#)
70.3 mi




Continue on US-80 W. Take US-280 W/US-431 N to Bent Creek Rd in Auburn. Take exit 57 from I-85 S




34 min (33.1 mi)

-  41. Continue onto US-80 W
 [Entering Alabama](#)
5.6 mi
-  42. Exit onto US-280 W/US-431 N toward Opelika
22.3 mi
-  43. Use the left 2 lanes to turn left to merge onto I-85 S/US-280 W
 [Continue to follow I-85 S](#)
4.7 mi
-  44. Take exit 57 toward Auburn University
0.4 mi
-  45. Keep right and merge onto Bent Creek Rd
266 ft

Take E Glenn Ave to your destination

15 min (4.7 mi)

-  46. Merge onto Bent Creek Rd
0.2 mi
-  47. Turn left onto E Glenn Ave
4.0 mi
-  48. Turn left onto N Donahue Dr
0.3 mi

-  49. Turn left onto Dormitory Dr/War Eagle Way
- 0.2 mi
-  50. Turn left
-  Destination will be on the left

 177 ft

2 hr 49 min (155 mi)

Woltosz Engineering Research Lab

Auburn, AL 36849

These directions are for planning purposes only. You may find that construction projects, traffic, weather, or other events may cause conditions to differ from the map results, and you should plan your route accordingly. You must obey all signs or notices regarding your route.