


**Simulation
data**

Visual point clouds




(a) 3D reconstruction
from blender simulation images

Lidar point clouds




(b) Airsim simulation

**Actual
data**



(c) 3D reconstruction
from real captured images



(d) 3D scanner scans 3D models