
























































































































































































































































































Average Weekend (Saturday + Sunday) Subway Ridership













































Station (alphabetical by borough)	2010	2011	2012	2013	2014	2015	2014-2015 Change	2015 Rank	
The Bronx									
138 St-Grand Concourse 	2,450	2,526	2,648	2,540	3,017	3,136	+119	+3.9%	362
149 St-Grand Concourse 	13,577	14,022	13,024	14,202	15,326	13,683	-1,643	-10.7%	130
161 St-Yankee Stadium 	32,363	34,258	35,820	35,071	36,176	36,969	+793	+2.2%	27
167 St 	10,696	11,089	11,188	10,176	10,417	11,942	+1,525	+14.6%	151
167 St 	11,997	11,956	11,924	12,887	13,220	12,890	-330	-2.5%	142
170 St 	10,987	11,081	10,952	9,768	9,960	11,398	+1,438	+14.4%	155
170 St 	7,263	7,788	8,324	9,216	9,490	8,737	-753	-7.9%	197
174 St 	7,353	6,817	7,210	7,907	8,003	6,797	-1,206	-15.1%	249
174-175 Sts 	5,403	5,651	5,833	6,499	6,777	6,271	-506	-7.5%	262
176 St 	5,379	6,484	6,508	6,067	6,217	7,318	+1,101	+17.7%	231
182-183 Sts 	6,158	6,135	5,807	6,617	6,939	6,660	-279	-4.0%	251
183 St 	7,281	7,591	7,588	6,967	7,056	7,944	+888	+12.6%	217
219 St 	3,545	3,367	3,827	3,889	4,056	3,837	-219	-5.4%	341
225 St 	4,359	4,246	4,838	4,754	5,043	4,935	-108	-2.1%	305
231 St 	8,160	7,274	9,704	8,676	9,568	9,480	-88	-0.9%	183
233 St 	5,416	5,277	5,971	5,956	6,434	6,007	-427	-6.6%	277
238 St 	3,134	2,477	3,716	3,199	3,801	3,719	-82	-2.2%	346
3 Av-138 St 	7,575	8,134	8,670	9,026	9,364	9,113	-251	-2.7%	189
3 Av-149 St 	21,053	20,811	25,356	21,890	24,819	19,003	-5,816	-23.4%	80
Allerton Av 	5,932	5,164	6,242	6,231	6,741	6,388	-353	-5.2%	256
Baychester Av 	2,630	2,368	3,032	3,111	2,132	1,683	-449	-21.1%	399
Bedford Park Blvd 	6,417	6,478	7,039	8,072	8,213	7,377	-836	-10.2%	229
Bedford Park Blvd-Lehman College 	5,333	5,545	5,303	5,062	5,093	6,026	+933	+18.3%	276
Bronx Park East 	2,807	2,285	2,880	2,953	3,063	2,679	-384	-12.5%	377
Brook Av 	7,437	7,487	6,742	7,191	7,198	7,126	-72	-1.0%	237
Buhre Av 	2,364	2,742	2,837	3,038	1,614	1,672	+58	+3.6%	400
Burke Av 	3,589	3,195	3,900	3,902	4,090	3,866	-224	-5.5%	340
Burnside Av 	12,466	12,390	12,070	11,259	11,310	12,829	+1,519	+13.4%	144
Castle Hill Av 	7,463	7,832	7,956	5,918	4,238	6,317	+2,079	+49.1%	260
Cypress Av 	3,787	3,713	3,445	3,803	3,870	3,941	+71	+1.8%	339
East 143 St-St Mary's St 	630	768	771	768	788	854	+66	+8.4%	417
East 149 St 	5,045	5,173	5,132	5,340	5,195	5,402	+207	+4.0%	291
East 180 St 	6,332	9,549	7,154	6,753	9,919	8,065	-1,854	-18.7%	215
Eastchester-Dyre Av 	2,860	2,543	3,212	3,334	2,193	1,697	-496	-22.6%	398
Elder Av 	10,289	2,675	7,207	7,638	7,860	7,534	-326	-4.1%	224







































































































Fordham Rd 	14,523	15,418	14,757	13,711	13,567	15,423	+1,856	+13.7%	111
Fordham Rd  	14,039	14,161	14,157	15,697	16,208	14,902	-1,306	-8.1%	117
Freeman St  	4,379	4,302	4,540	4,994	5,044	4,463	-581	-11.5%	321
Gun Hill Rd  	7,187	7,100	7,899	7,985	9,233	8,528	-705	-7.6%	204
Gun Hill Rd 	4,433	3,803	4,910	4,825	3,240	2,489	-751	-23.2%	384
Hunts Point Av 	10,609	10,510	11,168	10,574	10,352	11,670	+1,318	+12.7%	153
Intervale Av  	2,908	2,698	2,853	3,239	3,388	2,832	-556	-16.4%	371
Jackson Av  	5,272	5,038	4,578	5,497	5,780	5,063	-717	-12.4%	300
Kingsbridge Rd 	10,229	10,902	10,587	9,915	9,927	10,965	+1,038	+10.5%	161
Kingsbridge Rd  	8,248	8,236	8,373	9,193	9,756	8,995	-761	-7.8%	194
Longwood Av 	3,540	3,659	3,589	3,635	3,640	3,692	+52	+1.4%	349
Middletown Rd 	1,249	1,346	1,372	1,039	1,528	1,879	+351	+23.0%	391
Morris Park 	1,096	994	1,255	1,268	874	679	-195	-22.3%	419
Morrison Av-Soundview 	2,560	10,882	7,494	7,664	7,810	7,447	-363	-4.6%	226
Moshulu Pkwy 	9,412	9,738	9,261	8,681	8,721	9,816	+1,095	+12.6%	176
Mt Eden Av 	6,495	6,519	6,444	5,851	5,899	6,623	+724	+12.3%	252
Nereid Av  	2,941	2,849	3,396	3,841	3,725	3,501	-224	-6.0%	355
Norwood-205 St 	8,706	9,120	9,025	9,562	10,155	10,070	-85	-0.8%	171
Parkchester 	12,886	16,757	16,260	18,063	19,613	18,457	-1,156	-5.9%	81
Pelham Bay Park 	6,039	6,571	6,516	6,804	7,778	8,134	+356	+4.6%	212
Pelham Pkwy  	9,007	8,269	10,246	10,637	11,322	10,586	-736	-6.5%	164
Pelham Pkwy 	1,567	1,361	1,746	1,673	1,210	944	-266	-22.0%	416
Prospect Av  	7,440	6,950	6,521	7,683	8,085	6,935	-1,150	-14.2%	246
Simpson St  	10,279	9,372	9,045	10,310	10,690	9,234	-1,456	-13.6%	186
St Lawrence Av 	6,624	1,780	4,537	4,805	4,970	4,633	-337	-6.8%	315
Tremont Av  	9,896	9,987	10,412	11,386	12,001	11,209	-792	-6.6%	159
Van Cortlandt Park-242 St 	5,688	5,173	6,968	6,966	6,927	7,302	+375	+5.4%	232
Wakefield-241 St 	5,553	5,508	6,195	5,443	6,451	6,094	-357	-5.5%	272
West Farms Sq-East Tremont Av  	8,673	7,785	8,494	8,803	8,875	7,230	-1,645	-18.5%	234
Westchester Sq-East Tremont Av 	4,949	5,557	5,512	5,674	5,619	5,464	-155	-2.8%	287
Whitlock Av 	536	2,422	1,857	1,933	2,002	1,864	-138	-6.9%	393
Woodlawn 	8,589	9,240	8,577	8,125	7,686	8,724	+1,038	+13.5%	198
Zerega Av 	2,081	2,380	2,523	2,885	1,576	1,327	-249	-15.8%	406
Brooklyn									
15 St-Prospect Park  	6,219	4,529	6,358	6,658	6,651	7,103	+452	+6.8%	238
18 Av 	5,480	4,498	4,960	7,057	7,032	6,073	-959	-13.6%	273
18 Av 	4,193	4,347	4,328	4,398	4,465	4,663	+198	+4.4%	314
18 Av 	7,151	8,144	8,083	6,296	6,865	6,996	+131	+1.9%	245
20 Av 	4,689	4,197	4,287	5,658	5,621	5,252	-369	-6.6%	295
20 Av 	3,702	3,682	4,060	4,026	3,946	3,701	-245	-6.2%	348
25 Av 	4,186	3,586	3,530	4,536	5,053	4,827	-226	-4.5%	306
25 St 	4,384	4,597	4,430	4,500	4,895	4,434	-461	-9.4%	322
36 St   	13,595	14,140	14,459	13,945	14,553	16,290	+1,737	+11.9%	99
4 Av   / 9 St 	14,257	15,860	17,155	15,869	15,711	15,860	+149	+0.9%	104
45 St 	8,903	9,108	8,898	8,689	8,938	8,620	-318	-3.6%	201
50 St 	2,623	2,373	2,648	3,233	3,102	2,672	-430	-13.9%	378




















































53 St 	8,804	8,957	8,897	8,842	9,007	8,678	-329	-3.7%	199
55 St 	1,525	1,460	1,445	1,824	1,767	1,525	-242	-13.7%	403
59 St  	15,083	14,213	14,029	14,372	14,966	15,344	+378	+2.5%	112
7 Av  	11,485	9,430	8,739	9,483	9,492	9,731	+239	+2.5%	179
7 Av  	10,928	12,705	12,271	14,456	14,246	13,202	-1,044	-7.3%	135
71 St 	3,986	2,895	3,398	5,314	5,271	4,808	-463	-8.8%	307
77 St 	4,336	4,630	5,040	5,208	5,509	5,448	-61	-1.1%	289
79 St 	4,891	4,075	4,500	6,358	6,504	5,856	-648	-10.0%	282
8 Av 	15,854	14,903	16,292	16,484	17,434	15,960	-1,474	-8.5%	102
86 St 	2,973	3,017	3,159	2,934	3,090	3,023	-67	-2.2%	366
86 St 	10,613	11,655	12,582	12,819	13,178	12,889	-289	-2.2%	143
9 Av 	6,250	4,906	5,531	7,383	7,466	6,372	-1,094	-14.7%	258
Alabama Av 	2,468	2,818	2,844	2,687	2,948	3,163	+215	+7.3%	360
Atlantic Av-Barclays Ctr         	40,722	42,885	47,970	54,754	55,601	54,221	-1,380	-2.5%	18
Atlantic Av 	1,299	1,124	1,326	1,474	1,752	1,267	-485	-27.7%	409
Avenue H 	2,016	1,522	2,632	2,669	2,584	2,506	-78	-3.0%	382
Avenue I 	2,108	2,100	2,046	2,146	2,236	1,874	-362	-16.2%	392
Avenue J 	6,220	6,234	5,679	5,994	5,528	5,782	+254	+4.6%	283
Avenue M 	3,163	3,032	4,030	4,429	4,111	4,345	+234	+5.7%	325
Avenue N 	2,841	3,124	2,983	3,202	3,282	2,888	-394	-12.0%	370
Avenue P 	2,729	2,768	2,703	2,899	2,909	2,628	-281	-9.7%	380
Avenue U 	2,377	2,407	2,408	2,429	2,483	1,715	-768	-30.9%	397
Avenue U 	5,125	5,132	5,533	4,745	4,915	4,767	-148	-3.0%	308
Avenue U 	5,024	7,398	7,233	8,015	7,500	8,322	+822	+11.0%	207
Avenue X 	2,442	2,598	2,589	2,783	2,999	1,817	-1,182	-39.4%	394
Bay 50 St 	2,546	2,333	2,168	2,492	2,784	2,575	-209	-7.5%	381
Bay Pkwy 	7,037	6,154	6,444	8,927	9,097	8,350	-747	-8.2%	206
Bay Pkwy 	1,369	1,465	1,518	1,578	1,690	1,476	-214	-12.7%	405
Bay Pkwy 	8,315	8,443	9,107	8,457	8,808	8,609	-199	-2.3%	202
Bay Ridge Av 	7,615	8,183	8,618	8,590	8,967	9,001	+34	+0.4%	192
Bay Ridge-95 St 	4,852	5,227	5,700	5,692	5,837	5,730	-107	-1.8%	284
Bedford Av 	38,038	37,721	43,891	49,553	54,863	45,740	-9,123	-16.6%	21
Bedford-Nostrand Aves 	6,597	7,397	8,239	9,008	9,798	10,057	+259	+2.6%	172
Bergen St  	3,964	4,154	5,126	4,825	4,381	4,384	+3	+0.1%	323
Bergen St  	11,129	11,969	12,573	13,031	14,118	14,243	+125	+0.9%	124
Beverley Rd 	3,584	3,453	3,198	2,561	2,787	2,967	+180	+6.5%	369
Beverly Rd  	3,976	4,047	4,061	4,569	4,176	4,699	+523	+12.5%	310
Brighton Beach  	13,301	12,484	12,461	12,912	12,524	13,763	+1,239	+9.9%	129
Broadway 	2,226	3,430	3,737	3,905	4,261	5,368	+1,107	+26.0%	293
Broadway Junction     	11,439	12,382	12,206	12,707	12,553	14,361	+1,808	+14.4%	121
Bushwick Av-Aberdeen St 	1,492	1,266	1,533	1,945	2,477	2,198	-279	-11.3%	387
Canarsie-Rockaway Pkwy 	11,437	11,142	12,063	12,617	13,478	10,709	-2,769	-20.5%	163
Carroll St  	8,877	10,628	12,155	11,838	11,587	11,821	+234	+2.0%	152
Central Av 	1,982	2,805	2,387	1,082	2,472	3,596	+1,124	+45.5%	353
Chauncey St  	3,438	3,853	3,751	3,323	3,345	4,231	+886	+26.5%	332


Church Av 	9,565	9,791	9,543	10,381	9,375	10,219	+844	+9.0%	169
Church Av 	16,647	16,205	17,733	20,399	18,797	21,472	+2,675	+14.2%	67
Church Av 	10,332	11,251	10,593	11,927	12,224	12,511	+287	+2.3%	147
Clark St 	6,168	6,134	7,615	8,326	8,599	9,018	+419	+4.9%	191
Classon Av 	3,787	4,597	5,178	5,308	5,606	6,265	+659	+11.8%	264
Cleveland St 	3,429	3,724	3,856	3,699	4,104	4,119	+15	+0.4%	334
Clinton-Washington Aves 	6,126	6,939	7,056	7,642	6,753	7,011	+258	+3.8%	244
Clinton-Washington Aves 	4,861	5,790	6,301	6,097	6,170	6,501	+331	+5.4%	255
Coney Island-Stillwell Av 	24,780	22,652	23,981	23,726	26,733	27,415	+682	+2.6%	45
Cortelyou Rd 	7,522	7,409	7,241	6,294	6,328	6,892	+564	+8.9%	248
Court St  /Borough Hall 	27,388	27,191	27,299	28,081	28,947	28,593	-354	-1.2%	39
Crescent St 	5,637	6,065	6,335	5,804	6,020	6,122	+102	+1.7%	270
Crown Heights-Utica Av 	27,428	27,187	28,918	26,704	27,343	33,065	+5,722	+20.9%	33
Cypress Hills 	1,148	1,297	1,148	1,236	1,517	1,503	-14	-0.9%	404
DeKalb Av 	14,501	14,066	14,327	15,046	16,016	15,096	-920	-5.7%	116
DeKalb Av 	12,591	11,531	13,534	13,823	16,197	15,430	-767	-4.7%	110
Ditmas Av 	4,327	4,265	4,260	4,813	4,728	3,113	-1,615	-34.2%	363
East 105 St 	3,069	3,022	3,256	3,466	3,679	3,041	-638	-17.3%	364
Eastern Pkwy-Brooklyn Museum 	6,823	6,398	7,038	7,794	7,835	7,943	+108	+1.4%	218
Euclid Av 	9,545	10,104	10,455	12,329	11,016	12,954	+1,938	+17.6%	139
Flatbush Av-Brooklyn College 	16,513	16,775	16,452	17,982	16,274	17,805	+1,531	+9.4%	89
Flushing Av 	1,135	1,810	2,091	2,256	2,529	2,716	+187	+7.4%	375
Flushing Av 	9,359	9,773	9,803	9,788	9,012	10,573	+1,561	+17.3%	165
Fort Hamilton Pkwy 	3,489	3,206	3,145	4,101	4,258	3,832	-426	-10.0%	342
Fort Hamilton Pkwy 	4,500	3,809	4,843	5,153	5,345	5,908	+563	+10.5%	279
Fort Hamilton Pkwy 	7,114	6,942	7,419	7,454	7,885	7,072	-813	-10.3%	241
Franklin Av  /Botanic Garden 	15,404	17,405	19,949	20,269	24,479	19,326	-5,153	-21.1%	77
Franklin Av 	7,397	7,998	8,279	8,478	8,633	8,996	+363	+4.2%	193
Fulton St 	3,765	4,472	5,363	5,702	6,274	7,089	+815	+13.0%	240
Gates Av 	6,764	7,362	7,464	6,685	7,100	8,053	+953	+13.4%	216
Graham Av 	11,615	10,308	11,215	11,089	12,774	11,396	-1,378	-10.8%	156
Grand Army Plaza 	7,335	7,555	8,908	9,159	8,638	8,420	-218	-2.5%	205
Grand St 	6,359	5,765	6,449	6,672	7,787	7,030	-757	-9.7%	243
Grant Av 	6,568	6,876	6,929	6,593	7,169	6,901	-268	-3.7%	247
Greenpoint Av 	5,263	8,126	8,545	7,076	8,050	10,364	+2,314	+28.7%	168
Halsey St 	6,572	7,004	7,075	6,683	7,284	8,262	+978	+13.4%	208
Halsey St 	7,046	6,237	7,458	8,382	9,661	8,087	-1,574	-16.3%	214
Hewes St 	3,074	3,335	3,528	3,627	3,222	4,042	+820	+25.5%	336
High St 	6,887	7,735	8,106	9,518	11,042	8,840	-2,202	-19.9%	195
Hoyt St 	4,513	4,835	5,562	6,272	6,708	7,043	+335	+5.0%	242
Hoyt-Schermerhorn Sts 	8,251	9,136	9,428	9,754	9,182	9,961	+779	+8.5%	174
Jay St-MetroTech 	25,656	27,794	29,899	29,107	30,650	31,485	+835	+2.7%	35
Jefferson St 	6,713	6,373	7,613	8,282	10,724	10,807	+83	+0.8%	162
Junius St 	2,295	2,403	1,948	2,337	2,293	2,747	+454	+19.8%	374
Kings Hwy 	16,422	15,176	15,484	16,687	15,539	17,206	+1,667	+10.7%	94
Kings Hwy 	3,423	3,653	3,563	3,706	3,967	4,694	+727	+18.3%	312










































Kings Hwy 	5,962	5,774	6,212	5,818	5,945	5,696	-249	-4.2%	285
Kingston Av 	5,069	5,271	5,052	5,126	5,189	5,430	+241	+4.6%	290
Kingston-Throop Aves 	5,914	6,444	6,750	7,120	6,701	7,536	+835	+12.5%	223
Knickerbocker Av 	2,844	4,215	2,115	2,598	3,274	4,468	+1,194	+36.5%	320
Kosciuszko St 	5,532	5,845	6,072	5,546	5,663	6,200	+537	+9.5%	267
Lafayette Av 	6,429	6,947	7,164	7,577	7,002	7,329	+327	+4.7%	230
Liberty Av 	2,554	2,490	2,536	2,449	2,488	2,773	+285	+11.5%	373
Livonia Av 	2,714	2,698	3,198	3,288	3,715	3,039	-676	-18.2%	365
Lorimer St  	5,355	5,748	5,463	5,503	4,933	5,920	+987	+20.0%	278
Lorimer St  /Metropolitan Av 	22,217	22,934	24,022	27,339	25,444	25,640	+196	+0.8%	53
Marcy Av   	11,642	13,629	12,181	12,353	13,774	15,165	+1,391	+10.1%	115
Montrose Av 	8,081	7,183	8,430	8,525	10,343	10,039	-304	-2.9%	173
Morgan Av 	8,832	8,395	10,151	10,289	12,074	11,294	-780	-6.5%	157
Myrtle Av   	12,925	12,921	13,372	14,546	13,088	14,285	+1,197	+9.1%	123
Myrtle-Willoughby Aves 	3,071	4,808	5,353	5,968	6,669	7,382	+713	+10.7%	228
Myrtle-Wyckoff Aves  	22,313	20,554	23,285	24,951	27,345	27,639	+294	+1.1%	44
Nassau Av 	4,760	7,724	8,344	9,304	9,747	11,249	+1,502	+15.4%	158
Neck Rd 	2,305	3,599	3,460	3,922	3,758	4,290	+532	+14.2%	329
Neptune Av 	1,446	1,492	1,440	1,434	1,485	1,282	-203	-13.7%	408
Nevins St    	10,575	10,239	10,022	10,342	10,877	9,902	-975	-9.0%	175
New Lots Av 	6,403	6,810	5,436	6,510	6,407	6,055	-352	-5.5%	275
New Lots Av 	4,066	4,075	4,744	5,145	5,651	4,697	-954	-16.9%	311
New Utrecht Av  /62 St 	7,044	7,696	8,504	6,243	6,881	8,226	+1,345	+19.5%	209
Newkirk Av  	7,180	7,131	6,854	7,661	7,145	7,853	+708	+9.9%	220
Newkirk Plaza  	9,643	9,910	10,004	11,613	10,490	12,210	+1,720	+16.4%	149
Norwood Av  	3,590	3,848	3,957	3,754	4,167	4,249	+82	+2.0%	331
Nostrand Av 	4,971	5,293	5,192	4,942	4,925	5,241	+316	+6.4%	296
Nostrand Av  	17,816	20,432	21,437	22,420	19,979	22,586	+2,607	+13.0%	63
Ocean Pkwy 	3,690	3,500	3,542	3,465	3,167	3,751	+584	+18.4%	344
Park Pl 	2,465	2,445	2,397	2,148	1,958	2,072	+114	+5.8%	389
Parkside Av 	7,607	7,245	6,891	5,426	6,381	6,387	+6	+0.1%	257
Pennsylvania Av 	5,948	6,085	4,783	5,577	5,303	5,902	+599	+11.3%	280
President St  	3,232	3,239	3,395	3,745	3,255	3,520	+265	+8.1%	354
Prospect Av 	6,192	6,449	6,018	5,806	5,792	5,240	-552	-9.5%	297
Prospect Park   	12,943	11,787	11,561	12,864	15,404	14,105	-1,299	-8.4%	126
Ralph Av 	5,407	5,750	6,042	6,391	6,719	7,162	+443	+6.6%	236
Rockaway Av 	5,969	6,228	4,906	5,802	5,536	1,777	-3,759	-67.9%	395
Rockaway Av 	4,992	5,246	5,512	5,616	5,680	6,136	+456	+8.0%	269
Saratoga Av 	5,305	5,583	4,525	5,451	5,137	6,568	+1,431	+27.9%	253
Sheepshead Bay  	12,344	11,217	11,495	11,712	11,092	11,984	+892	+8.0%	150
Shepherd Av 	3,194	3,241	3,405	3,408	3,586	3,669	+83	+2.3%	352
Smith-9 Sts  	5,263	2,068	0	3,664	6,001	6,299	+298	+5.0%	261
Sterling St  	5,720	5,913	5,932	6,567	5,705	6,267	+562	+9.9%	263
Sutter Av 	4,527	4,299	4,989	5,279	5,625	4,488	-1,137	-20.2%	319
Sutter Av-Rutland Rd 	7,605	7,952	6,469	7,764	7,490	6,748	-742	-9.9%	250
Union St 	7,670	8,361	7,627	7,321	7,992	7,252	-740	-9.3%	233

Utica Av 	14,866	16,306	17,320	18,127	18,822	19,583	+761	+4.0%	75
Van Siclen Av 	3,305	3,529	2,834	3,388	3,159	967	-2,192	-69.4%	415
Van Siclen Av 	3,141	3,232	3,307	3,351	3,488	3,718	+230	+6.6%	347
Van Siclen Av 	2,984	3,382	3,393	3,265	3,562	3,681	+119	+3.3%	350
West 8 St-New York Aquarium 	3,889	3,251	3,427	3,077	2,967	3,138	+171	+5.8%	361
Wilson Av 	4,074	3,551	4,064	4,745	5,689	5,011	-678	-11.9%	303
Winthrop St 	5,146	5,311	5,287	6,064	5,481	5,868	+387	+7.1%	281
York St 	6,591	6,794	7,260	8,672	8,783	9,691	+908	+10.3%	180
Manhattan									
1 Av 	28,914	26,919	30,928	32,724	35,580	30,185	-5,395	-15.2%	37
103 St 	15,798	17,071	17,810	18,130	14,644	15,829	+1,185	+8.1%	105
103 St 	17,051	16,972	16,997	16,793	17,608	13,014	-4,594	-26.1%	137
103 St 	6,212	5,410	5,599	5,799	5,947	5,458	-489	-8.2%	288
110 St 	13,986	14,111	13,944	13,682	14,381	14,497	+116	+0.8%	119
116 St 	11,325	13,715	14,810	14,410	15,500	15,487	-13	-0.1%	109
116 St 	20,475	21,024	20,749	20,263	20,611	19,593	-1,018	-4.9%	74
116 St 	7,521	7,051	7,647	8,172	8,287	7,514	-773	-9.3%	225
116 St-Columbia University 	13,987	15,481	16,047	16,166	13,256	13,547	+291	+2.2%	131
125 St 	9,423	9,985	10,889	11,257	9,469	9,482	+13	+0.1%	182
125 St 	14,350	17,393	18,686	18,547	20,142	19,311	-831	-4.1%	78
125 St 	31,536	30,832	31,873	33,091	34,840	34,541	-299	-0.9%	30
125 St 	32,174	33,401	34,011	35,998	38,766	39,729	+963	+2.5%	25
135 St 	13,268	16,289	17,351	17,070	18,837	17,916	-921	-4.9%	87
135 St 	5,015	4,985	5,165	5,516	5,529	5,036	-493	-8.9%	302
137 St-City College 	15,341	15,799	16,874	18,805	14,213	16,107	+1,894	+13.3%	101
14 St 	45,247	47,685	51,356	55,956	58,298	59,900	+1,602	+2.7%	15
14 St 	56,113	56,932	58,546	60,933	64,712	61,431	-3,281	-5.1%	13
14 St-Uniq Sq 	142,748	143,239	140,855	144,163	144,539	143,123	-1,416	-1.0%	2
145 St 	13,077	13,300	14,616	13,589	14,487	13,951	-536	-3.7%	127
145 St 	2,580	3,413	3,594	3,685	3,495	3,738	+243	+7.0%	345
145 St 	26,068	27,122	27,736	29,522	31,573	31,882	+309	+1.0%	34
155 St 	4,874	4,979	4,906	5,014	4,998	5,059	+61	+1.2%	301
155 St 	2,853	3,112	3,212	3,277	3,563	3,326	-237	-6.7%	357
157 St 	13,108	13,380	14,552	13,471	13,190	13,403	+213	+1.6%	133
163 St-Amsterdam Av 	4,796	4,845	4,881	5,100	5,553	5,302	-251	-4.5%	294
168 St 	24,663	25,915	24,960	27,877	28,757	26,334	-2,423	-8.4%	49
175 St 	12,985	14,622	14,568	13,982	13,877	15,221	+1,344	+9.7%	114
18 St 	7,658	7,753	7,867	7,818	7,883	8,145	+262	+3.3%	211
181 St 	12,292	9,742	13,682	13,652	14,173	13,860	-313	-2.2%	128
181 St 	11,633	12,852	12,549	12,103	12,667	14,129	+1,462	+11.5%	125
190 St 	5,066	5,996	5,974	5,798	5,531	6,230	+699	+12.6%	265
191 St 	7,603	6,654	9,138	9,028	9,380	9,434	+54	+0.6%	184
2 Av 	23,523	24,518	24,235	27,022	25,696	26,503	+807	+3.1%	48
207 St 	6,687	6,178	8,484	7,565	7,954	7,858	-96	-1.2%	219
215 St 	1,610	1,363	1,858	2,023	1,893	1,910	+17	+0.9%	390
23 St 	15,992	16,730	16,990	17,138	17,167	17,640	+473	+2.8%	91

23 St 	20,088	20,183	21,335	20,735	20,246	18,388	-1,858	-9.2%	82
23 St  	20,847	21,867	23,119	24,391	25,870	23,887	-1,983	-7.7%	61
23 St  	18,900	19,493	20,120	20,880	22,545	21,257	-1,288	-5.7%	69
23 St  	17,051	19,543	19,597	20,605	22,743	25,157	+2,414	+10.6%	55
28 St 	10,974	11,675	12,833	12,732	13,004	12,742	-262	-2.0%	145
28 St 	17,775	17,723	18,664	19,269	19,026	18,121	-905	-4.8%	85
28 St  	9,259	9,803	9,883	10,400	11,795	13,006	+1,211	+10.3%	138
3 Av 	9,385	8,445	10,073	10,761	11,875	10,481	-1,394	-11.7%	166
33 St 	24,751	24,125	25,926	26,004	26,363	24,782	-1,581	-6.0%	57
34 St-Herald Square       	128,763	127,682	125,297	128,250	134,816	132,961	-1,855	-1.4%	3
34 St-Hudson Yards 						3,183	+3,183		359
34 St-Penn Station   	83,359	82,935	87,177	87,791	92,317	88,770	-3,547	-3.8%	5
34 St-Penn Station   	71,387	73,738	76,888	80,788	86,057	83,698	-2,359	-2.7%	6
42 St-Bryant Pk     /5 Av 	33,567	35,576	35,250	36,169	37,872	38,673	+801	+2.1%	26
47-50 Sts-Rockefeller Center    	37,500	40,178	39,051	39,972	41,198	40,299	-899	-2.2%	24
49 St   	31,512	30,294	31,697	31,139	32,745	28,130	-4,615	-14.1%	41
5 Av-53 St  	7,228	7,897	10,344	12,815	13,416	13,438	+22	+0.2%	132
5 Av-59 St   	20,820	20,405	22,443	22,737	22,921	21,633	-1,288	-5.6%	65
50 St 	22,083	23,577	26,513	25,883	27,848	26,084	-1,764	-6.3%	51
50 St  	19,920	21,213	22,505	24,262	27,942	27,920	-22	-0.1%	43
57 St 	15,403	14,776	13,207	11,094	11,907	13,122	+1,215	+10.2%	136
57 St-7 Av   	31,281	30,018	31,343	32,616	33,579	34,519	+940	+2.8%	31
59 St-Columbus Circle     	71,809	74,713	76,520	80,476	84,152	82,220	-1,932	-2.3%	7
66 St-Lincoln Center 	23,141	25,773	28,259	27,722	29,160	28,054	-1,106	-3.8%	42
68 St-Hunter College 	23,909	24,888	25,112	22,699	24,694	21,588	-3,106	-12.6%	66
7 Av   	10,498	11,128	11,945	13,228	14,772	15,228	+456	+3.1%	113
72 St   	50,672	52,465	54,346	56,182	55,681	55,779	+98	+0.2%	16
72 St  	11,304	10,696	11,146	11,601	11,524	10,393	-1,131	-9.8%	167
77 St 	32,841	34,741	35,034	31,629	35,140	30,244	-4,896	-13.9%	36
79 St 	19,277	22,222	22,065	22,409	23,523	22,886	-637	-2.7%	62
8 St-New York University  	22,479	23,679	22,455	21,349	23,087	24,844	+1,757	+7.6%	56
81 St-Museum of Natural History  	16,794	16,543	17,404	18,407	18,592	18,041	-551	-3.0%	86
86 St 	20,182	22,870	23,823	23,929	25,221	24,588	-633	-2.5%	60
86 St   	67,545	67,526	70,146	74,891	74,502	76,054	+1,552	+2.1%	8
86 St  	9,536	9,290	9,680	10,117	10,321	9,597	-724	-7.0%	181
96 St   	48,168	46,337	48,008	50,175	57,611	54,984	-2,627	-4.6%	17
96 St 	21,020	22,037	21,960	20,498	22,217	21,115	-1,102	-5.0%	70
96 St  	8,010	7,877	8,283	8,883	9,061	8,183	-878	-9.7%	210
Astor Place 	21,114	20,420	21,020	22,486	22,557	19,413	-3,144	-13.9%	76
Bowery  	5,097	5,402	5,145	4,982	5,320	6,200	+880	+16.5%	267
Bowling Green  	19,271	16,990	17,227	23,531	25,472	20,356	-5,116	-20.1%	72
Broad St  	332	277	95	97	101	1,624	+1,523		401
Broadway-Lafayette St     /Bleecker St 	43,844	45,388	45,632	49,686	49,789	47,332	-2,457	-4.9%	20
Brooklyn Bridge-City Hall    /Chambers St  	25,987	26,995	26,025	25,612	27,091	24,778	-2,313	-8.5%	58
Canal St 	5,104	5,068	4,875	4,628	4,838	4,339	-499	-10.3%	326

Canal St 	14,544	15,297	15,441	16,622	17,158	16,478	-680	-4.0%	98
Canal St 	77,105	73,517	73,859	70,691	69,891	69,347	-544	-0.8%	11
Cathedral Pkwy-110 St 	16,125	18,005	18,710	18,818	15,081	15,655	+574	+3.8%	106
Cathedral Pkwy-110 St 	8,844	8,375	8,652	8,988	9,270	8,577	-693	-7.5%	203
Central Park North-110 St 	8,509	10,541	11,305	11,087	12,384	12,369	-15	-0.1%	148
Chambers St 	14,659	14,876	15,240	16,085	16,750	17,656	+906	+5.4%	90
Chambers St  /WTC  /Park Place 	34,757	36,074	36,362	37,769	34,977	41,206	+6,229	+17.8%	23
Christopher St-Sheridan Sq 	16,807	17,016	16,848	16,017	16,989	15,634	-1,355	-8.0%	107
City Hall 	5,468	6,577	4,819	2,167	892	4,077	+3,185	+357.1%	335
Cortlandt St 	0	0	0	0	0	0			
Cortlandt St 	5,081	8,028	8,372	3,626	2,365	9,733	+7,368	+311.5%	178
Delancey St  /Essex St 	26,722	28,903	28,830	31,807	32,364	34,843	+2,479	+7.7%	28
Dyckman St 	7,861	3,462	5,184	7,683	8,877	8,645	-232	-2.6%	200
Dyckman St 	7,773	9,753	9,142	8,140	8,366	9,296	+930	+11.1%	185
East Broadway 	13,593	13,851	13,734	15,077	16,041	17,418	+1,377	+8.6%	93
Franklin St 	4,549	4,718	4,279	4,093	4,656	4,617	-39	-0.8%	316
Fulton St 	36,149	35,143	40,109	42,662	44,299	48,634	+4,335	+9.8%	19
Grand Central-42 St 	95,946	97,284	99,936	105,452	108,091	109,137	+1,046	+1.0%	4
Grand St 	33,065	34,181	32,714	35,565	36,238	33,632	-2,606	-7.2%	32
Harlem-148 St 	2,826	3,670	3,786	3,777	3,745	4,157	+412	+11.0%	333
Houston St 	8,112	8,587	8,851	9,365	9,686	9,088	-598	-6.2%	190
Inwood-207 St 	12,380	15,361	11,333	11,856	12,130	12,944	+814	+6.7%	140
Lexington Av  /59 St 	64,849	67,744	69,374	74,118	72,247	71,184	-1,063	-1.5%	10
Lexington Av-53 St  /51 St 	38,040	40,172	42,957	45,260	46,802	45,716	-1,086	-2.3%	22
Lexington Av-63 St 	16,221	13,981	12,191	9,928	9,863	11,517	+1,654	+16.8%	154
Marble Hill-225 St 	6,336	4,845	6,846	6,079	6,879	6,343	-536	-7.8%	259
Prince St 	25,339	27,581	25,952	24,428	25,668	26,154	+486	+1.9%	50
Rector St 	5,285	6,852	9,776	9,328	11,503	6,098	-5,405	-47.0%	271
Rector St 	5,276	6,669	5,985	2,917	1,252	6,066	+4,814	+384.5%	274
Roosevelt Island 	10,621	8,135	7,571	6,123	6,200	7,100	+900	+14.5%	239
South Ferry  /Whitehall St 	25,871	28,410	26,929	17,996	22,932	25,555	+2,623	+11.4%	54
Spring St 	16,555	16,949	17,778	18,557	19,054	15,934	-3,120	-16.4%	103
Spring St 	8,179	9,562	10,489	9,874	10,639	9,150	-1,489	-14.0%	188
Times Sq-42 St  /42 St 	220,521	228,807	239,674	242,742	251,718	253,004	+1,286	+0.5%	1
Wall St 	8,760	9,611	11,514	12,562	12,869	13,262	+393	+3.1%	134
Wall St 	12,254	12,756	12,233	15,682	16,810	12,913	-3,897	-23.2%	141
West 4 St-Washington Sq 	52,758	54,015	54,177	58,299	60,412	60,441	+29	+0.0%	14
Queens									
103 St-Corona Plaza 	24,002	25,330	25,246	26,098	25,974	26,056	+82	+0.3%	52
104 St 	1,336	1,434	1,401	1,350	887	1,014	+127	+14.3%	414
104 St 	2,148	2,416	2,108	2,251	2,763	2,774	+11	+0.4%	372
111 St 	14,531	14,791	14,741	15,183	15,279	15,536	+257	+1.7%	108
111 St 	1,930	2,017	2,102	1,902	1,558	1,303	-255	-16.4%	407
111 St 	1,976	2,262	2,021	2,130	2,594	2,630	+36	+1.4%	379
121 St 	2,000	2,249	1,991	2,249	2,861	2,973	+112	+3.9%	368

169 St 	9,004	9,343	9,576	9,758	9,811	9,757	-54	-0.6%	177
21 St 	983	1,490	1,841	1,636	1,958	2,488	+530	+27.1%	385
21 St-Queensbridge 	9,605	9,202	8,532	7,288	7,510	8,754	+1,244	+16.6%	196
30 Av  	17,467	15,563	18,212	18,570	18,683	18,131	-552	-3.0%	84
33 St-Rawson St 	4,996	4,772	4,920	5,153	4,964	4,690	-274	-5.5%	313
36 Av  	8,899	7,743	9,088	9,308	9,385	9,180	-205	-2.2%	187
36 St  	2,085	2,525	2,454	2,269	2,525	2,499	-26	-1.0%	383
39 Av  	2,726	2,226	3,110	3,346	3,884	3,813	-71	-1.8%	343
40 St-Lowery St 	12,260	11,926	12,122	12,069	11,750	11,090	-660	-5.6%	160
46 St  	10,741	10,679	11,137	10,818	10,555	10,187	-368	-3.5%	170
46 St-Bliss St 	19,099	18,496	18,491	18,380	17,715	16,827	-888	-5.0%	97
52 St 	8,083	8,118	8,221	8,112	8,108	7,725	-383	-4.7%	222
63 Dr-Rego Park  	15,762	17,333	17,997	17,836	18,386	17,915	-471	-2.6%	88
65 St  	4,072	4,093	4,453	4,122	4,223	4,289	+66	+1.6%	330
67 Av  	7,507	7,744	7,702	7,467	7,743	7,778	+35	+0.5%	221
69 St 	7,618	7,061	7,107	6,901	6,941	6,557	-384	-5.5%	254
74-Bway  /Jackson Hts-Roosevelt Av    	68,745	68,607	69,688	71,930	73,919	73,373	-546	-0.7%	9
75 Av  	3,596	3,761	3,615	3,647	3,276	3,307	+31	+0.9%	358
75 St-Elderts Ln  	3,020	3,380	3,046	3,297	3,854	4,013	+159	+4.1%	338
80 St 	3,960	4,068	4,212	3,984	5,915	6,203	+288	+4.9%	266
82 St-Jackson Hts 	20,955	21,122	20,374	21,133	20,557	20,622	+65	+0.3%	71
85 St-Forest Pkwy 	3,151	3,605	3,279	3,500	4,207	4,297	+90	+2.1%	327
88 St 	2,130	2,275	2,257	2,128	1,599	2,316	+717	+44.8%	386
90 St-Elmhurst Av 	22,724	22,874	22,506	22,890	22,235	22,079	-156	-0.7%	64
Aqueduct Racetrack 	251	461	0	1,325	4,054	4,297	+243	+6.0%	327
Aqueduct-North Conduit Av 	681	2,229	5,067	3,627	1,308	1,185	-123	-9.4%	410
Astoria Blvd  	14,319	15,757	15,354	15,715	14,815	14,410	-405	-2.7%	120
Astoria-Ditmars Blvd  	18,325	18,568	19,077	19,697	19,227	19,057	-170	-0.9%	79
Beach 105 St  	182	271	325	229	297	374	+77	+25.9%	420
Beach 25 St 	902	1,235	1,163	674	1,479	1,753	+274	+18.5%	396
Beach 36 St 	756	621	696	443	921	1,056	+135	+14.7%	412
Beach 44 St 	394	631	496	284	612	698	+86	+14.1%	418
Beach 60 St 	2,136	1,777	1,954	1,286	2,702	2,977	+275	+10.2%	367
Beach 67 St-Arverne By The Sea 	1,439	2,026	1,947	1,323	2,642	3,371	+729	+27.6%	356
Beach 90 St  	1,981	2,412	1,563	1,401	1,646	1,609	-37	-2.2%	402
Beach 98 St  	1,646	741	874	474	1,011	1,025	+14	+1.4%	413
Briarwood-Van Wyck Blvd  	5,596	5,402	4,827	4,417	4,242	4,354	+112	+2.6%	324
Broad Channel  	213	211	171	84	191	234	+43	+22.5%	421
Broadway  	15,867	14,578	16,517	17,411	17,790	17,142	-648	-3.6%	96
Court Sq    	17,195	15,709	12,787	16,214	17,776	17,591	-185	-1.0%	92
Elmhurst Av  	15,579	17,039	17,262	16,028	16,519	16,279	-240	-1.5%	100
Far Rockaway-Mott Av 	3,310	3,953	3,639	2,355	5,030	5,569	+539	+10.7%	286
Flushing-Main St 	65,497	67,395	70,993	68,974	69,065	68,232	-833	-1.2%	12
Forest Av 	2,275	3,344	2,606	2,423	3,008	3,678	+670	+22.3%	351
Forest Hills-71 Av    	25,716	26,364	26,787	27,914	27,854	27,174	-680	-2.4%	46

Fresh Pond Rd 	3,232	4,349	3,739	3,188	4,273	5,103	+830	+19.4%	299
Grand Av-Newtown  	20,487	21,671	22,147	21,480	21,475	21,443	-32	-0.1%	68
Howard Beach-JFK Airport 	4,106	4,264	4,751	6,509	4,349	4,740	+391	+9.0%	309
Hunters Point Av 	1,795	1,888	1,442	1,542	1,738	2,150	+412	+23.7%	388
Jamaica Center-Parsons-Archer   	30,307	34,502	35,186	34,680	37,145	34,737	-2,408	-6.5%	29
Jamaica-179 St 	16,943	17,118	17,189	17,318	17,249	17,197	-52	-0.3%	95
Jamaica-Van Wyck 	4,656	5,302	5,876	5,422	5,200	4,532	-668	-12.8%	318
Junction Blvd 	30,200	28,929	28,341	27,840	28,848	28,900	+52	+0.2%	38
Kew Gardens-Union Turnpike  	25,078	23,022	24,355	25,970	24,147	24,732	+585	+2.4%	59
Mets-Willets Point 	12,295	11,044	9,273	12,709	12,295	14,507	+2,212	+18.0%	118
Middle Village-Metropolitan Av 	2,783	3,864	3,268	2,900	3,733	4,030	+297	+8.0%	337
Northern Blvd  	7,480	7,255	7,587	7,285	7,304	7,178	-126	-1.7%	235
Ozone Park-Lefferts Blvd 	6,511	7,036	6,976	6,568	5,764	4,545	-1,219	-21.1%	317
Parsons Blvd 	6,841	6,476	6,740	7,174	7,096	7,420	+324	+4.6%	227
Queens Plaza   	5,246	5,580	6,051	7,189	7,987	8,111	+124	+1.6%	213
Queensboro Plaza   	10,074	11,545	12,254	13,610	15,734	14,352	-1,382	-8.8%	122
Rockaway Blvd 	7,179	7,289	7,989	7,903	7,630	5,142	-2,488	-32.6%	298
Rockaway Park-Beach 116 St  	1,085	1,262	1,143	703	1,053	1,137	+84	+8.0%	411
Seneca Av 	1,812	2,580	1,851	1,653	1,957	2,712	+755	+38.6%	376
Steinway St  	18,267	20,633	20,193	19,118	18,764	18,200	-564	-3.0%	83
Sutphin Blvd 	5,366	5,100	5,086	5,397	4,502	4,959	+457	+10.2%	304
Sutphin Blvd-Archer Av-JFK Airport   	21,309	24,498	25,388	26,184	28,862	28,383	-479	-1.7%	40
Vernon Blvd-Jackson Av 	10,371	9,441	8,612	9,491	10,347	12,582	+2,235	+21.6%	146
Woodhaven Blvd  	3,667	4,227	3,835	4,255	5,226	5,388	+162	+3.1%	292
Woodhaven Blvd  	27,994	28,011	27,847	27,194	27,105	26,745	-360	-1.3%	47
Woodside-61 St 	21,032	20,841	20,030	20,432	19,669	20,127	+458	+2.3%	73
Brooklyn	1,182,286	1,207,135	1,259,307	1,324,868	1,367,012	1,374,097	+7,085	+0.5%	
Bronx	477,163	483,278	504,897	508,041	522,852	510,469	-12,383	-2.4%	
Manhattan	2,895,079	2,970,547	3,054,361	3,120,889	3,222,605	3,187,296	-35,309	-1.1%	
Queens	817,487	836,956	844,804	852,717	873,260	871,293	-1,967	-0.2%	
Systemwide Adjustment	-5,649	-866	-6	2	176	-6	-182		
System Total	5,366,366	5,497,050	5,663,363	5,806,517	5,985,905	5,943,149	-42,756	-0.7%	

[Back to Top](#)