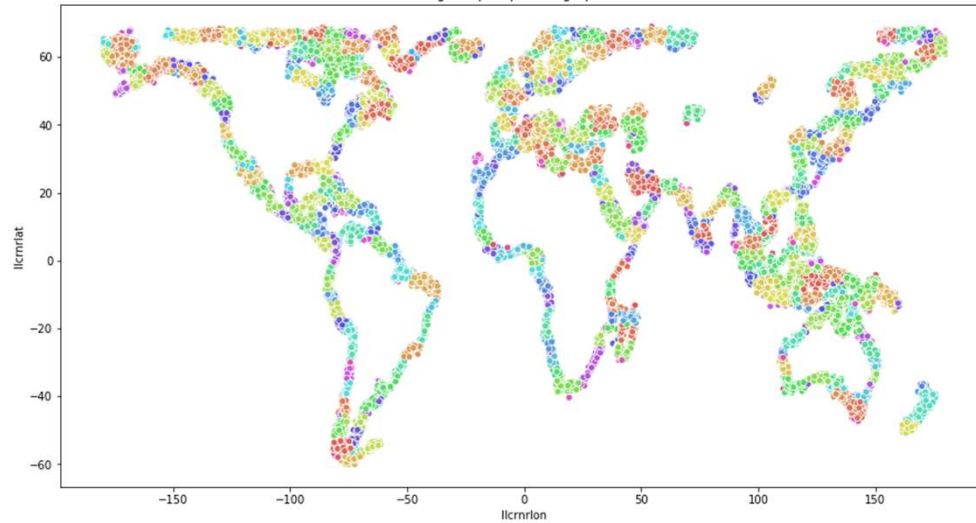
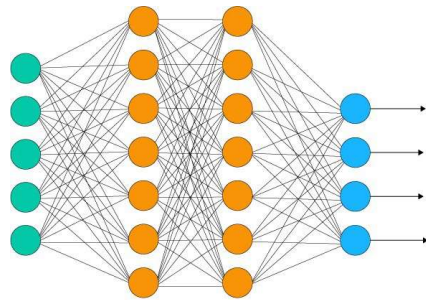
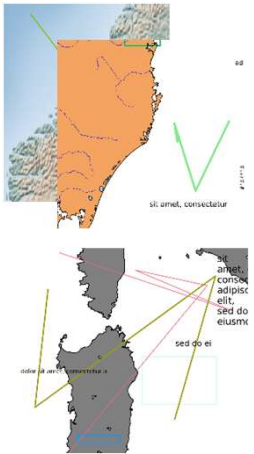


Classification problem:

Training samples per Geographic Zones

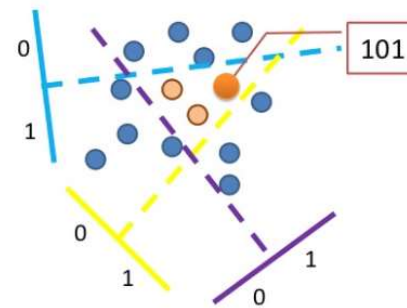


Training



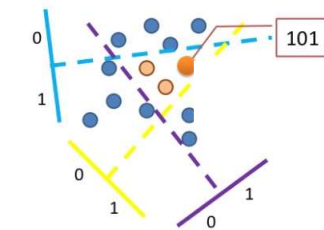
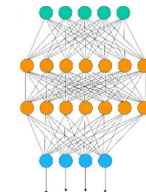
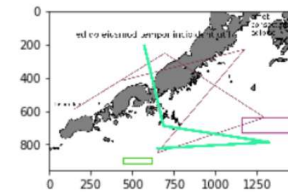
Pretrained Resnet18

512 features

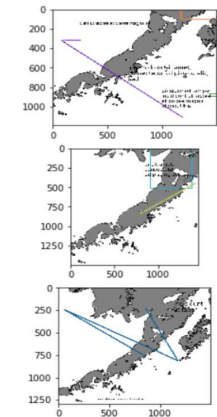
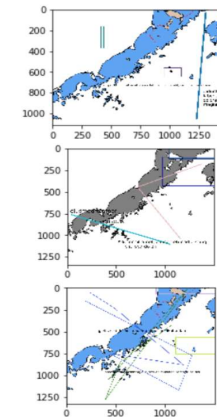


Binary Locality Sensitive Hashing

Inference



6 closest images:



=> Lat & long