

DIY Mapping

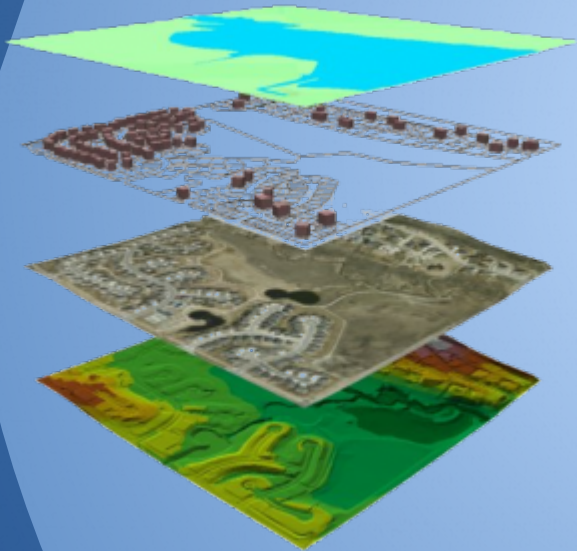
My story of getting into DIY mapping on
OpenStreetMap



@tallguy

Elliott Plack

Background



- I have always loved maps!
- Studied geography at Towson University
- Work at Baltimore County GIS



- I'm big into foursquare
 - Was the first Superuser 3
 - Got involved with a small community of superusers
- When foursquare switched to Mapbox superusers complained about the lack of detail
- I started mapping to help out

Wisp Merge

Merge Venues near Oakland, MD, US (6 remaining)

Would you like to use the [global merge tool](#)? Would you like to use the [country merge tool](#)?

Welcome to the Merge Venue tool! You should [click here to read the merge instructions](#).



Original venue

Checkins: **2,451** | Category: Ski Areas

Cleanup!

venue name	<input type="text" value="WISP Resort"/>		
address	<input type="text" value="296 Marsh Hill Rd"/>		
cross street	<input type="text" value="at Lake Pointe Dr"/>		
city, state, zip	<input type="text" value="McHenry"/>	<input type="text" value="MD"/>	<input type="text" value="21541"/>
phone, twitter	<input type="text" value="(301) 387-4911"/>	<input type="text" value="WispresortMD"/>	
website	<input type="text" value="http://www.wispresort.com"/>		
description	<input type="text"/>		

[google it!](#)

[venue manage history](#)



Possible duplicate

Checkins: 3 | Category: Fields

[← copy all](#)

[← TOP OF WISP MOUNTAIN](#)

[←](#)

[←](#)

[← Mc Henry, ← MD ← 21541](#)

[← ←](#)

[←](#)

[←](#)

[google it!](#)

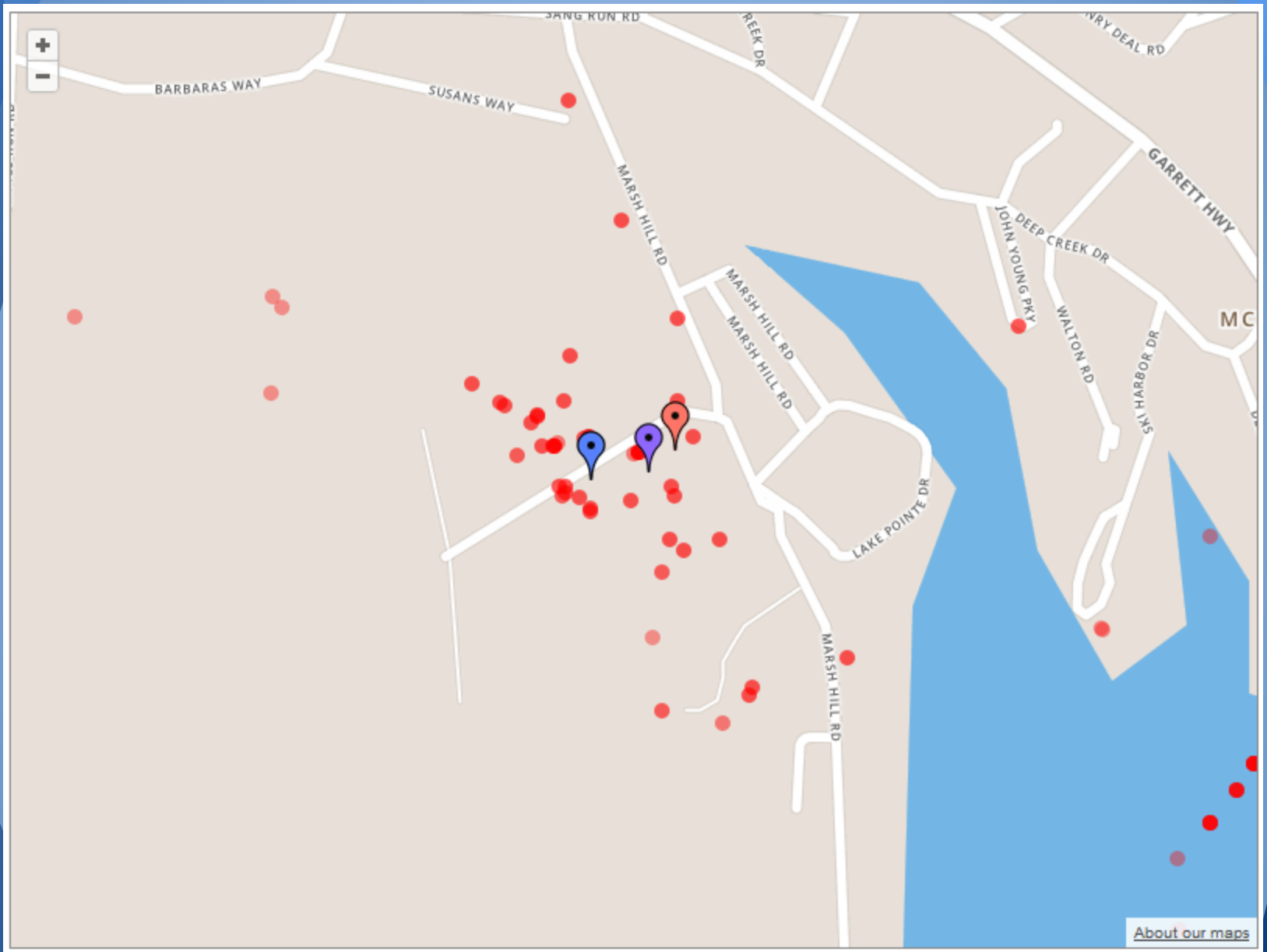
[venue manage history](#)

MERGE!

MERGE AND COMMENT

DON'T MERGE

SKIP



U Street Station Merge

Merge Venues near Washington D.C., D.C., US (210 remaining)

Would you like to use the [global merge tool](#)? Would you like to use the [country merge tool](#)?

Welcome to the Merge Venue tool! You should [click here to read the merge instructions](#).



Original venue

Checkins: **11,295** | Category: Subways

Cleanup!

venue name

address

cross street

city, state, zip ,

phone, twitter

website

description

[google it!](#)

[venue manage history](#)



Possible duplicate

Checkins: 111 | Category: Light Rails

[← copy all](#)

[← U Street-Cardozo Metro Station](#)

[←](#)

[←](#)

[← Washington, ← DC ← 20001](#)

[← ←](#)

[←](#)

[←](#)

[google it!](#)

[venue manage history](#)

[MERGE!](#)

[MERGE AND COMMENT](#)

[DON'T MERGE](#)

[SKIP](#)

Partnered up



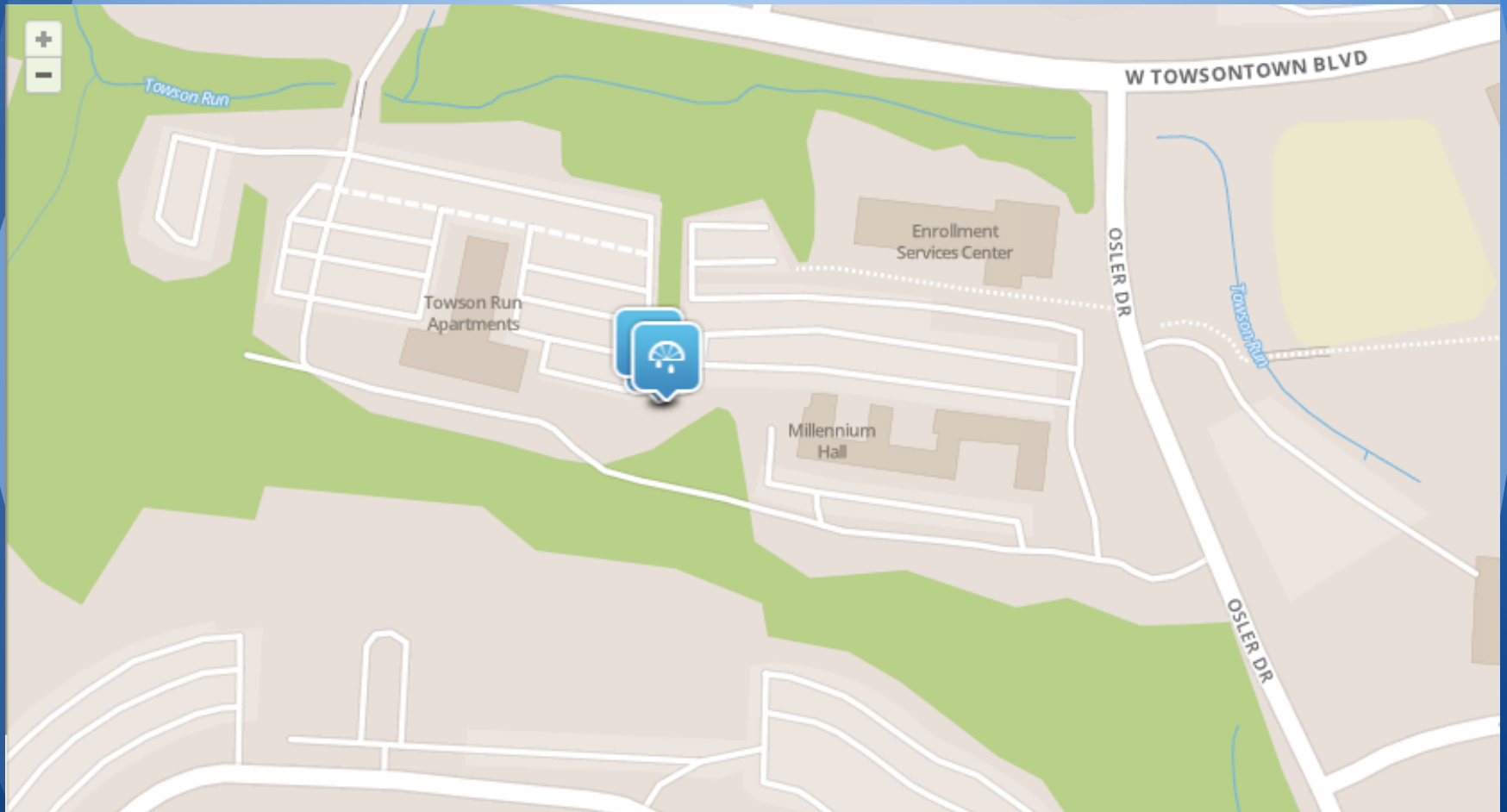
@



TOWSON
UNIVERSITY™

- Starting having meetups with a fellow geographer
- Tackled mapping out Towson U. campus, where we studied

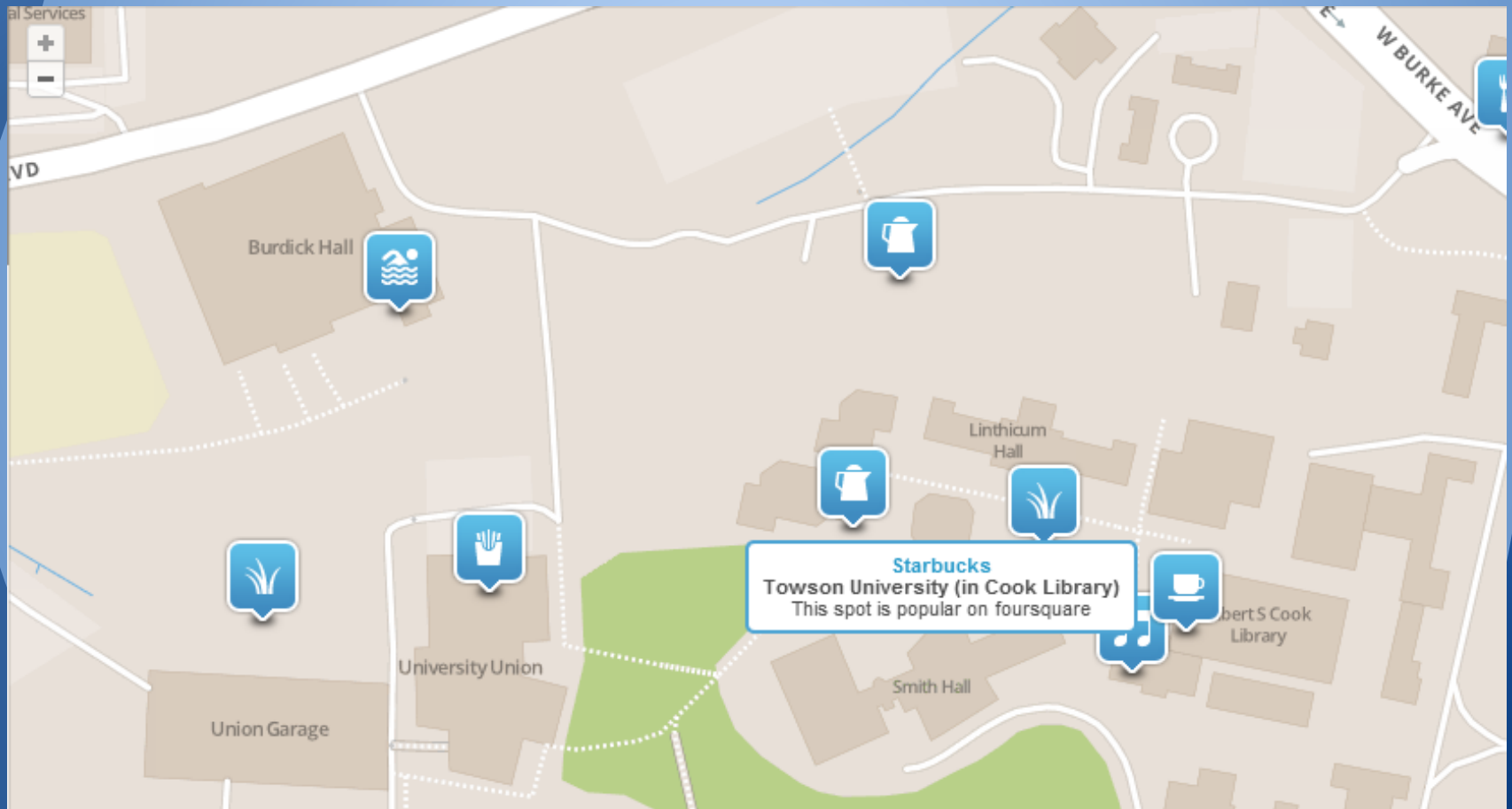
Before



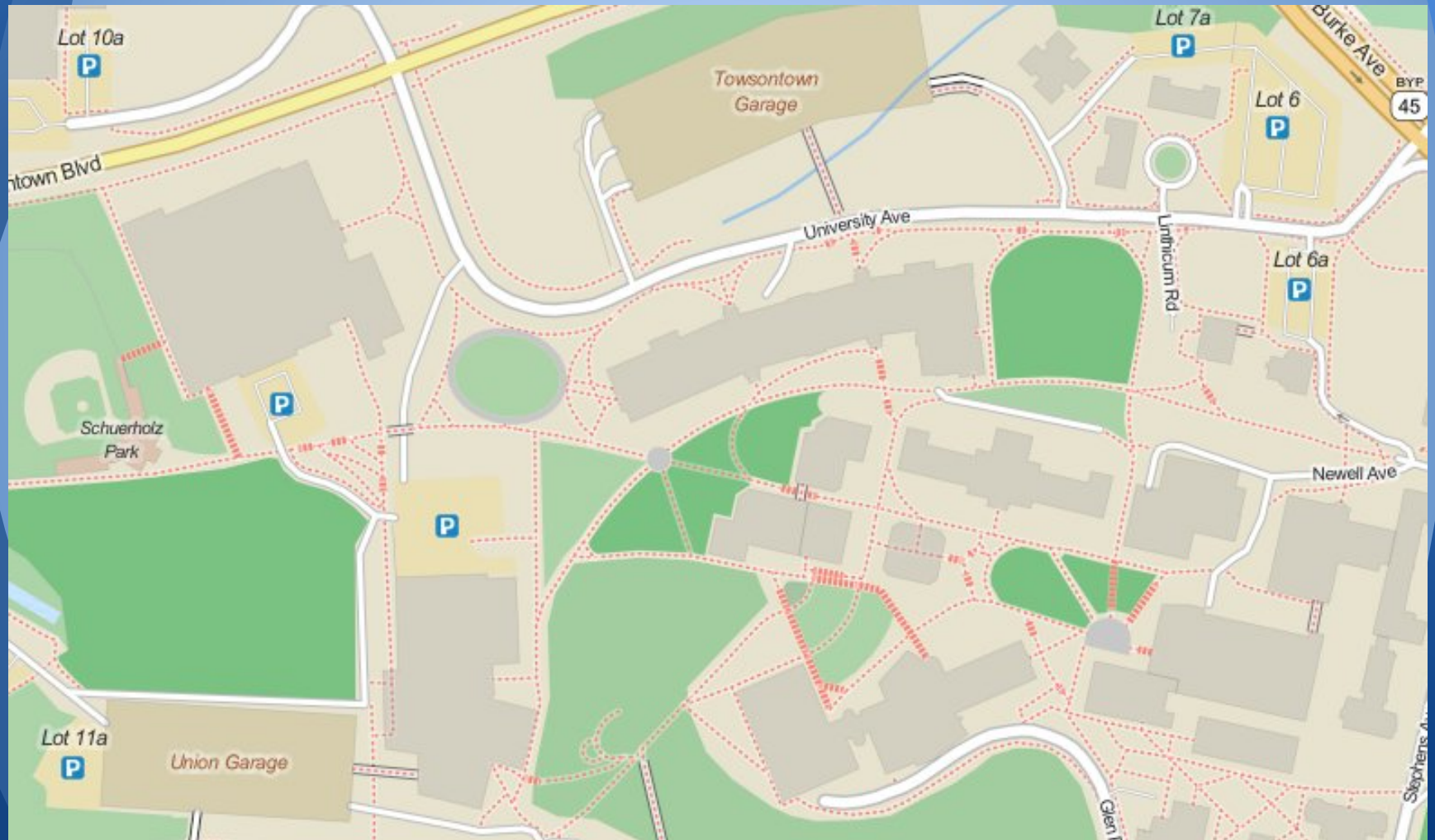
After



Before



After



Moving Forward


- Rarely a day goes by where I'm not mapping
- Adding road related changes that I come across at work
- Adding neighborhoods from plats
- Adding anything else
- Baltimore City data import

DIY Mapping by Elliott Plack

Follow me



ElliottPlack



@tallguy



tallguy