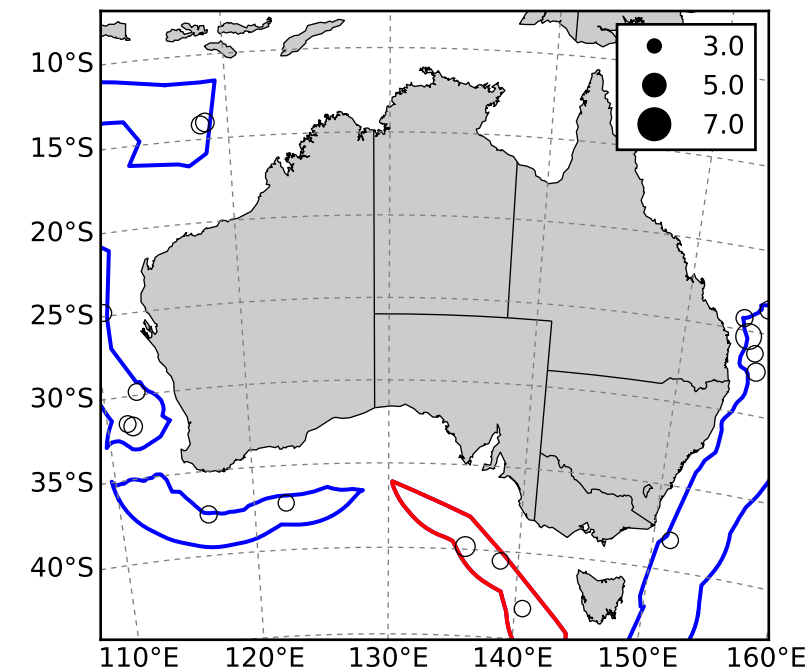
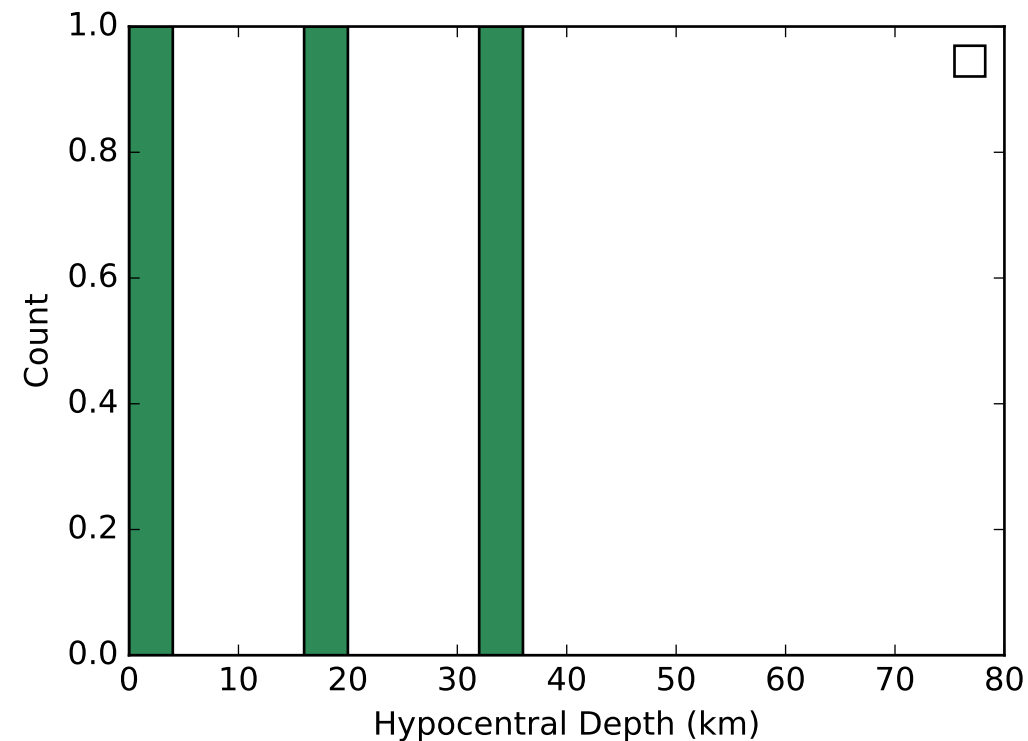
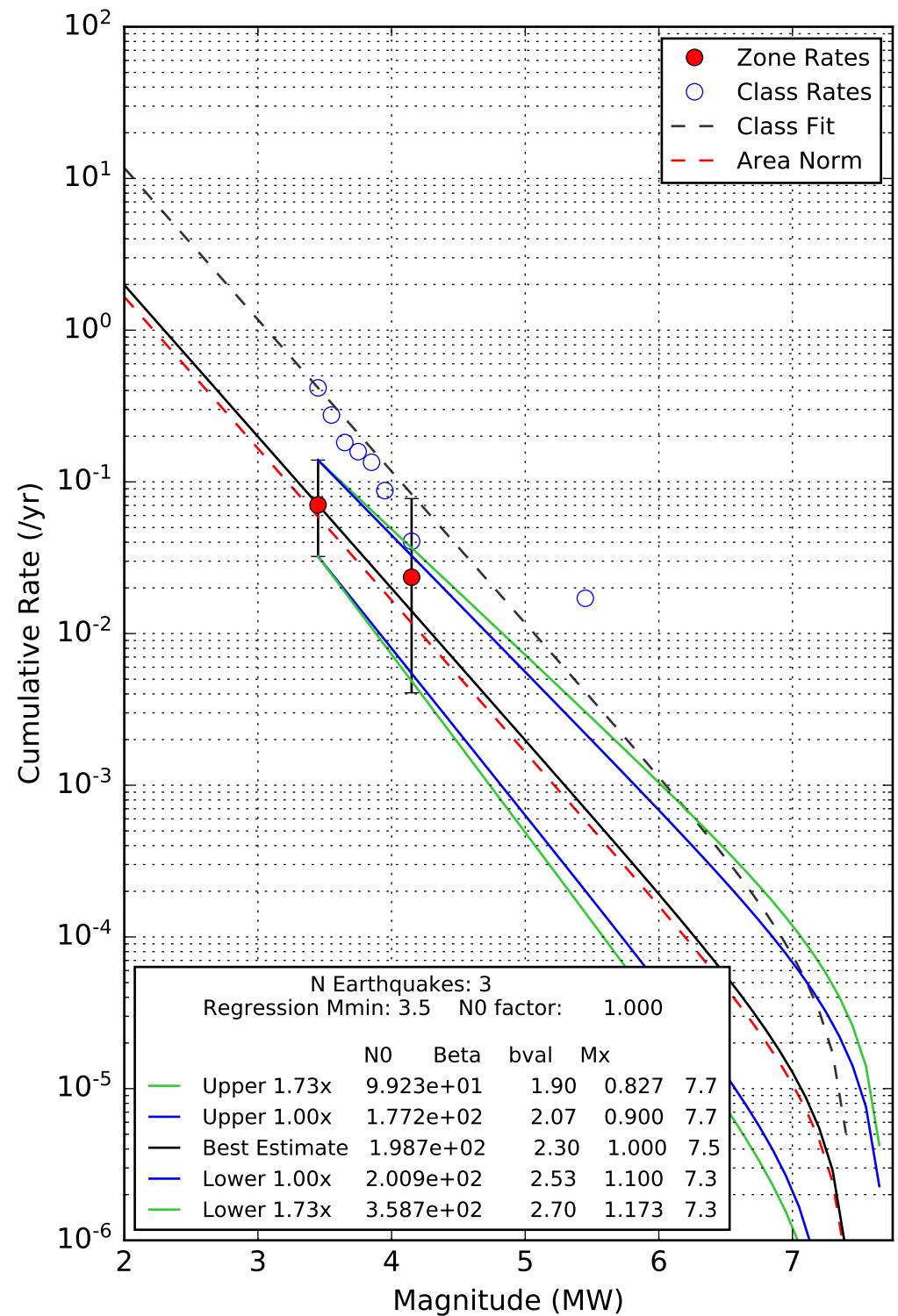
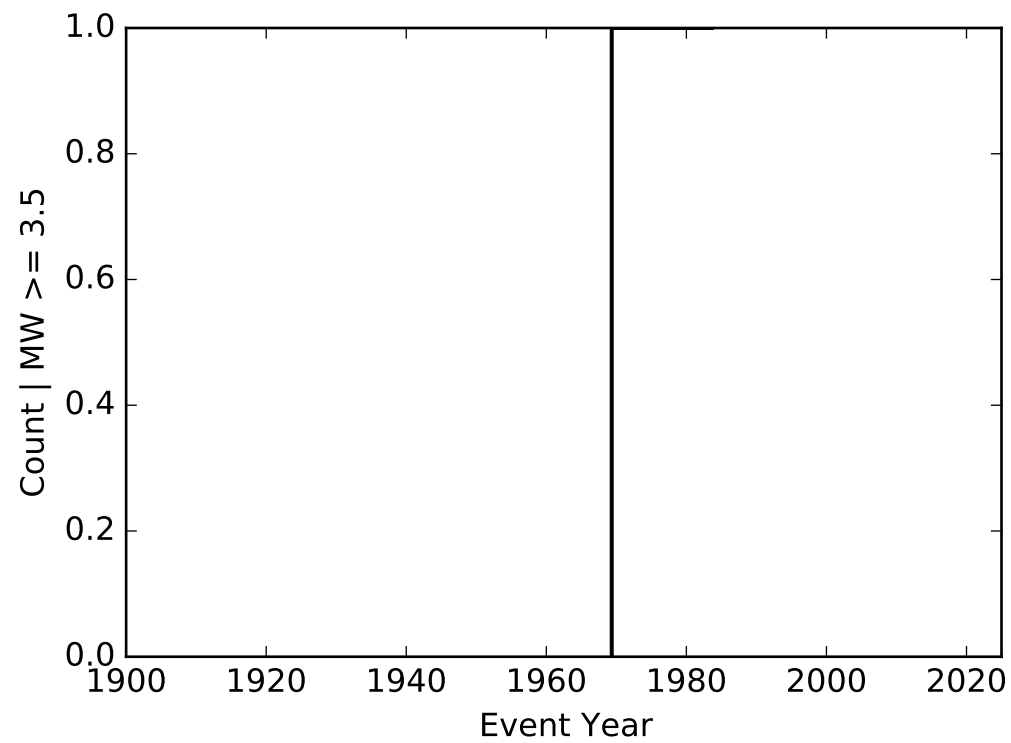
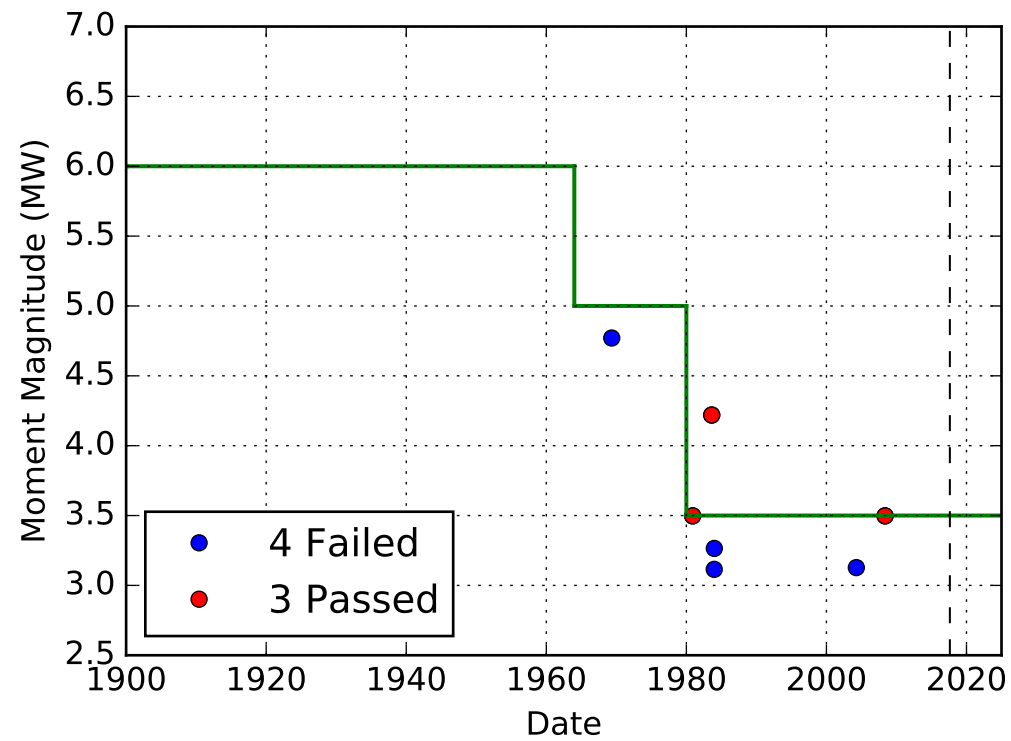
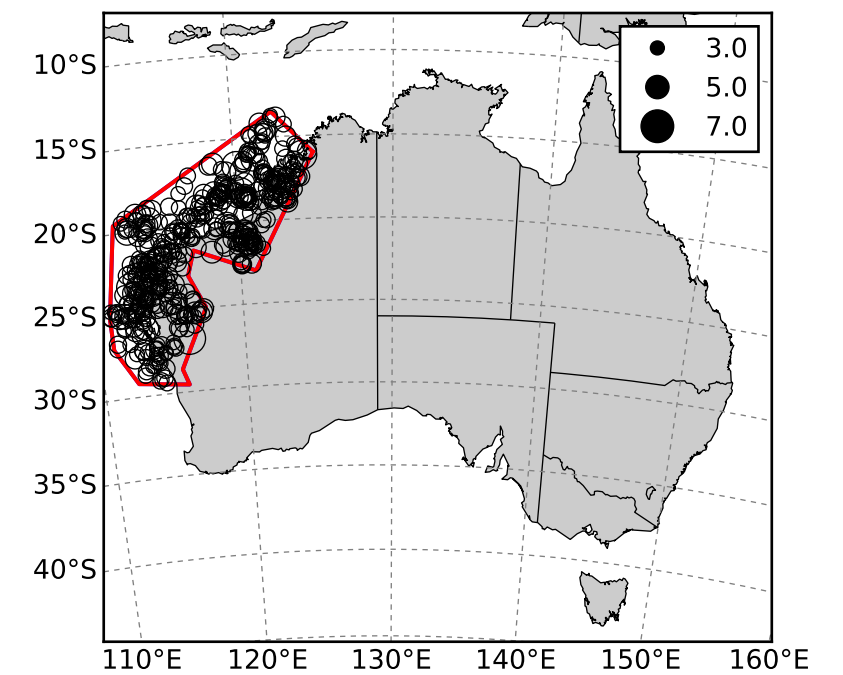
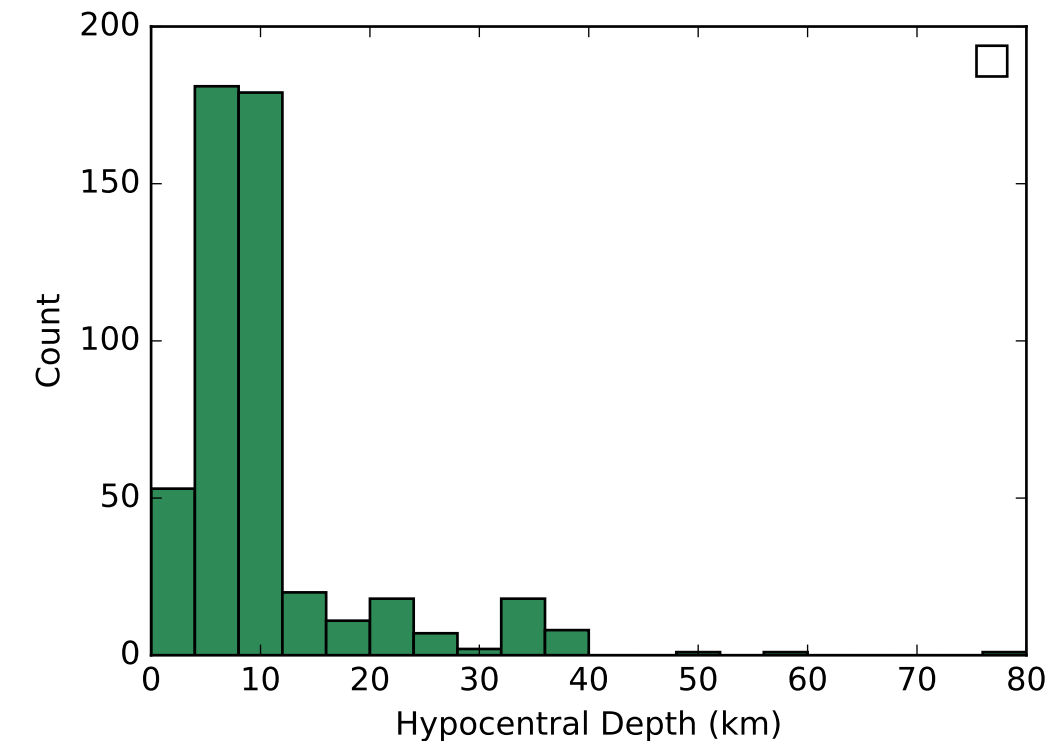
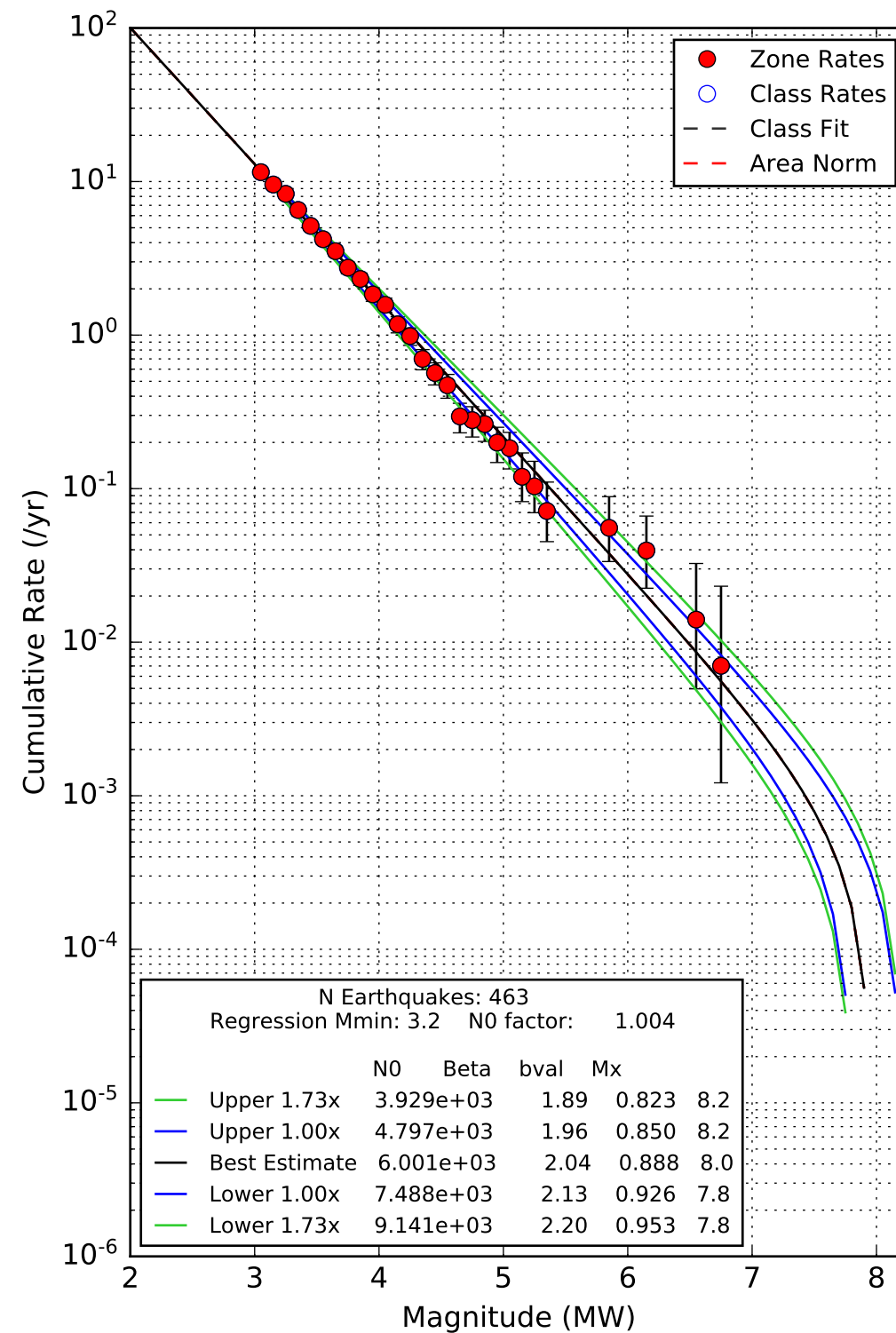
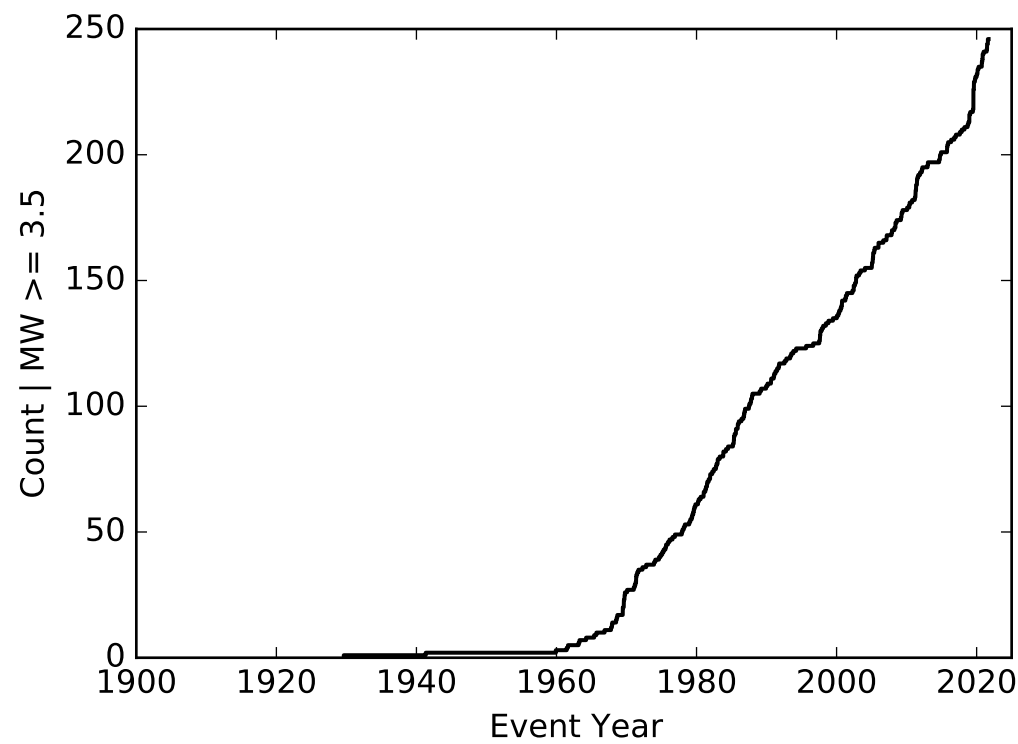
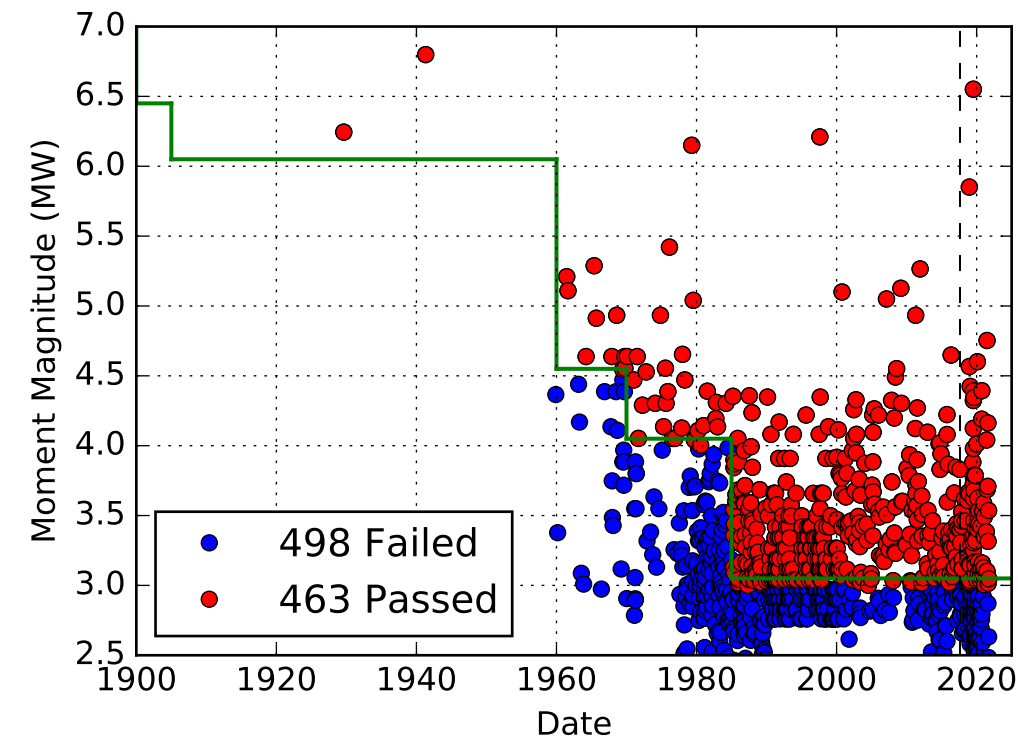


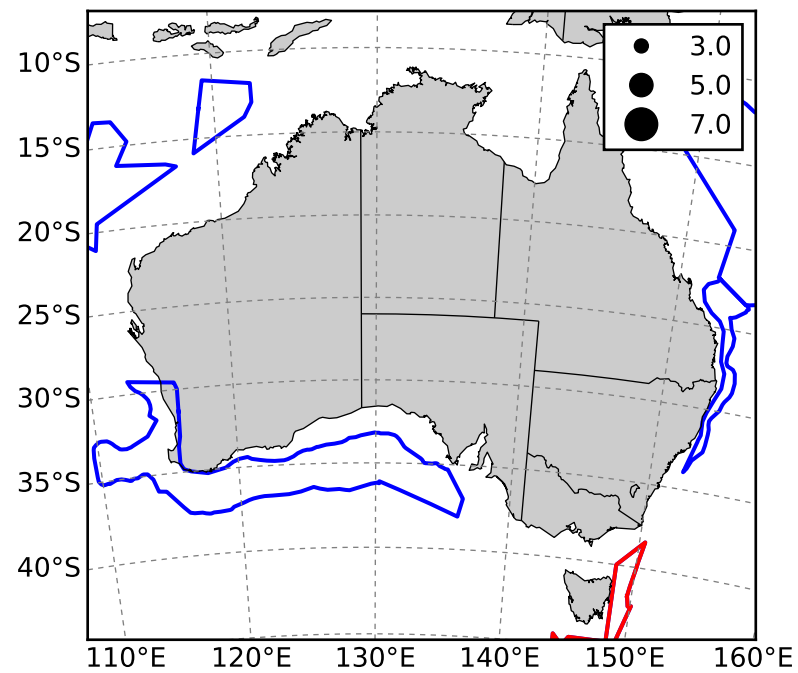
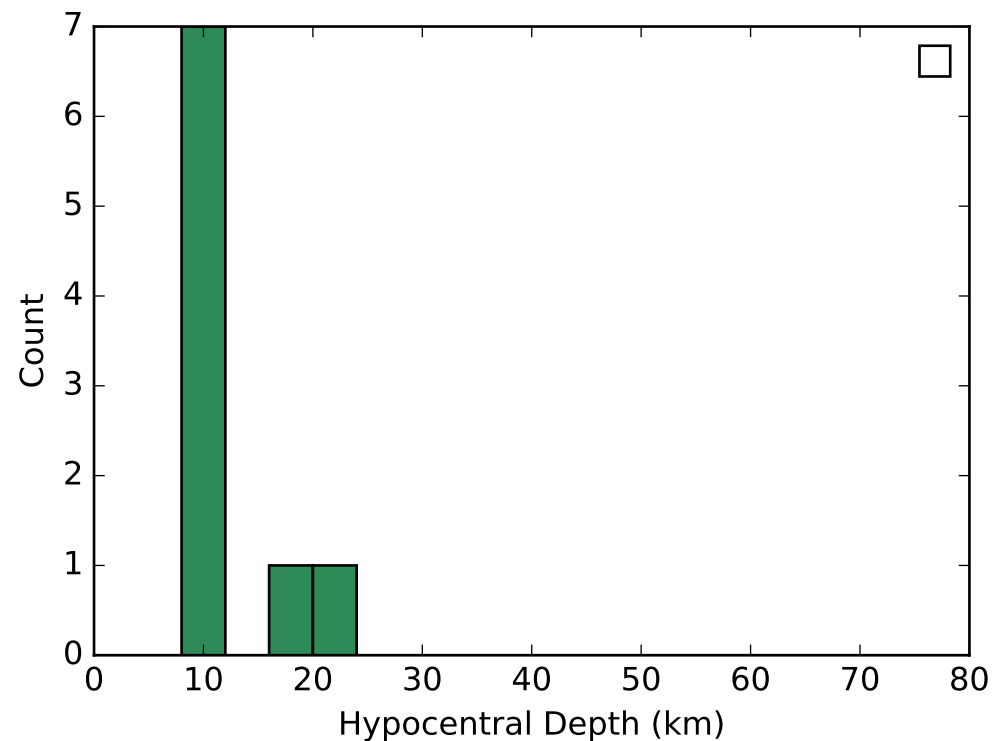
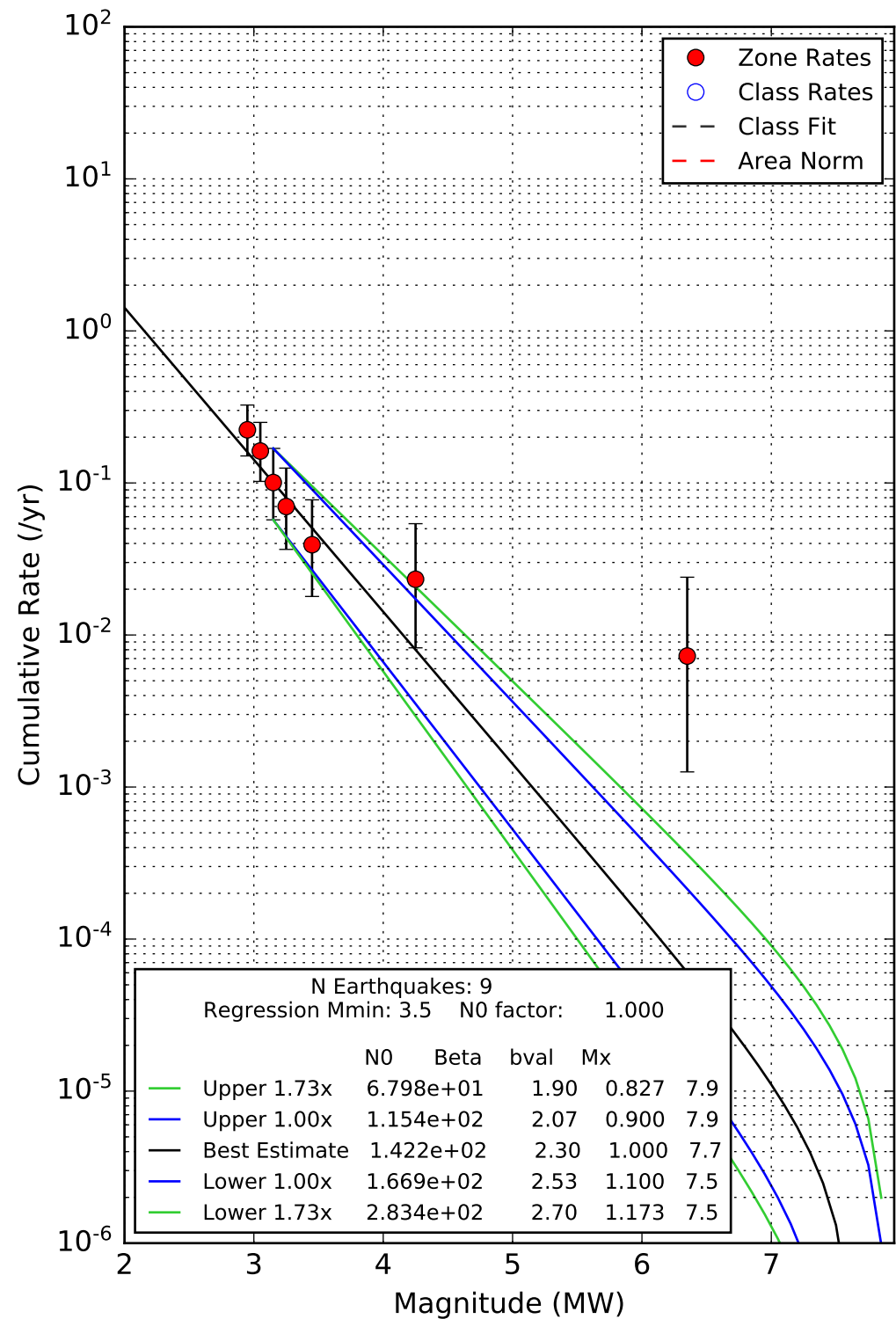
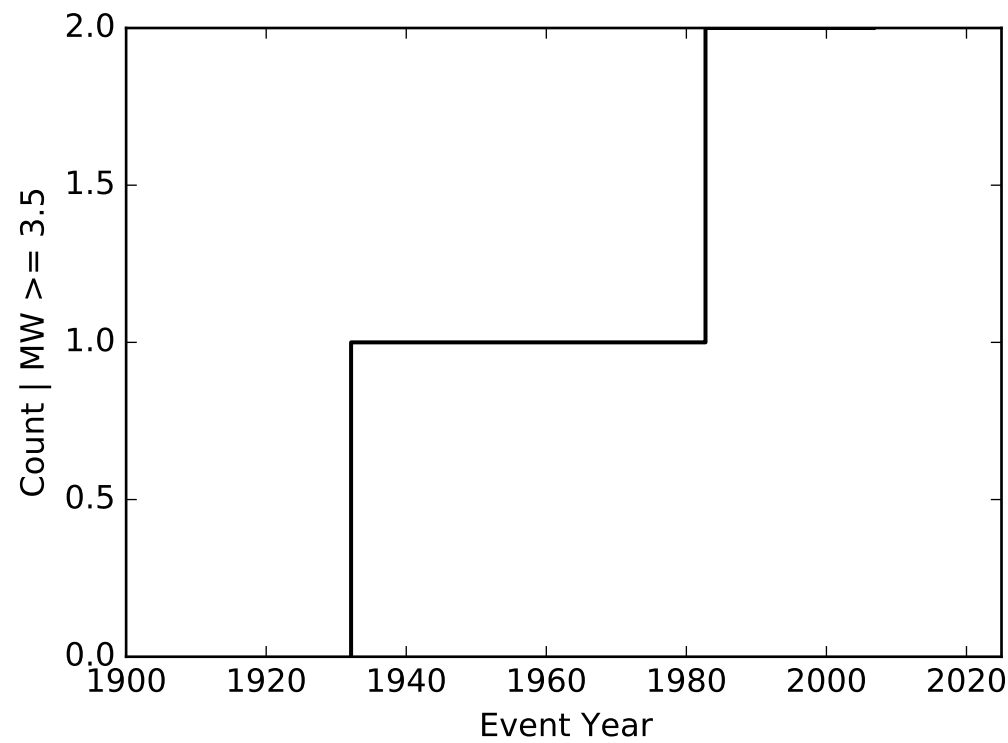
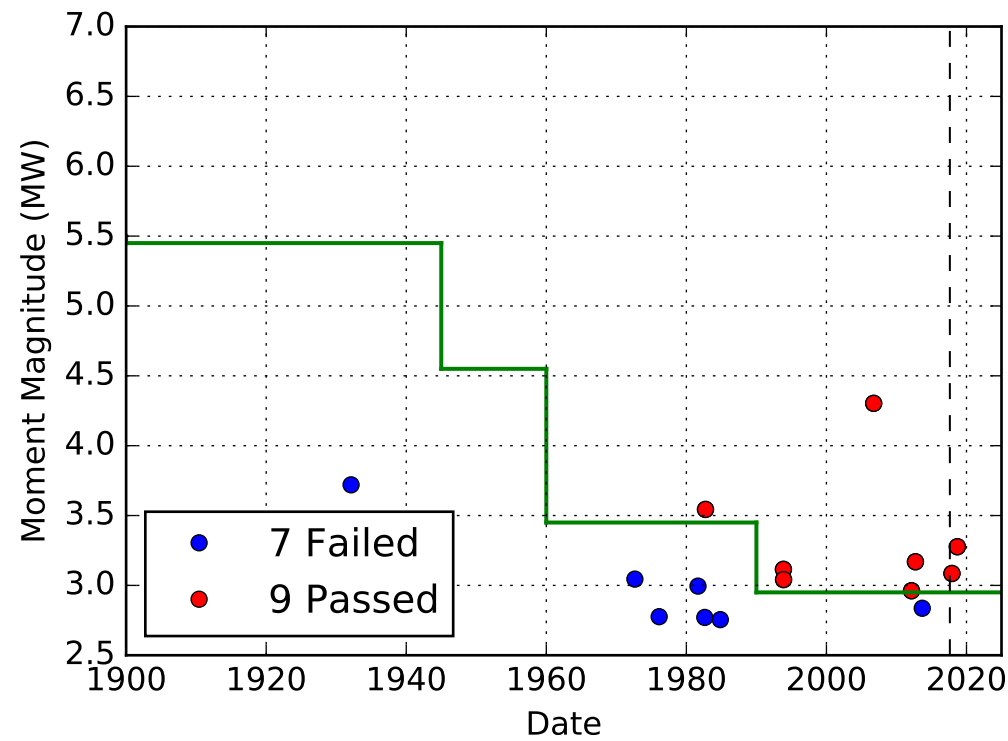
Southeastern Oceanic Buffer (SEOB) - Class: 8.0



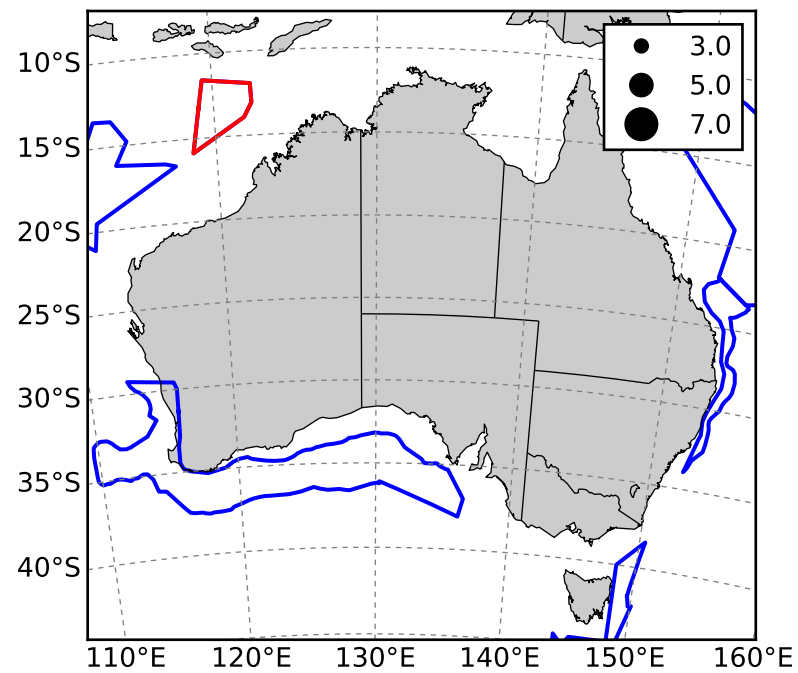
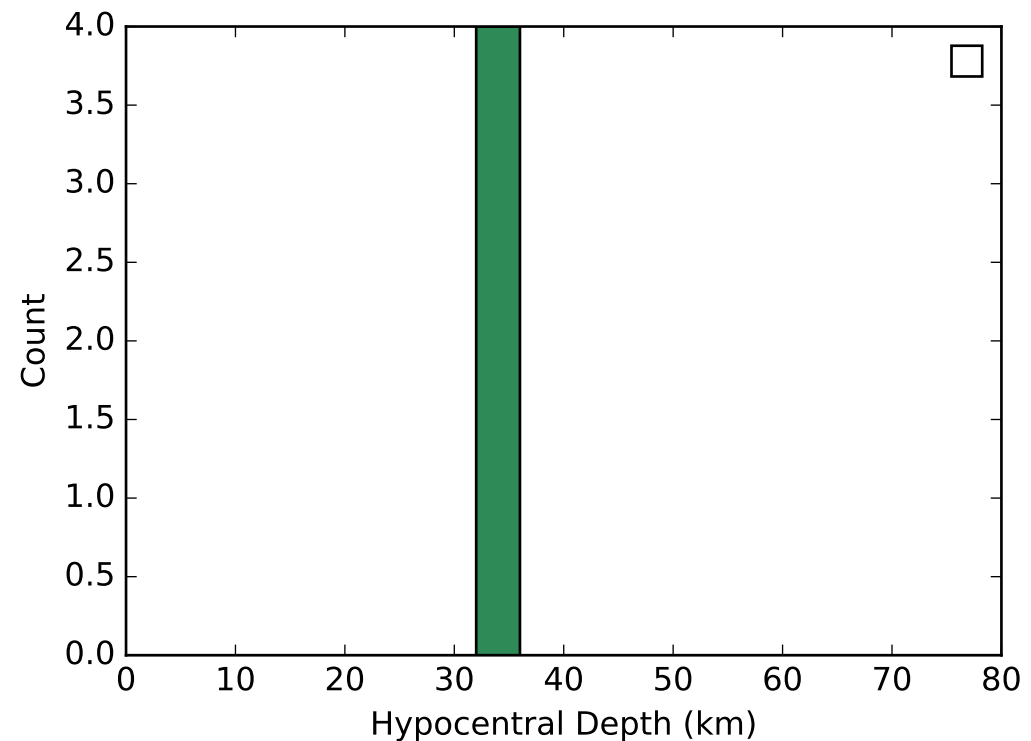
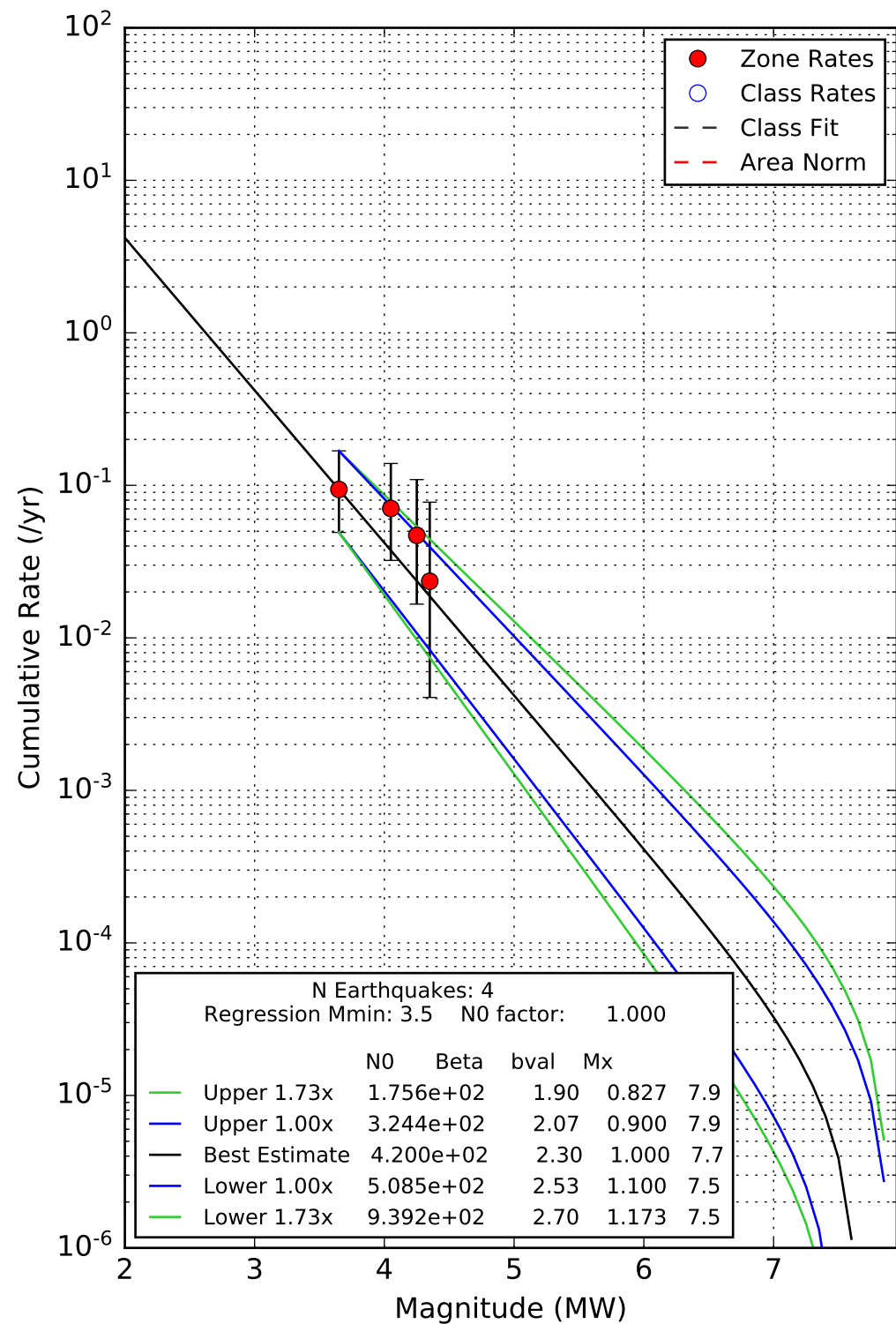
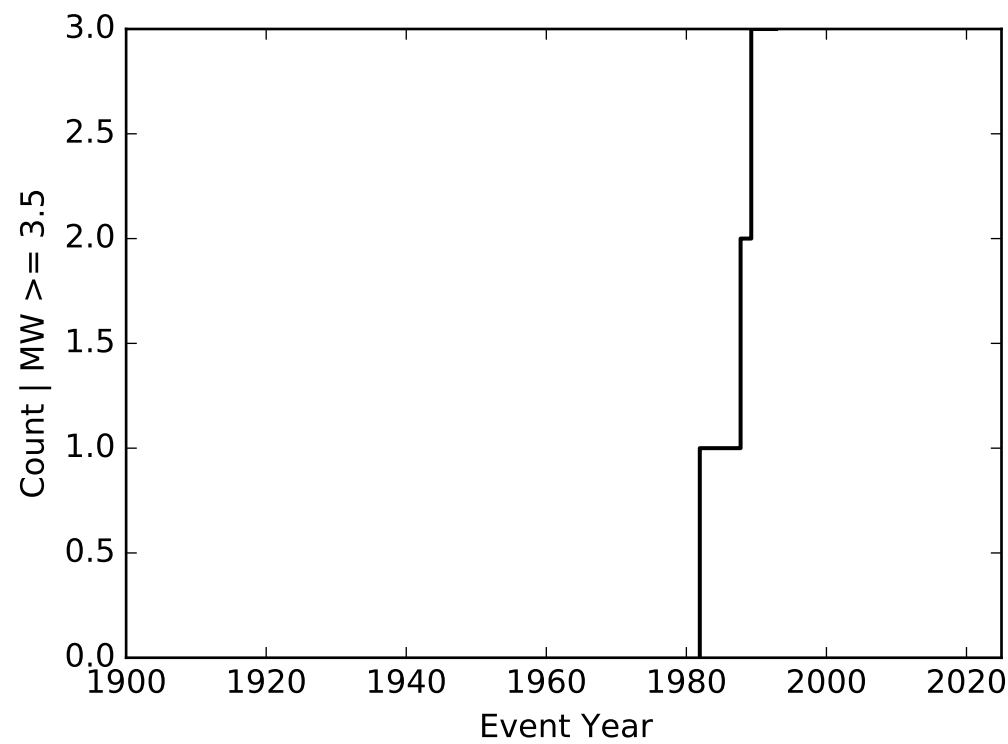
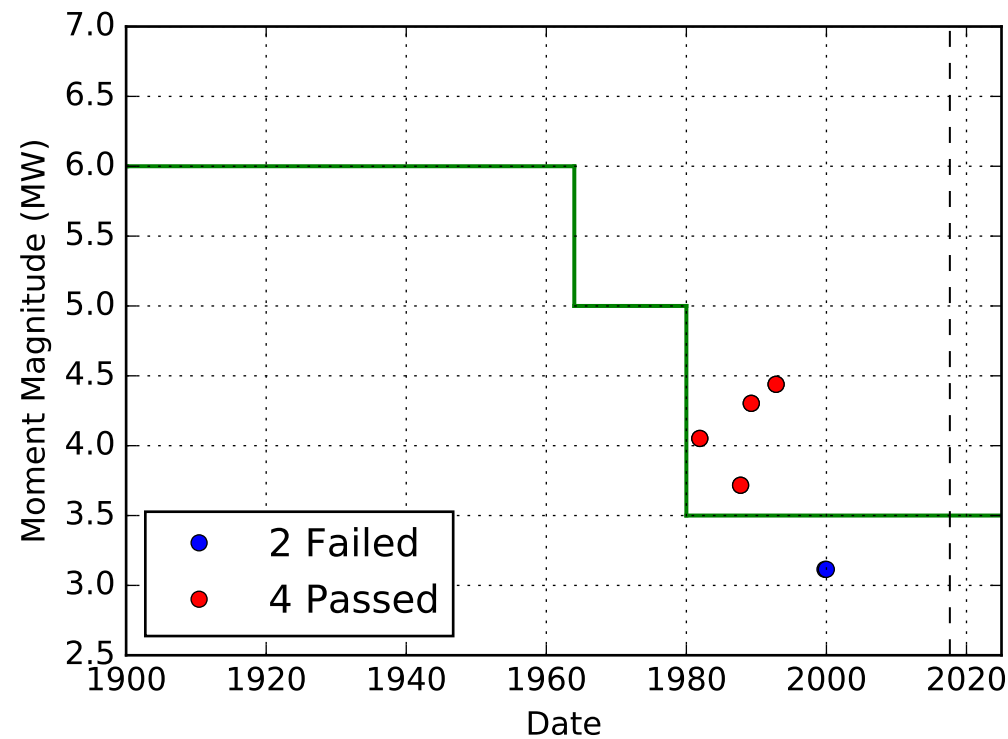
Northwestern Australia (NWA) - Class: 6.0



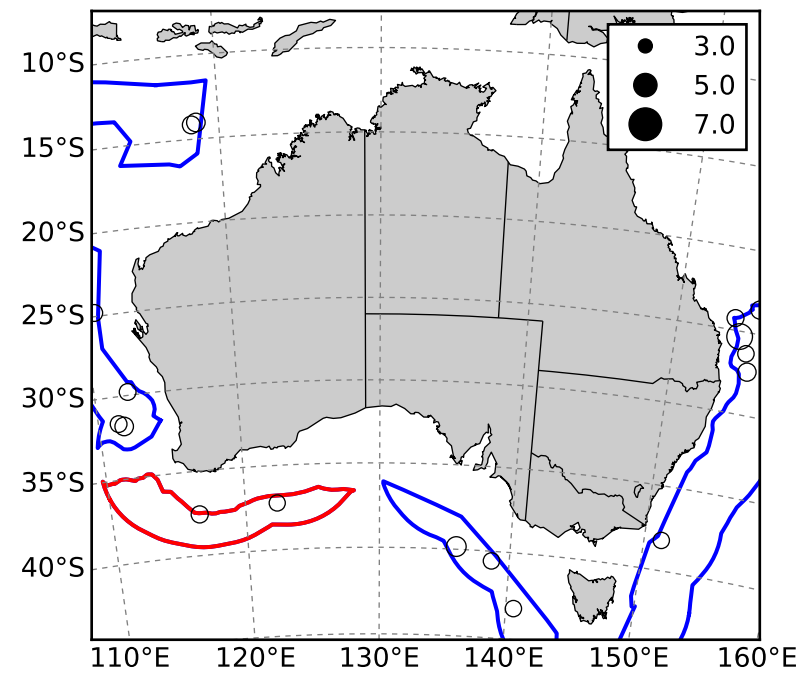
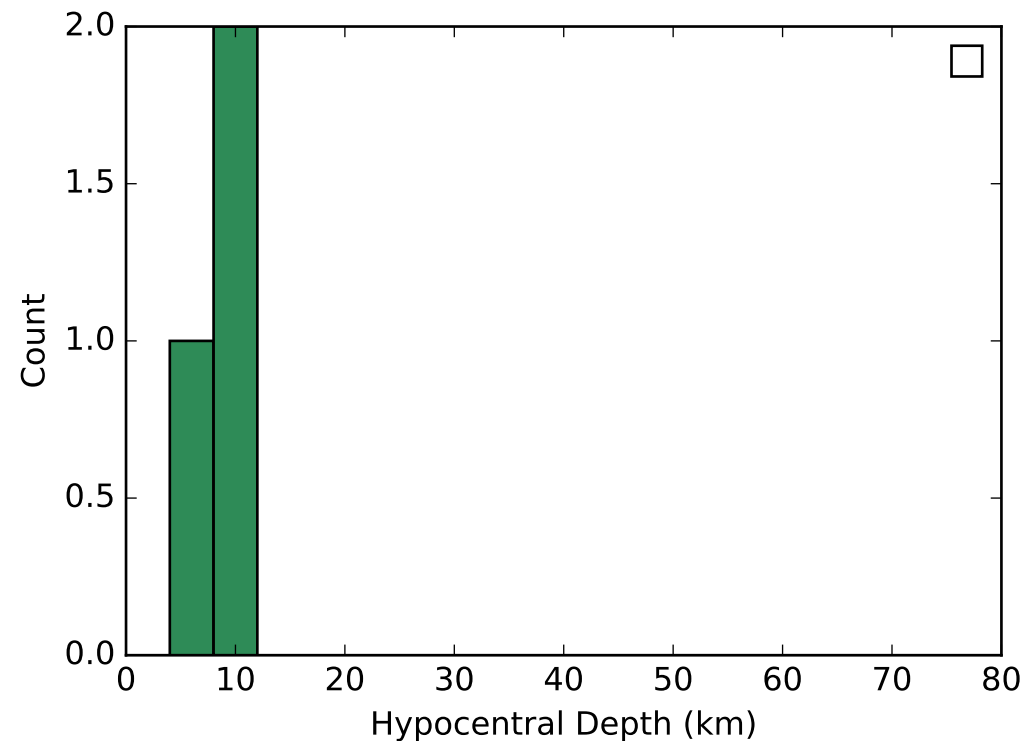
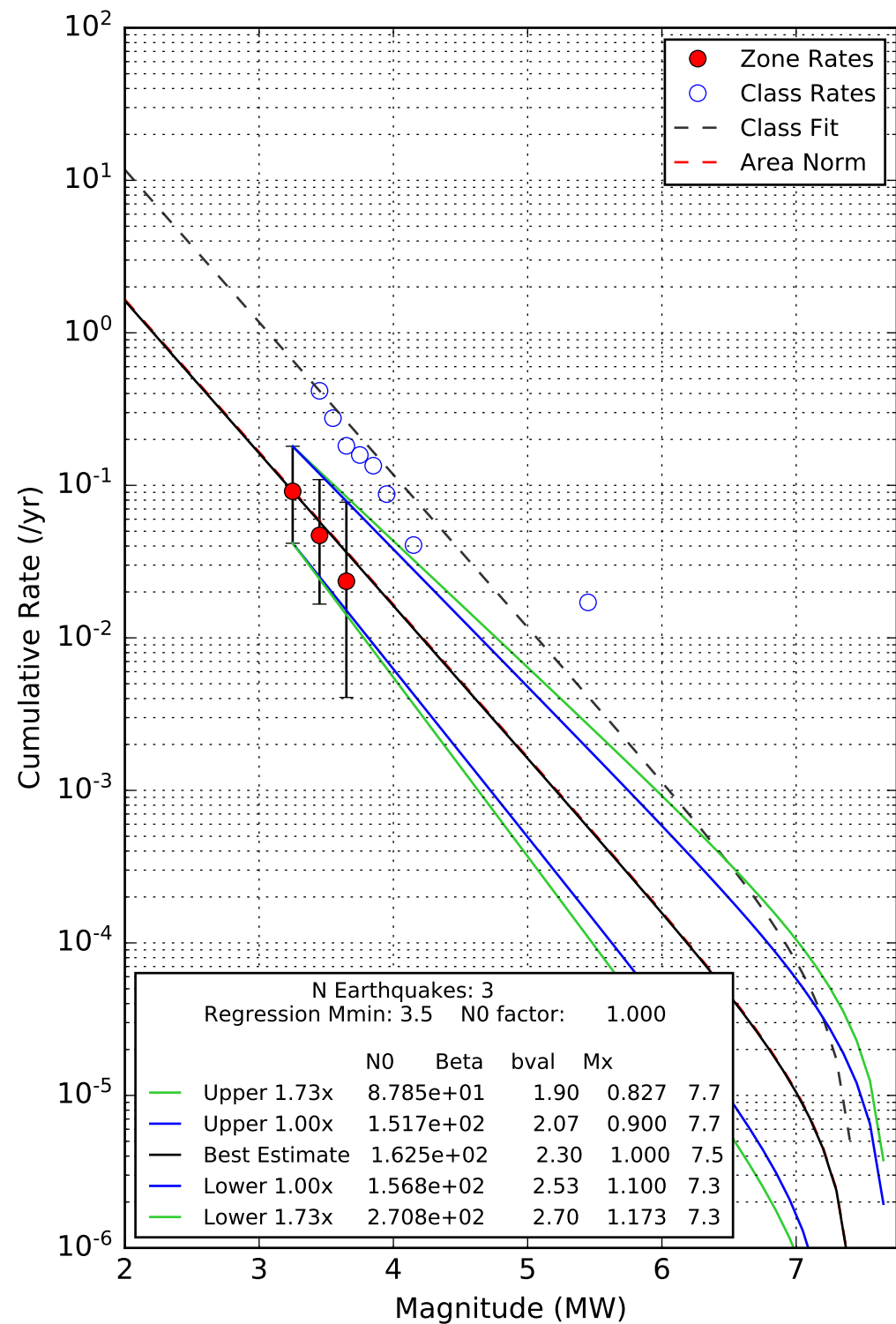
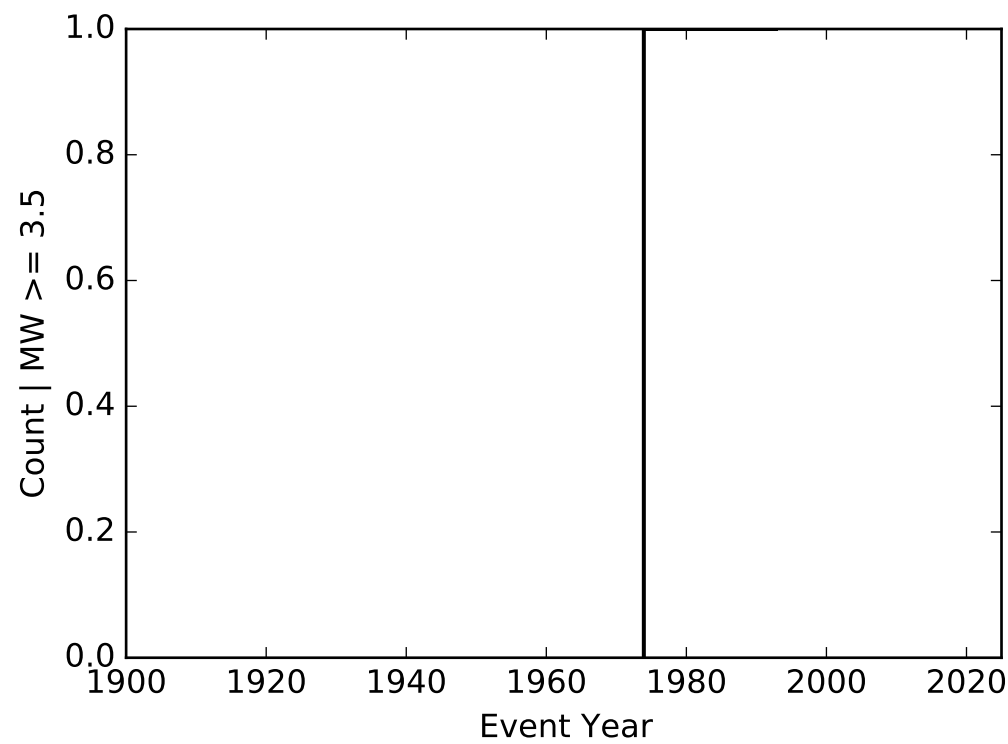
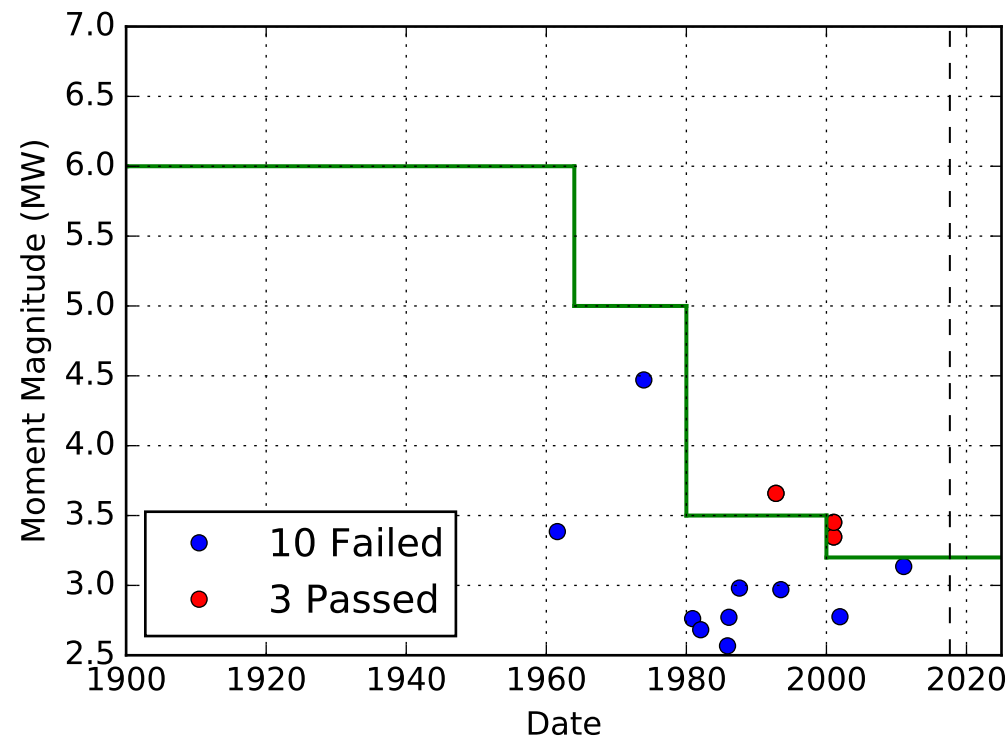
Tasman Extended Crust (TEC) - Class: 7.0



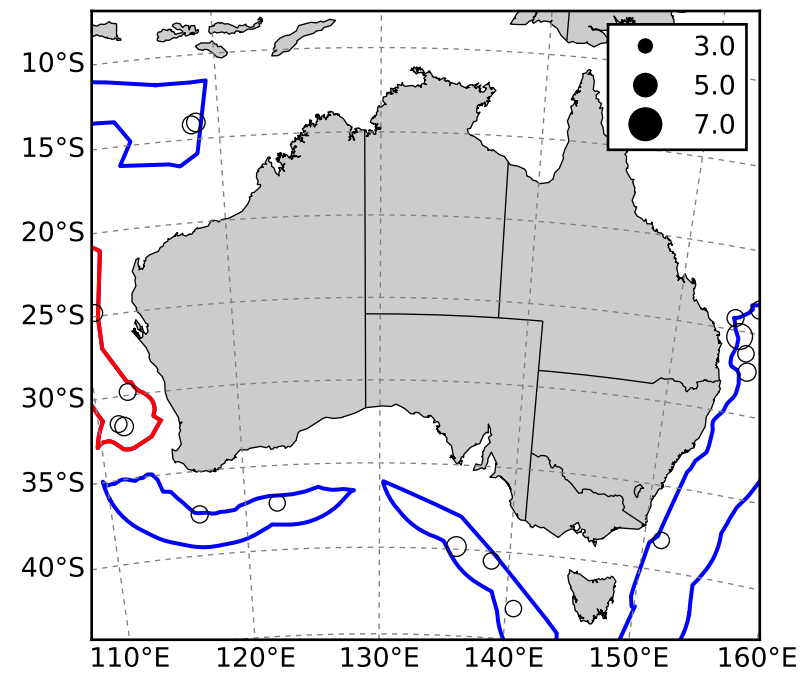
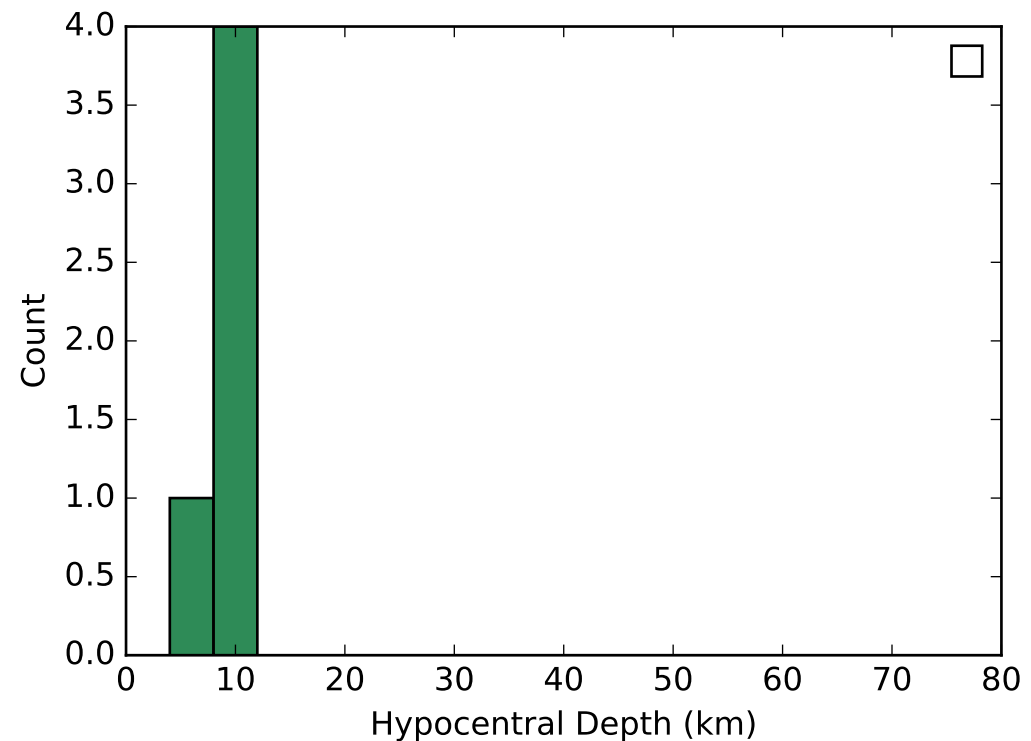
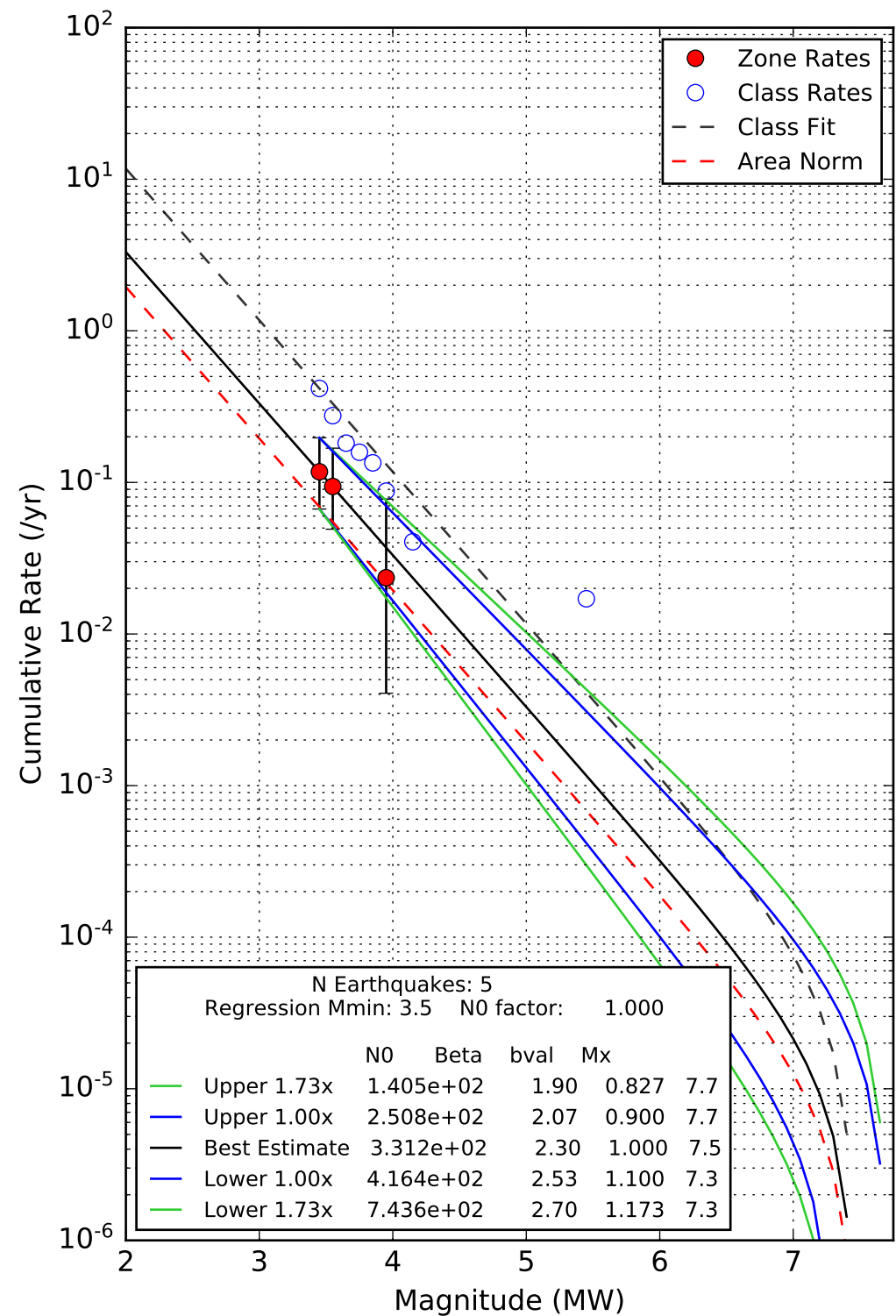
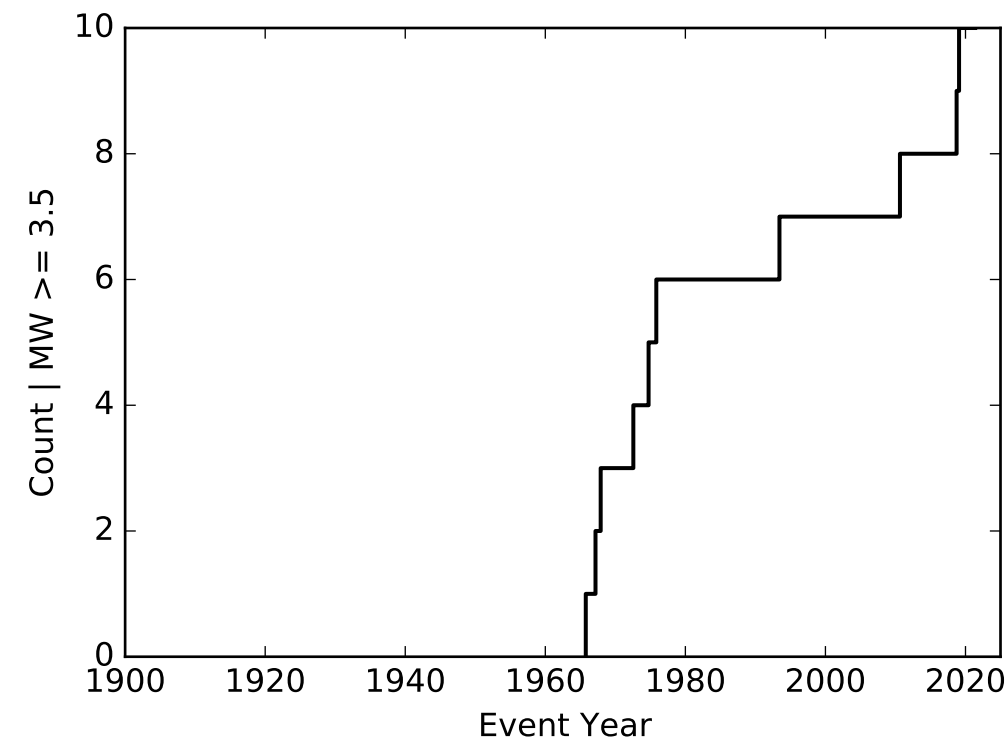
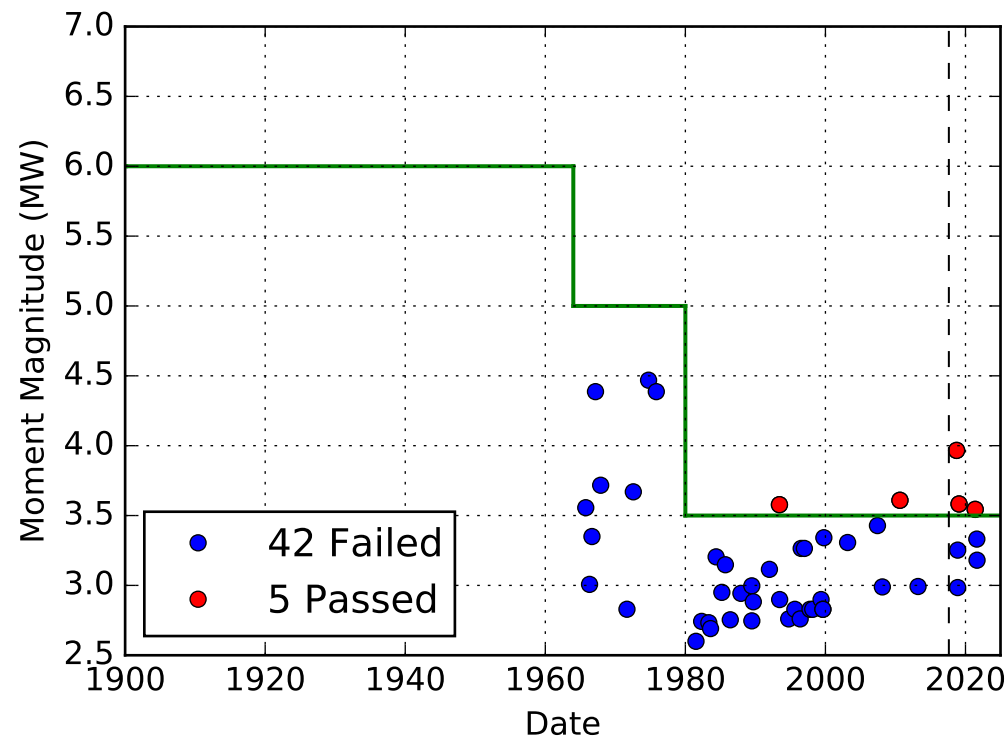
Northwestern Margin - Buffer 1 (NWMB1) - Class: 7.0



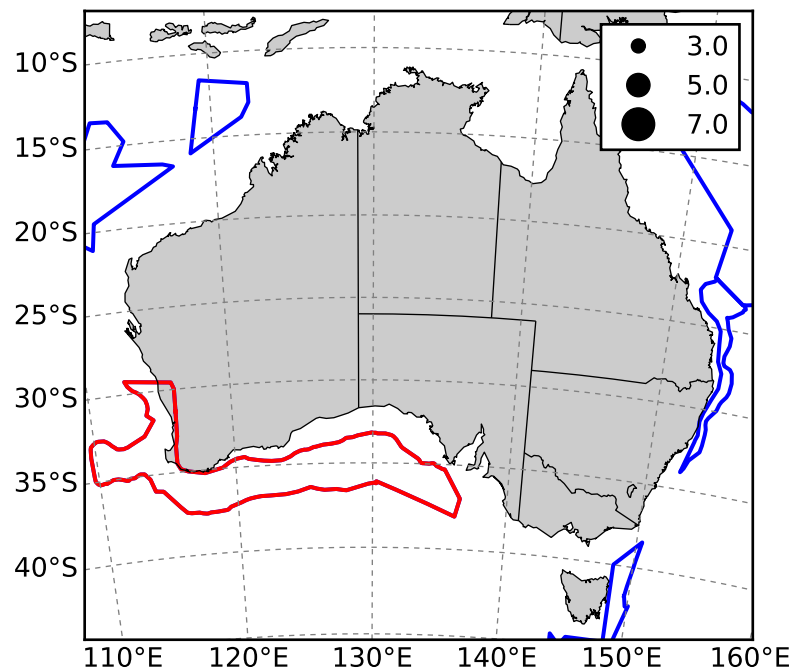
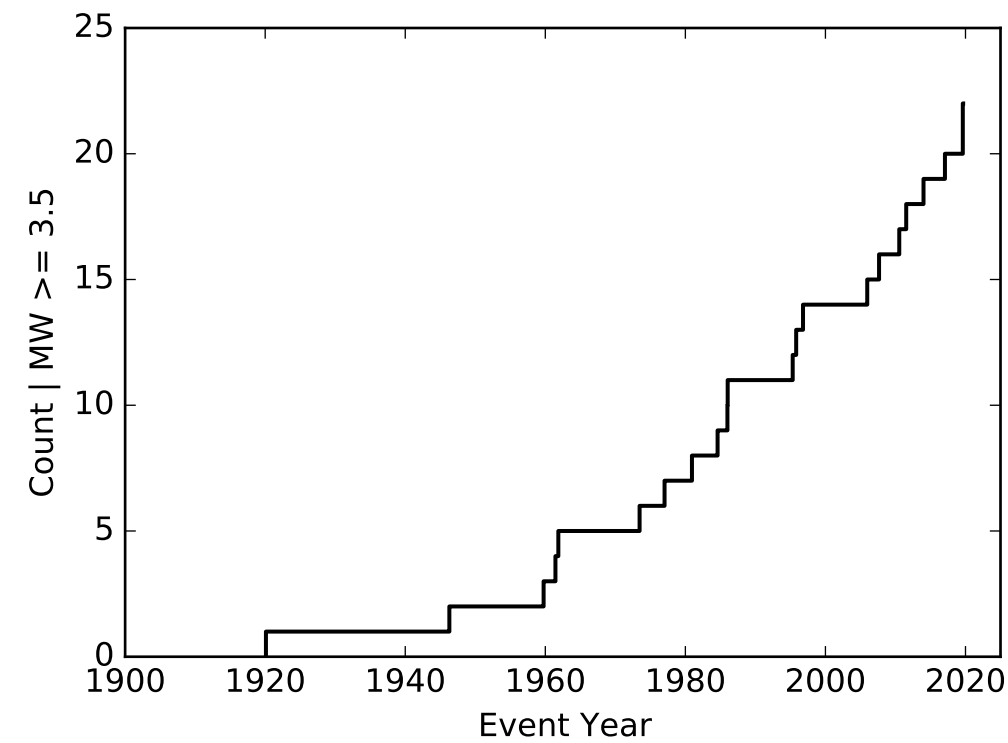
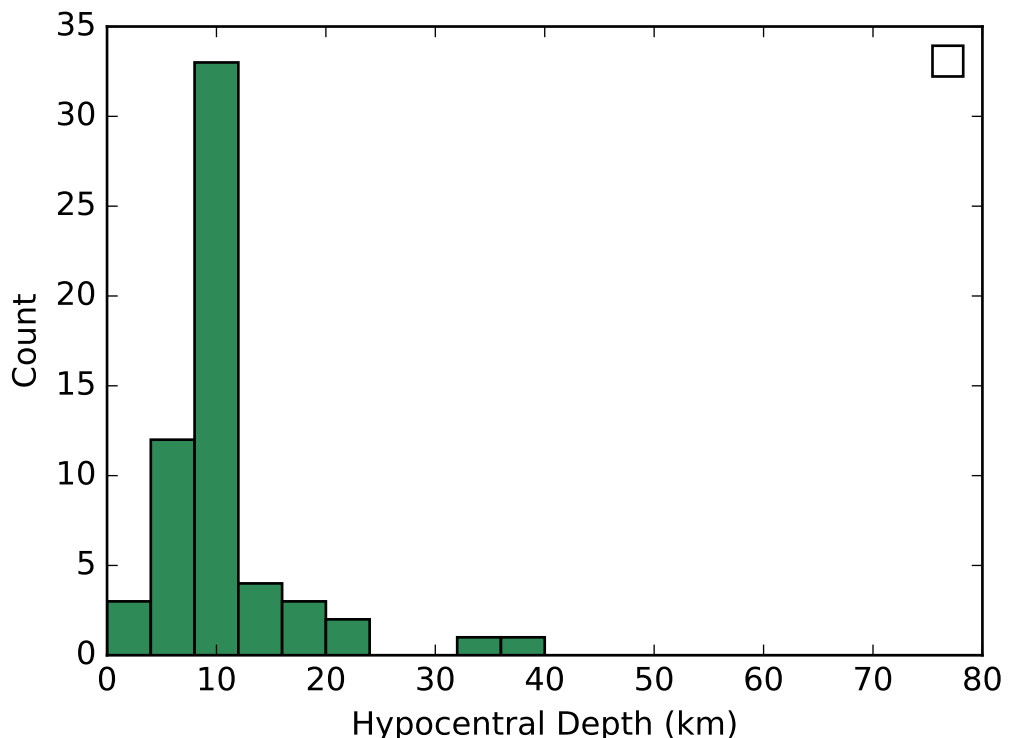
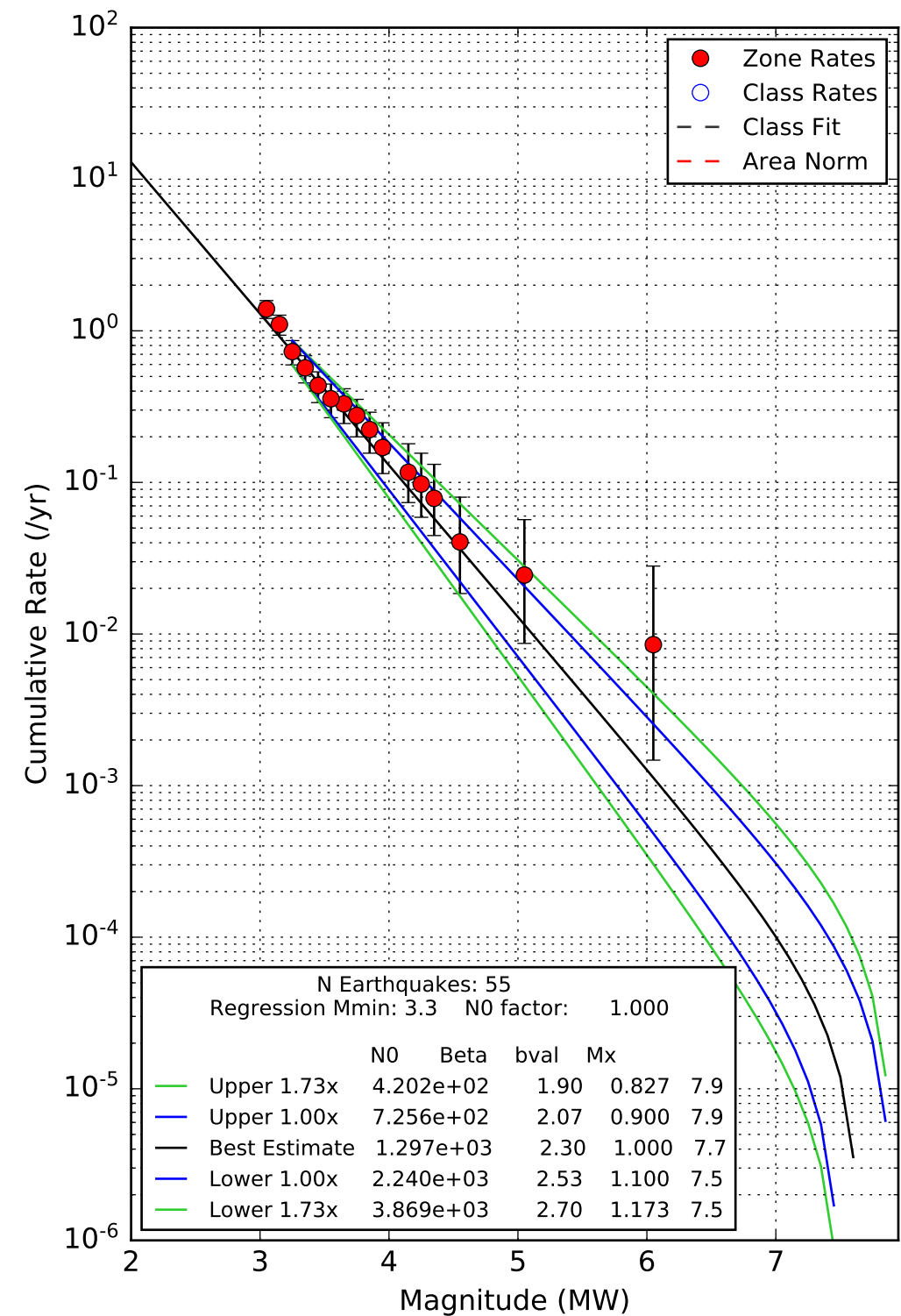
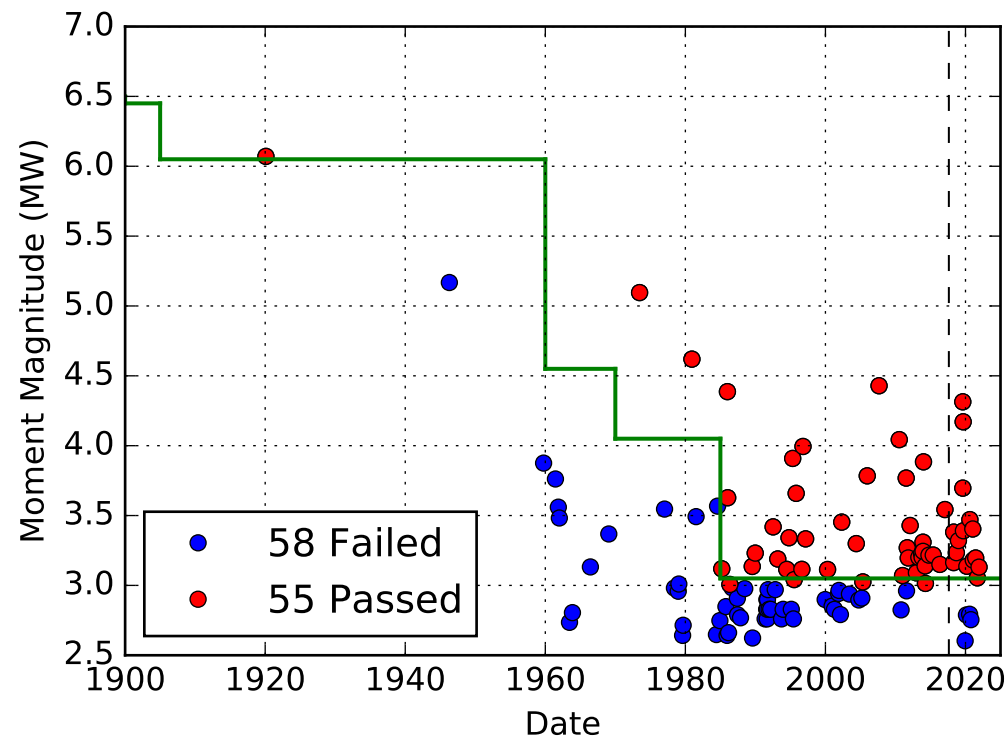
Southwestern Oceanic Buffer (SWOB) - Class: 8.0



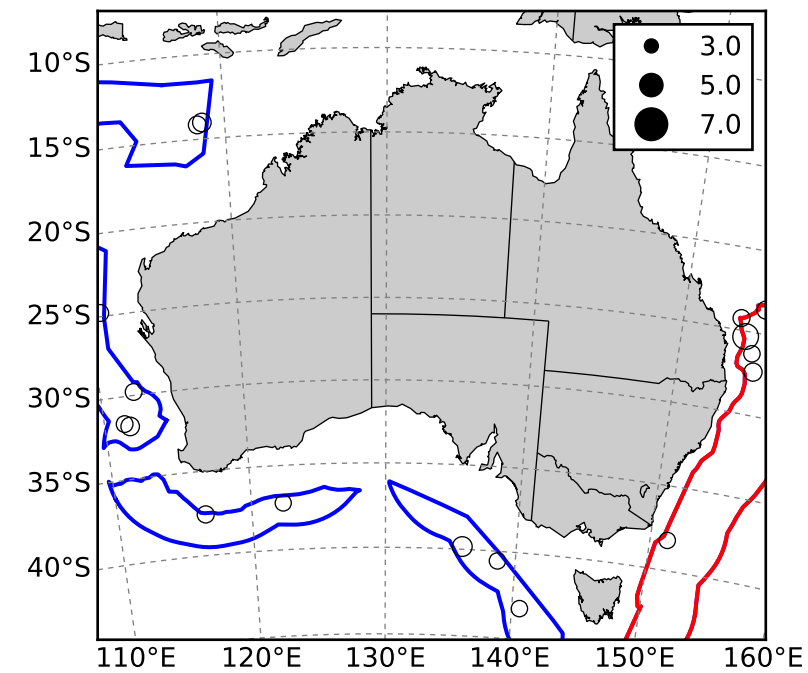
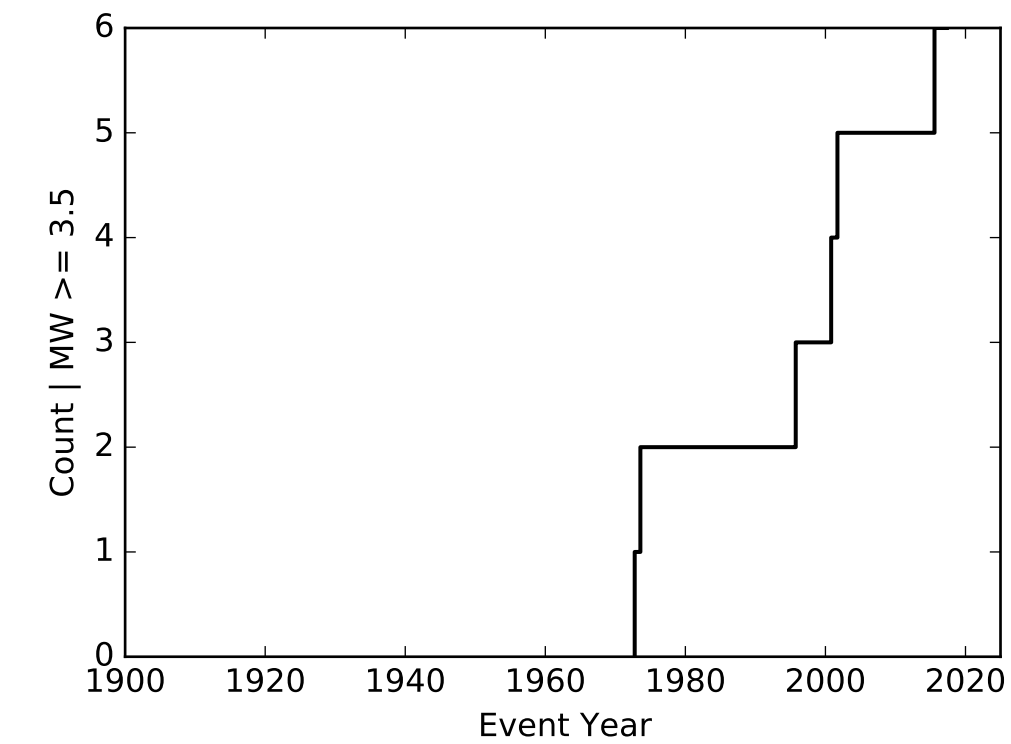
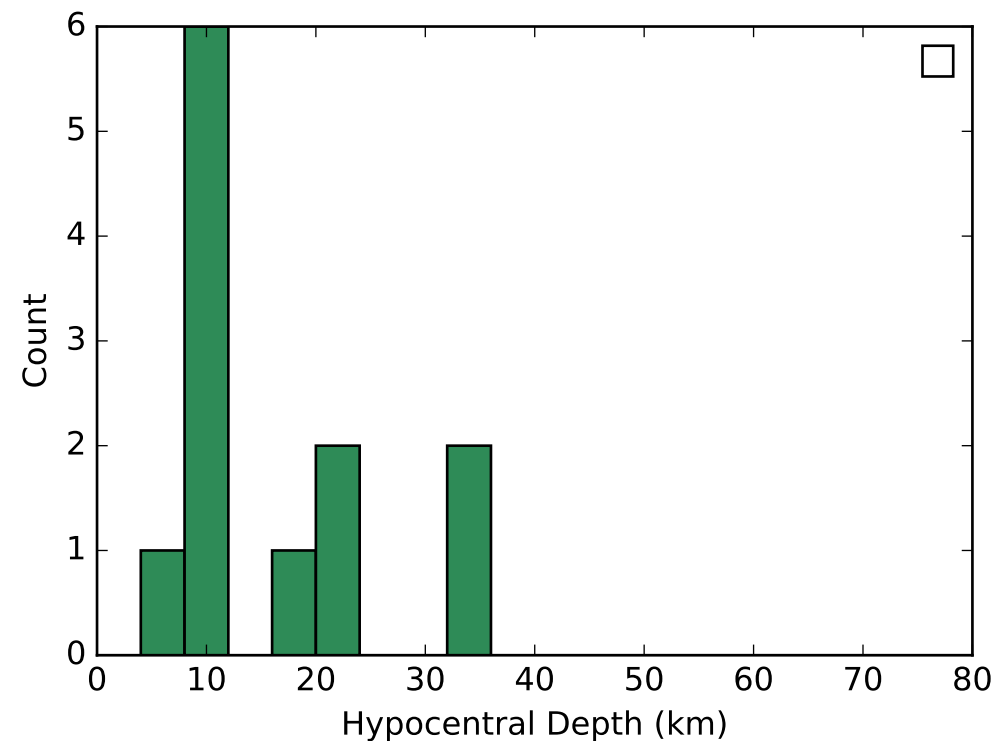
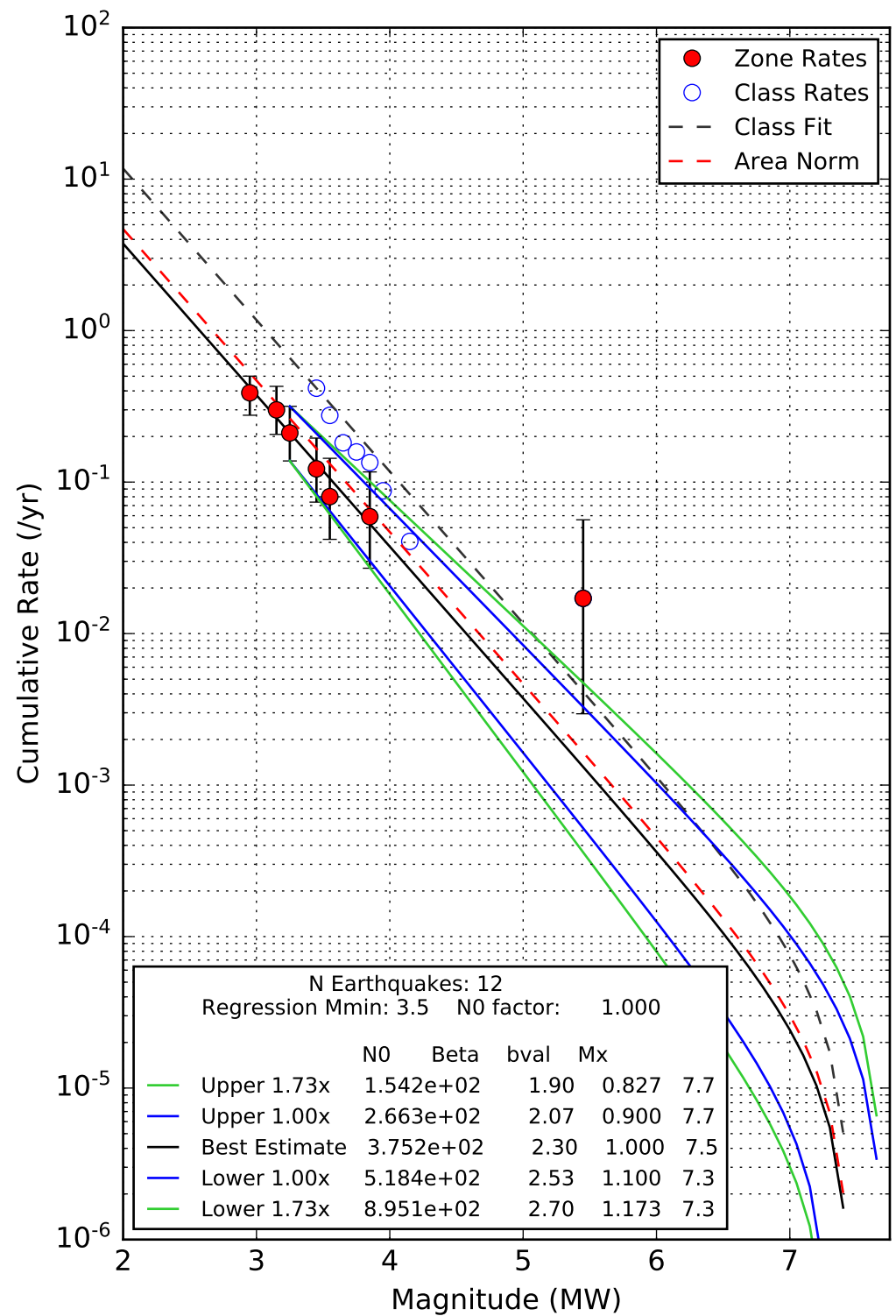
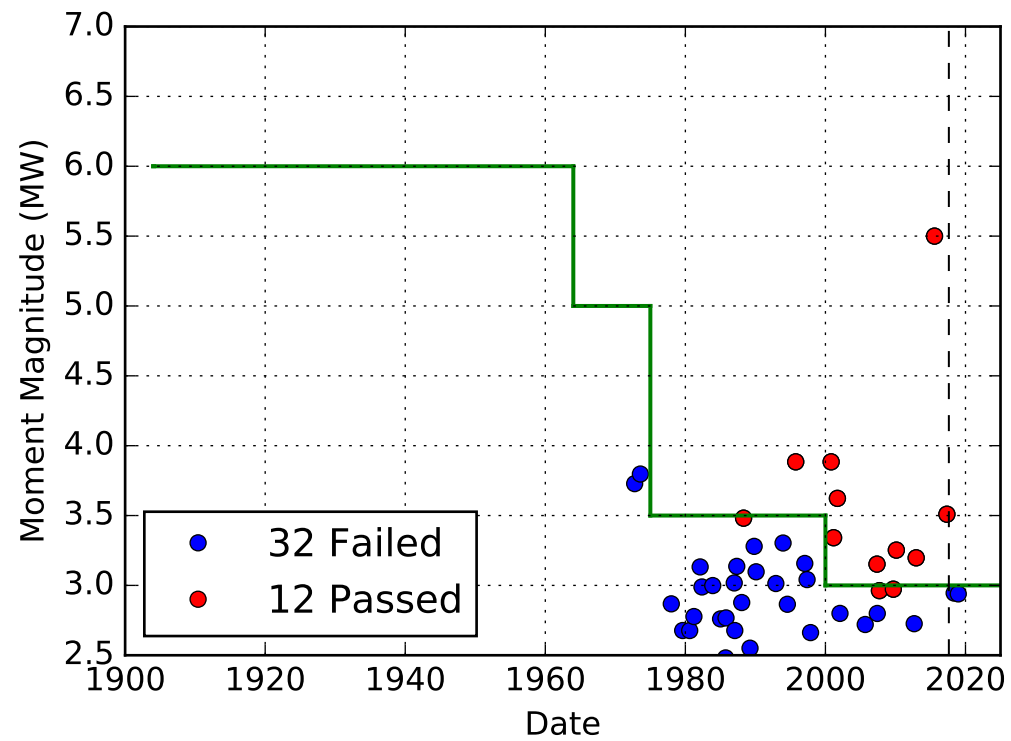
Western Oceanic Buffer (WOB) - Class: 8.0



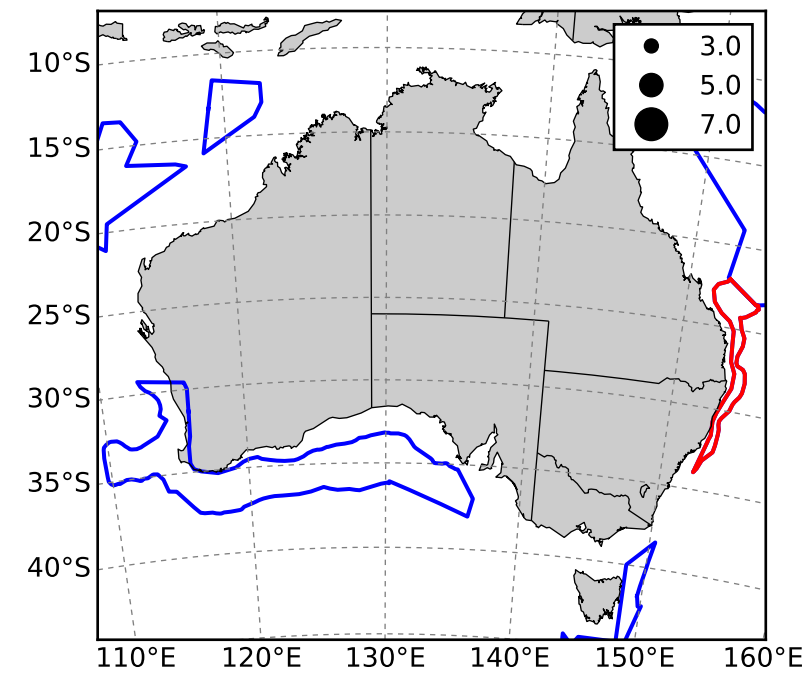
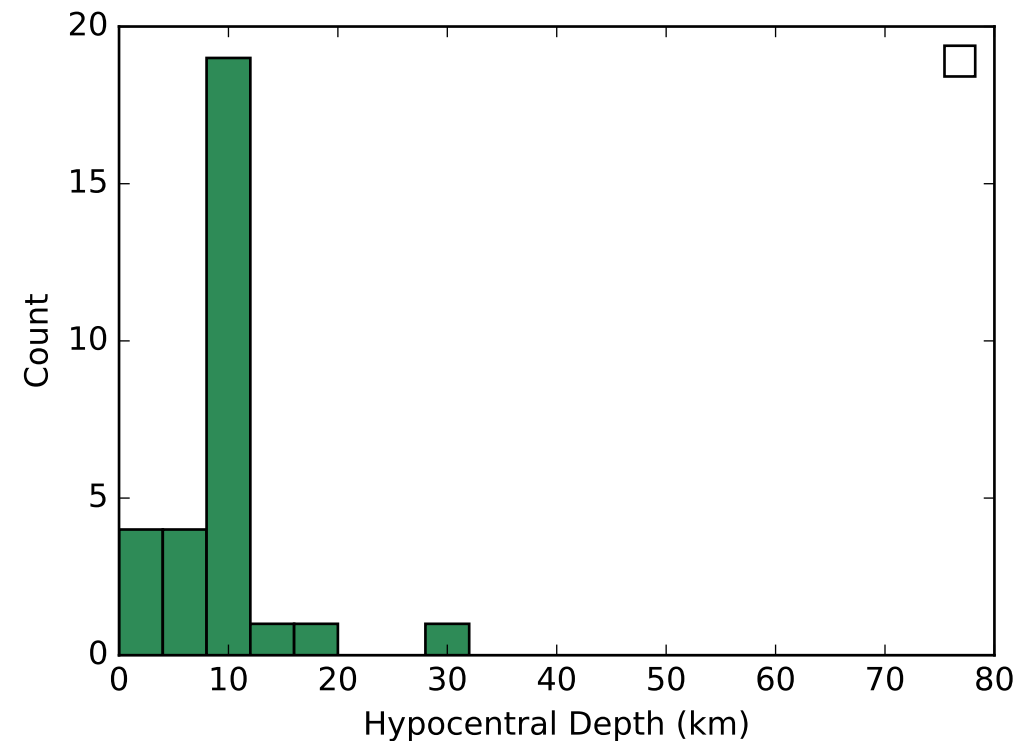
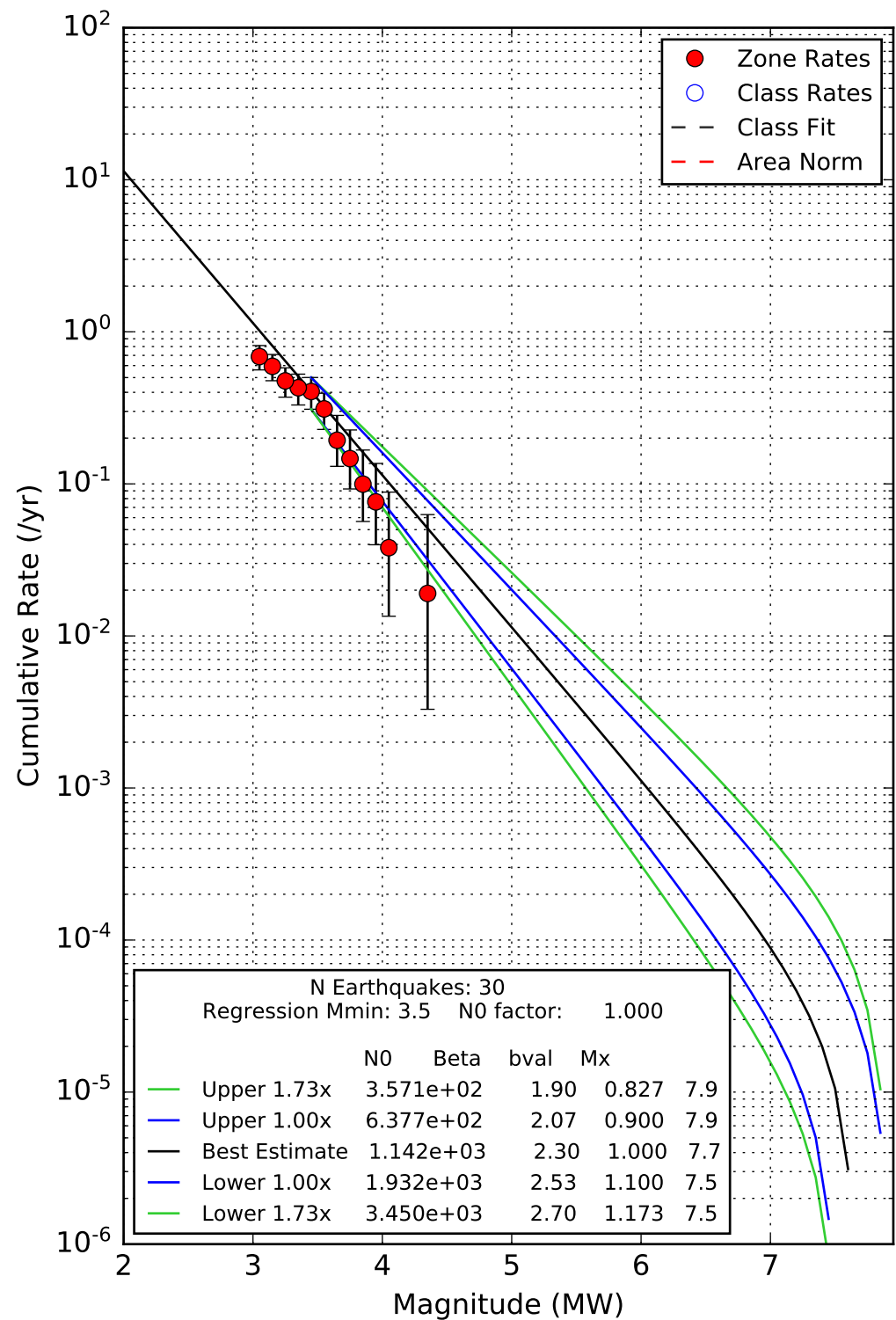
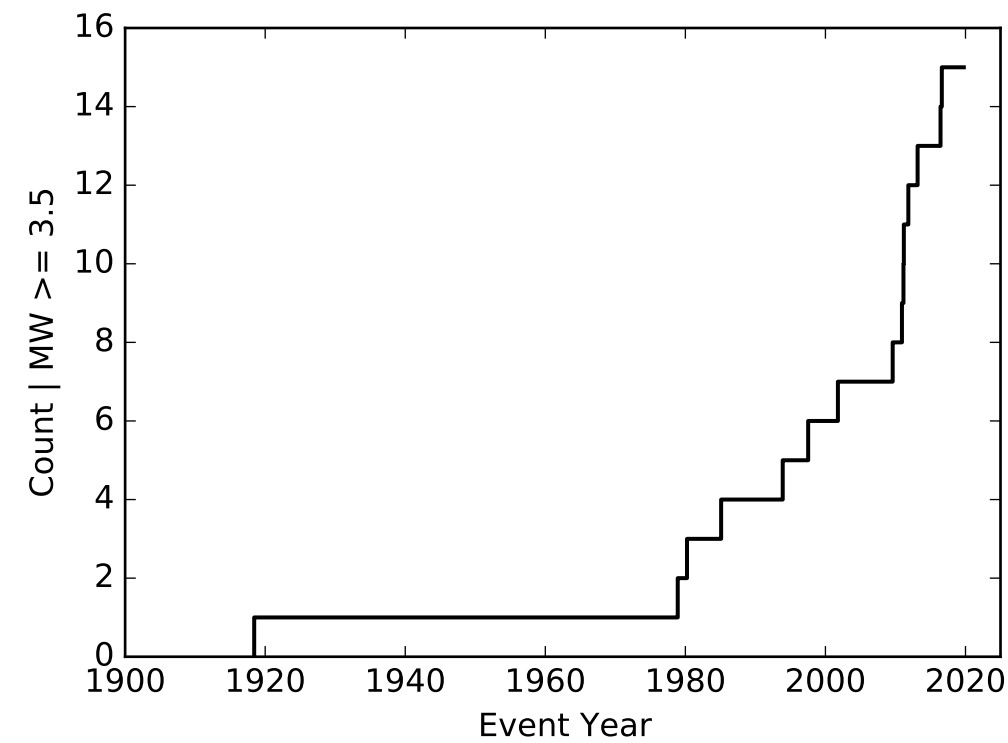
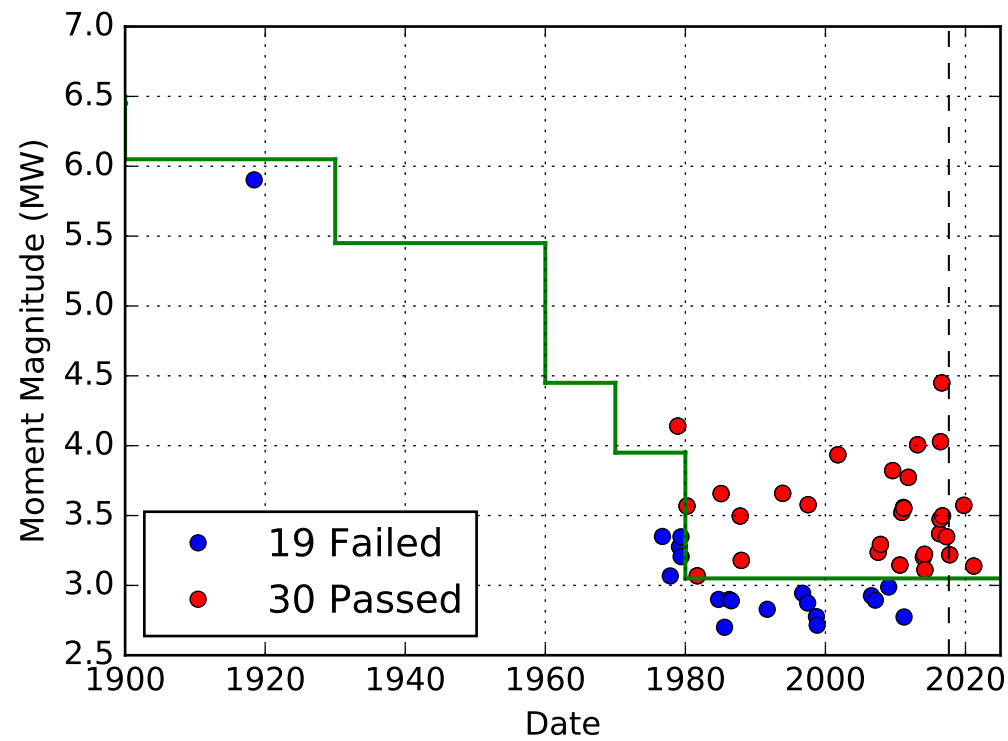
Southern Extended Margin (SEM) - Class: 7.0



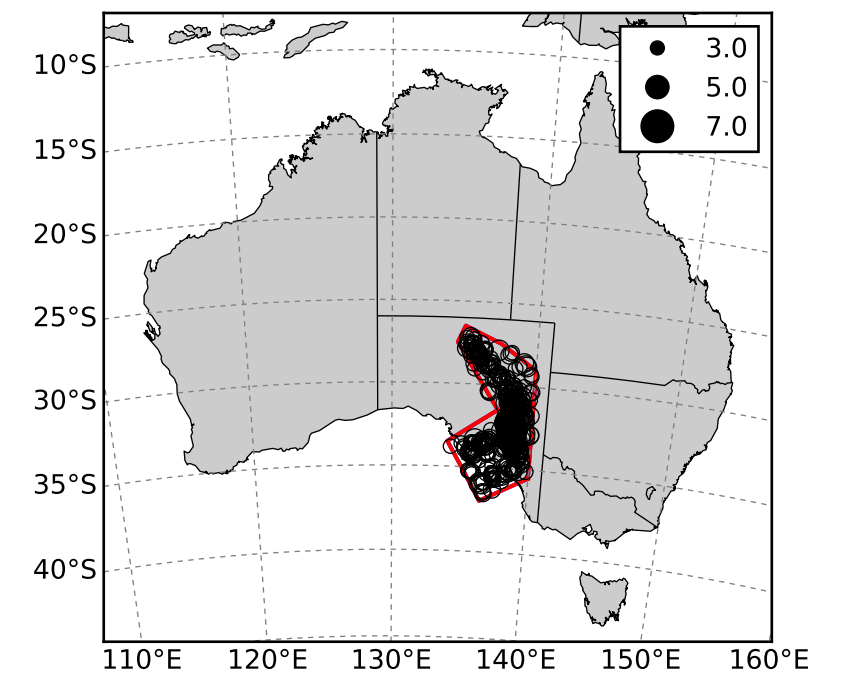
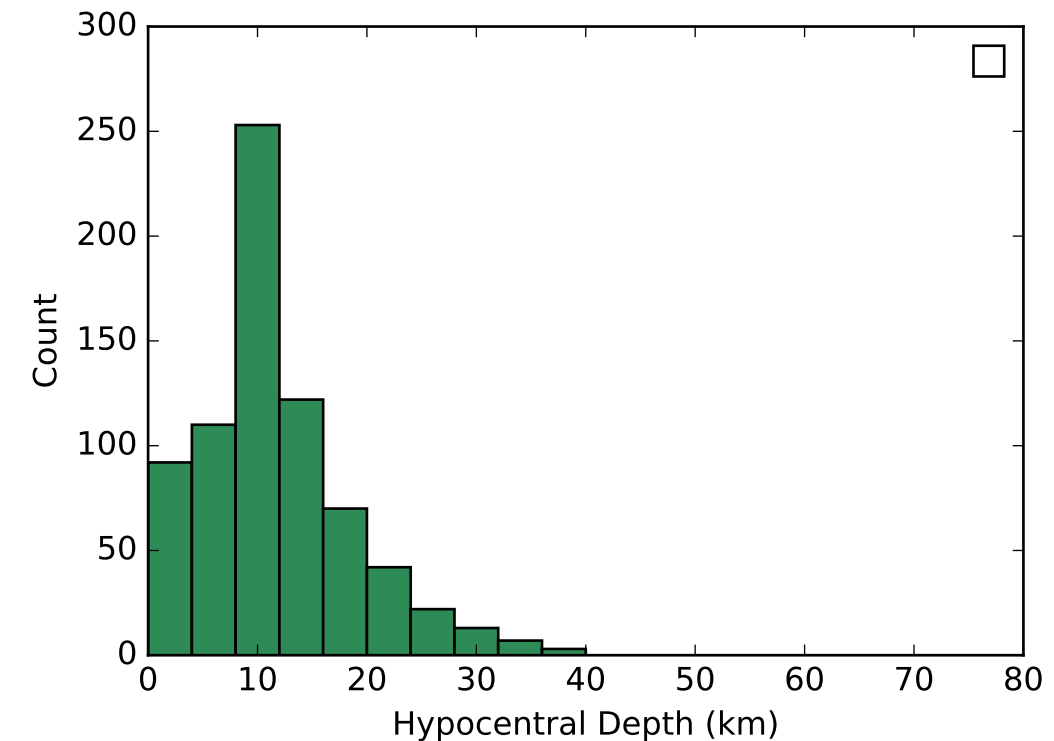
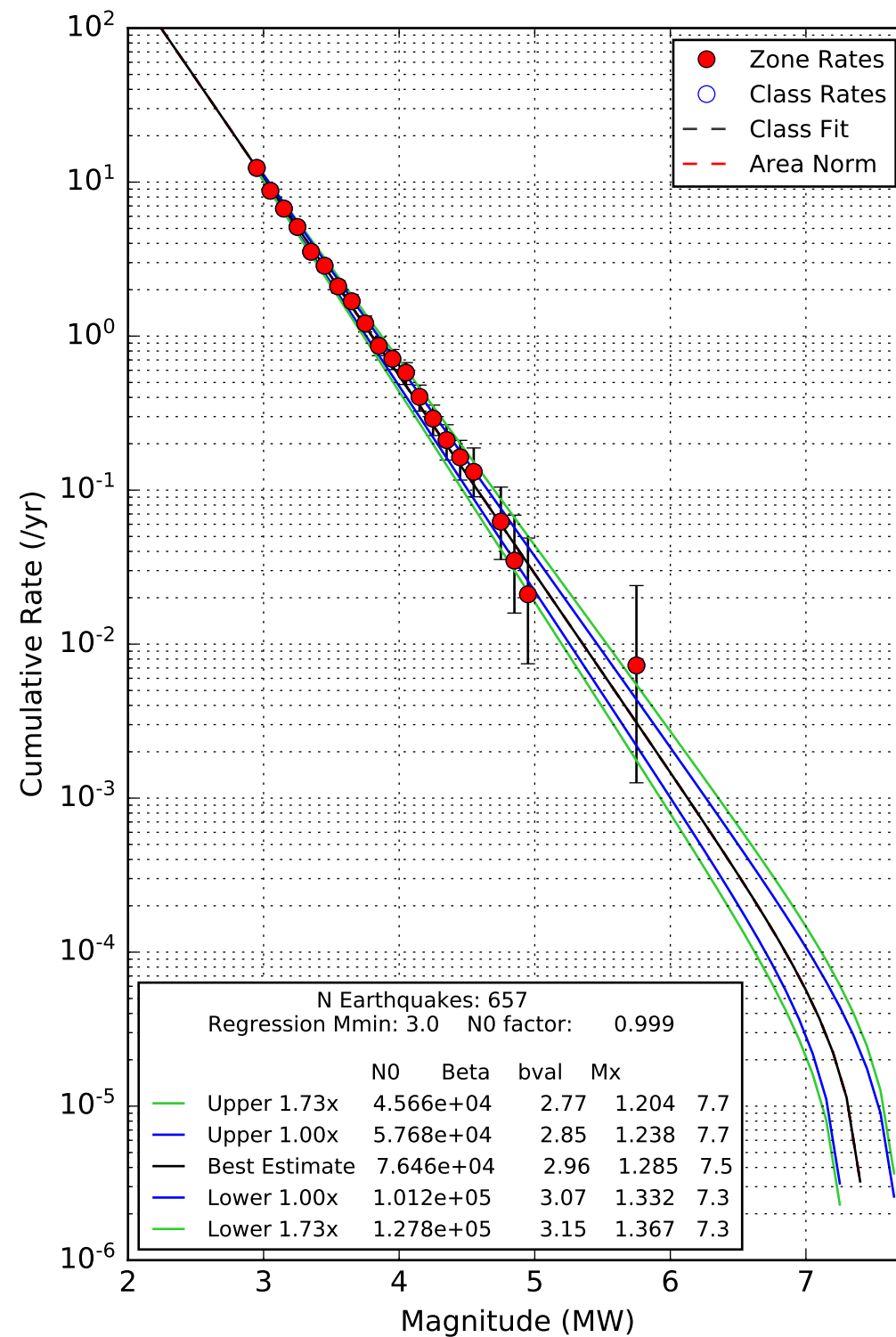
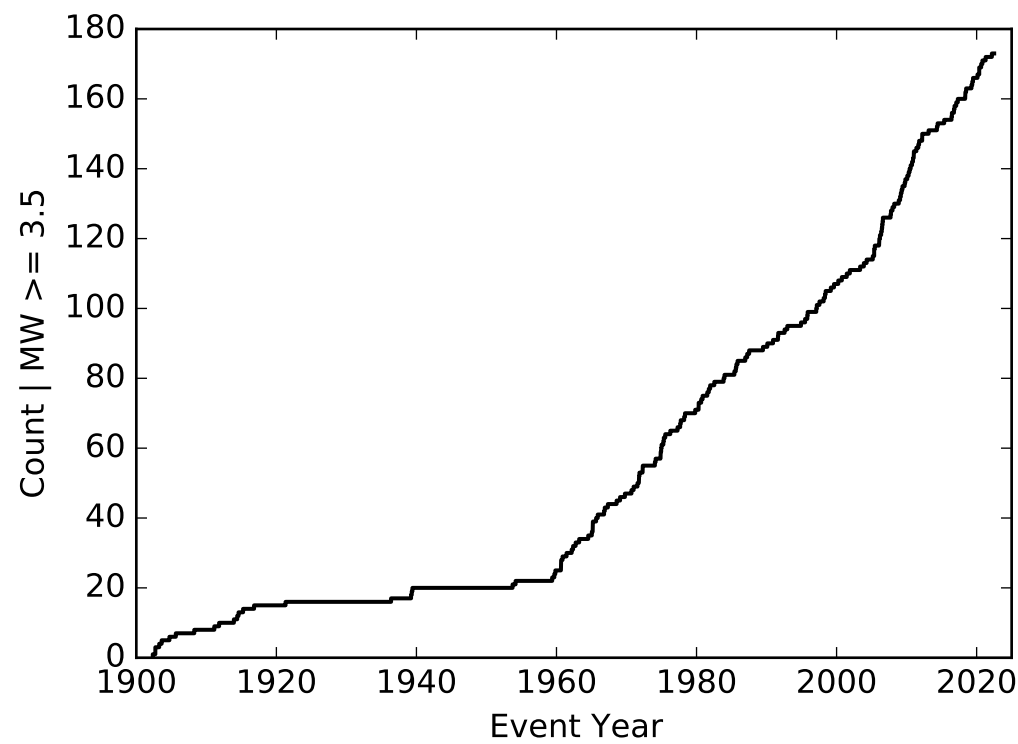
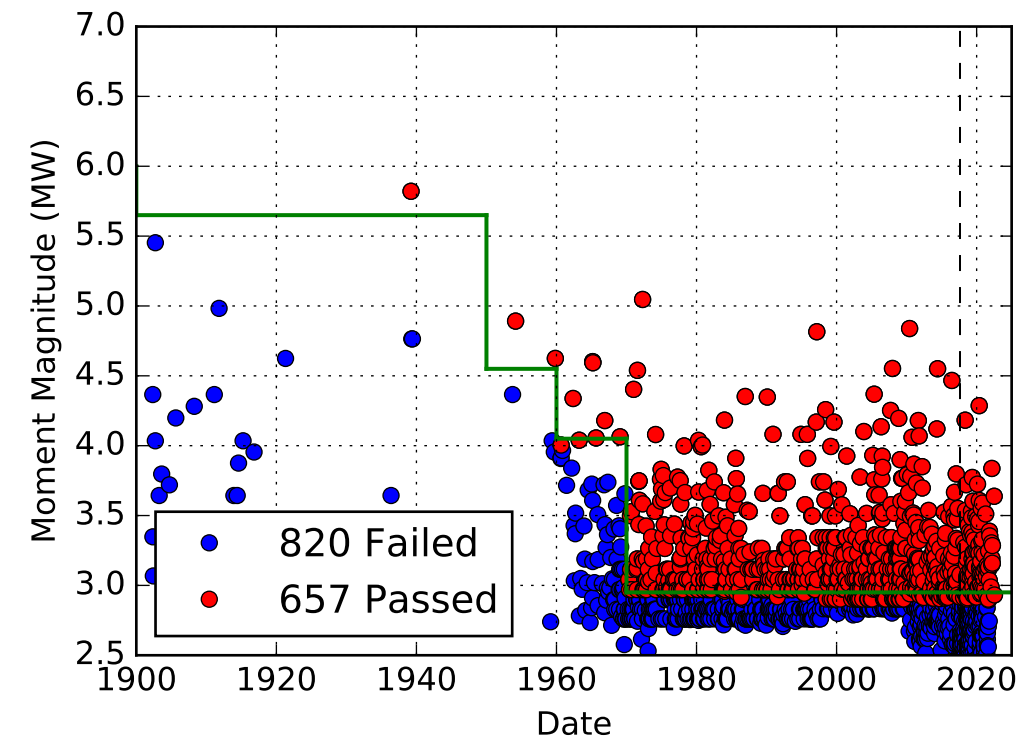
Eastern Oceanic Buffer (EOB) - Class: 8.0



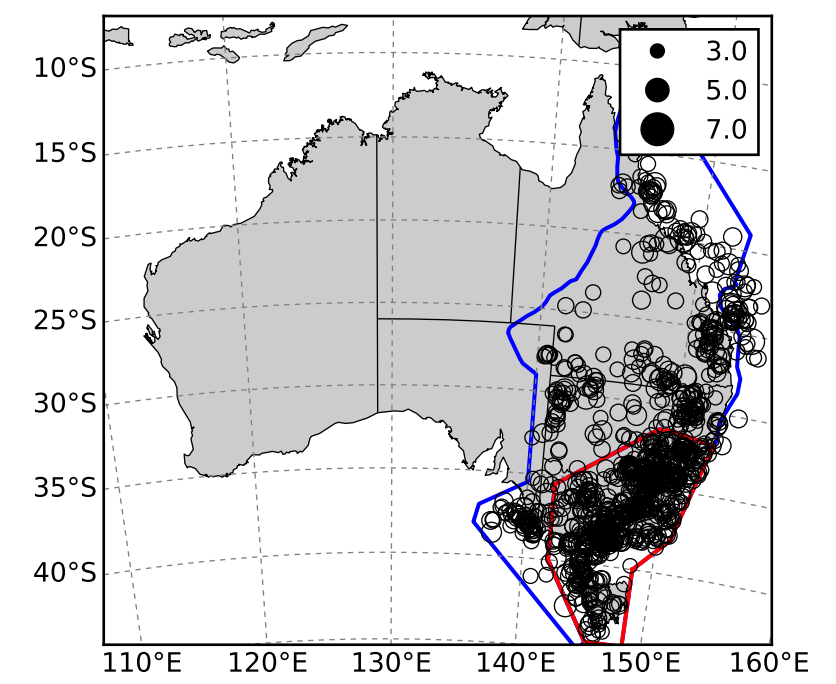
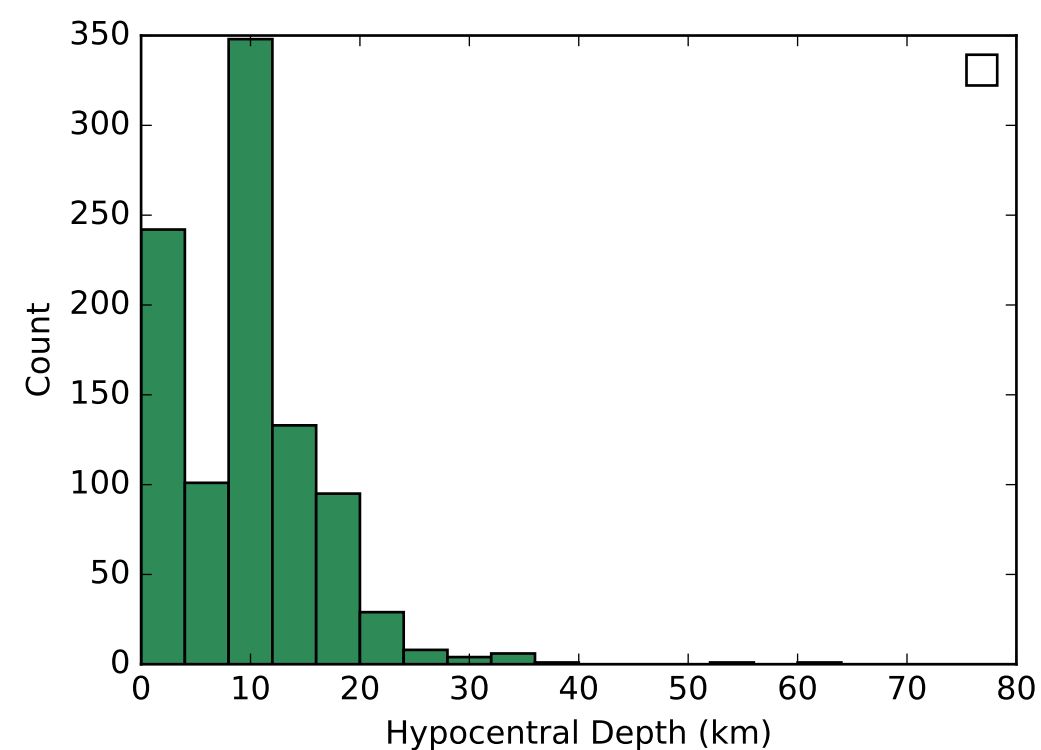
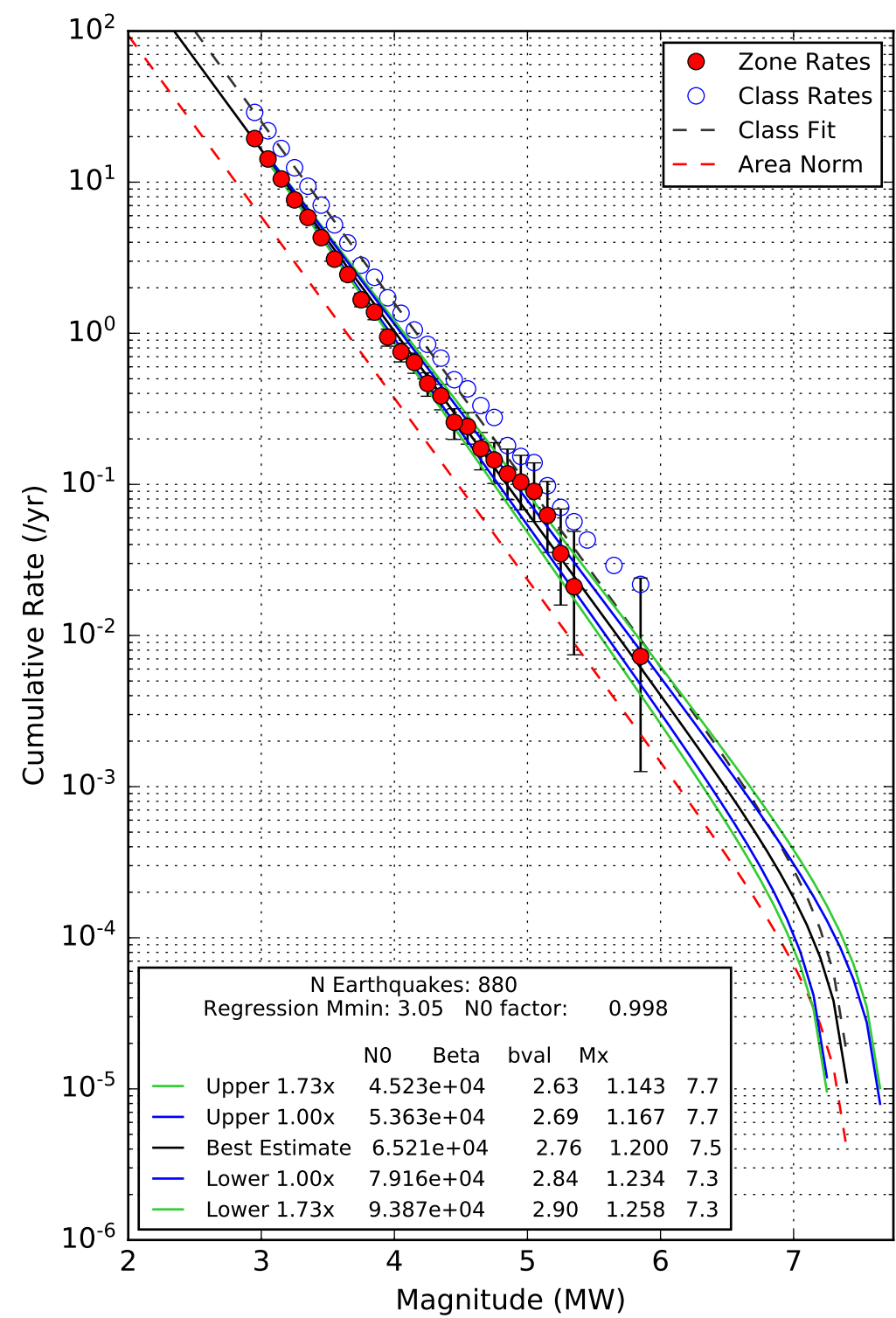
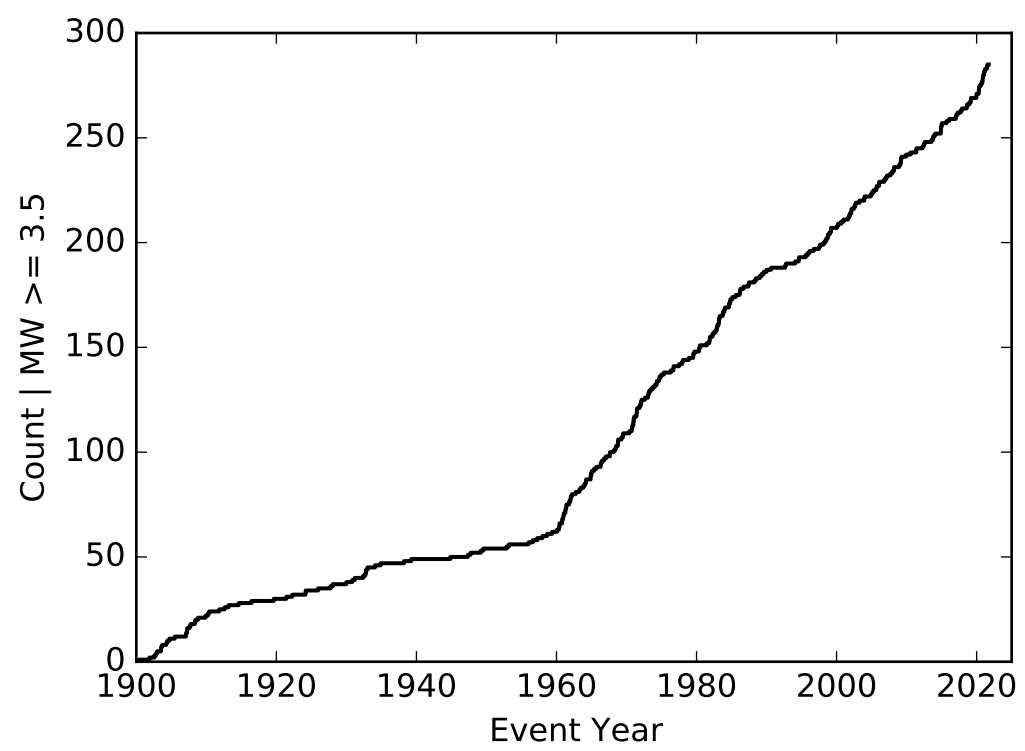
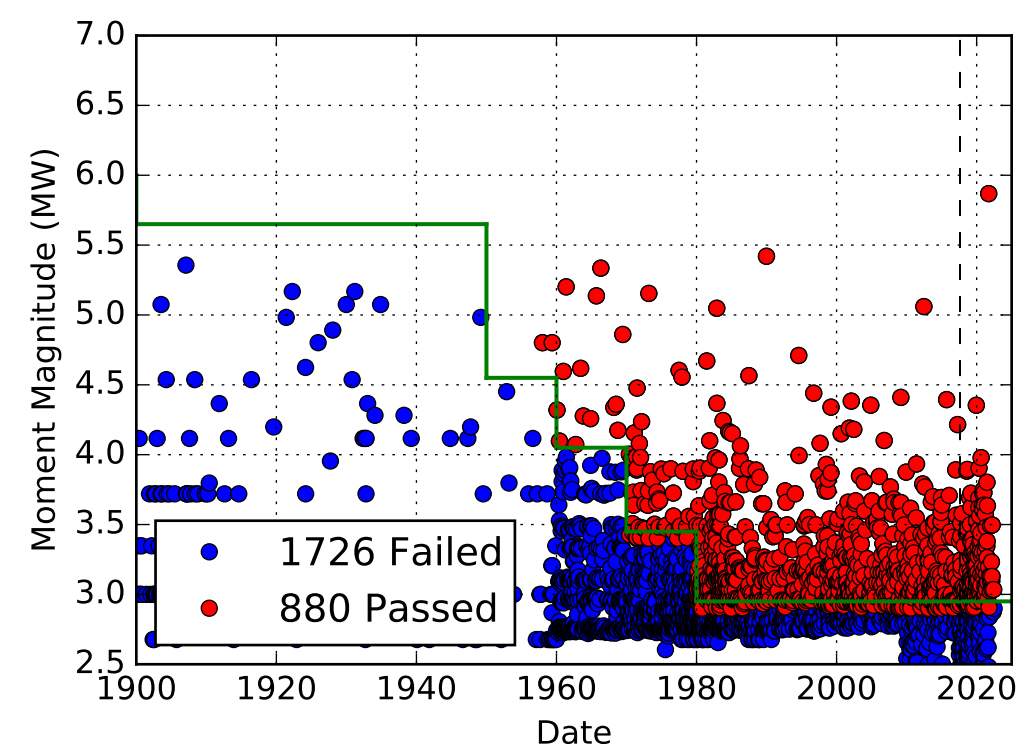
East Coast Sliver (ECS) - Class: 7.0



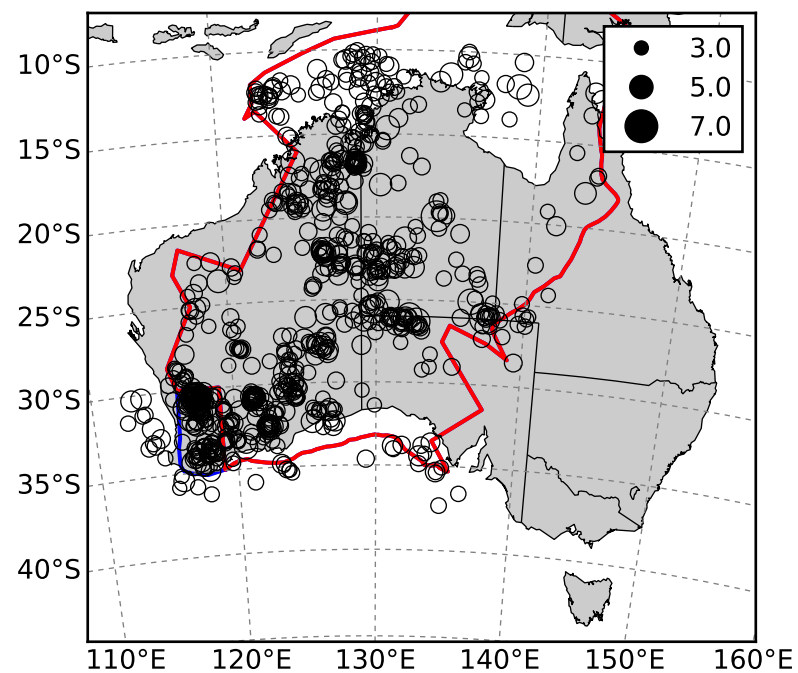
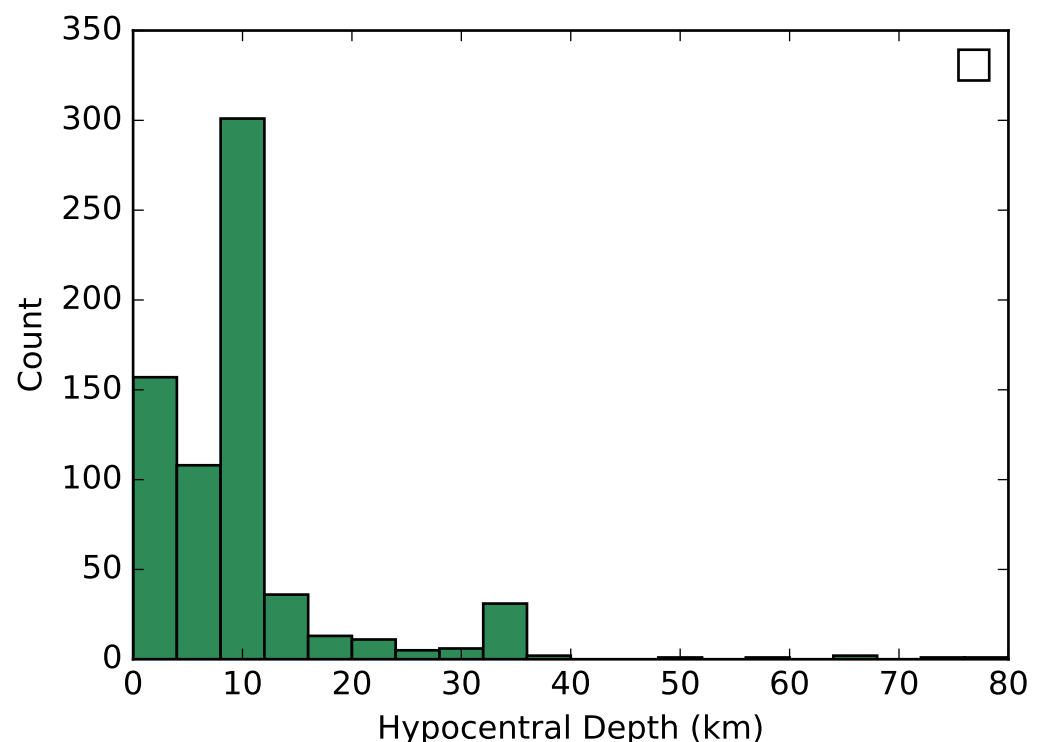
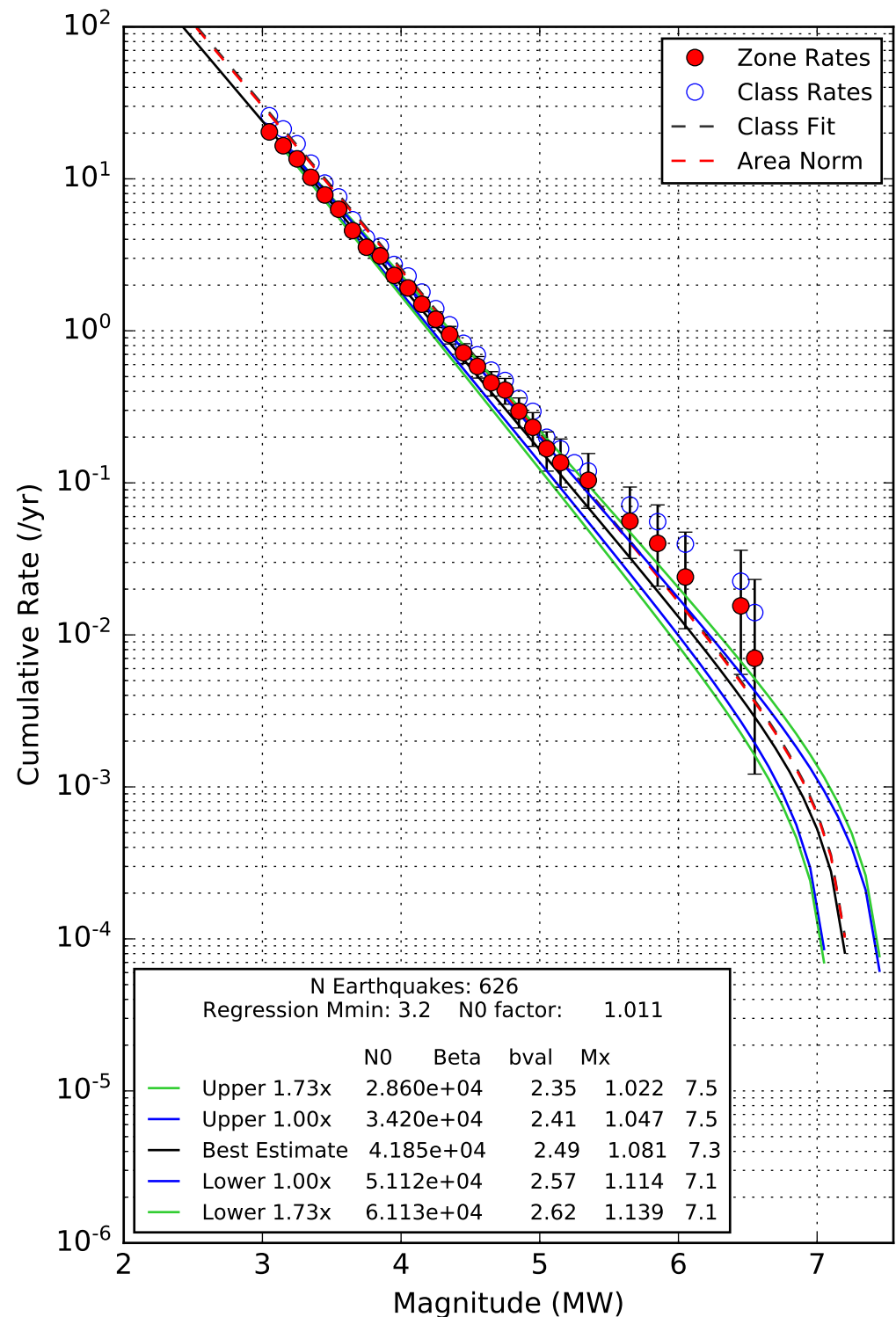
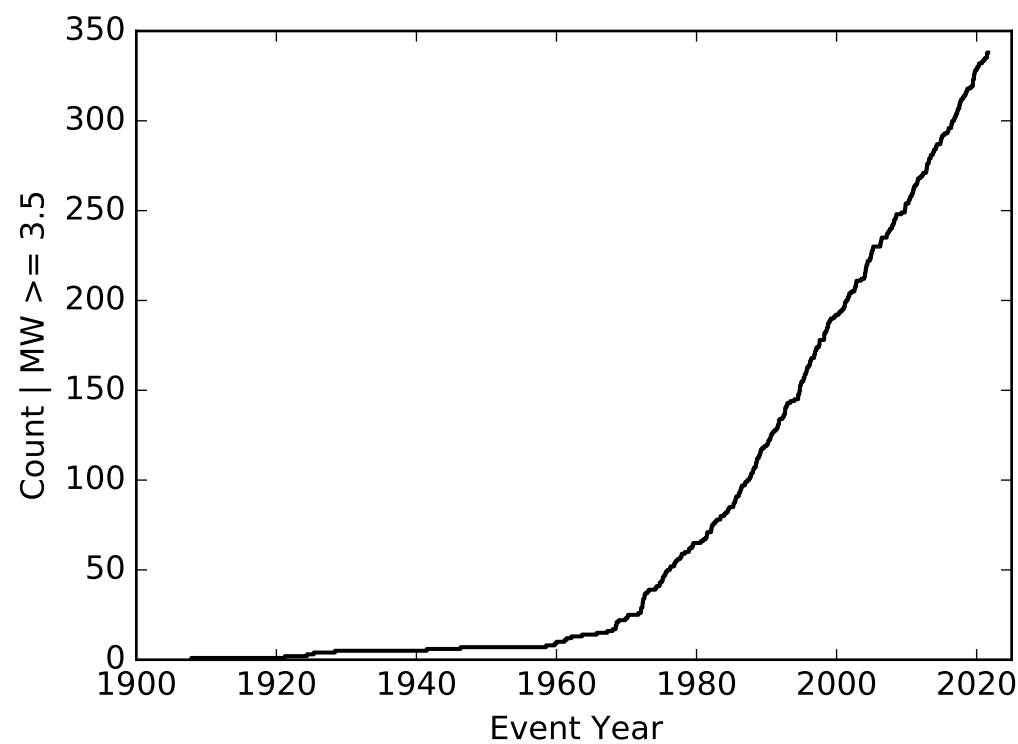
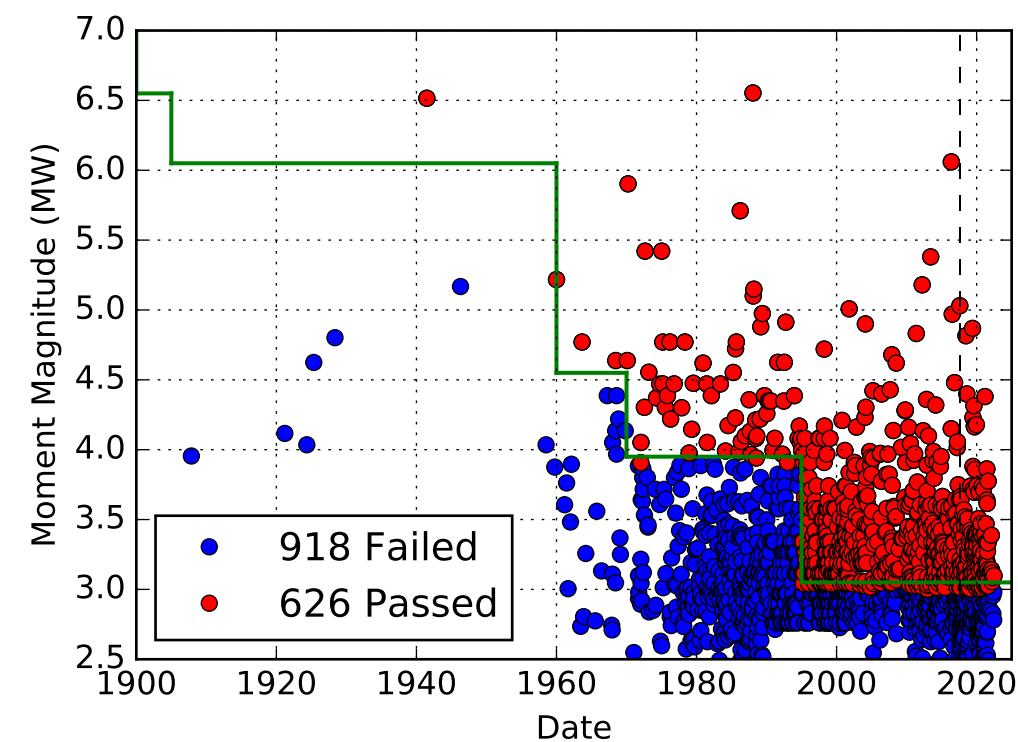
South Australia (SA) - Class: 2.0



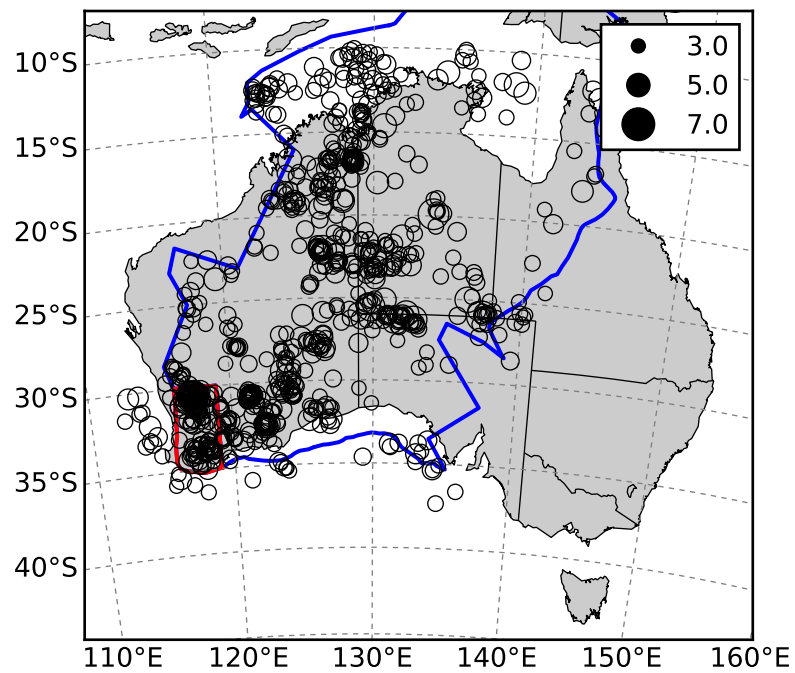
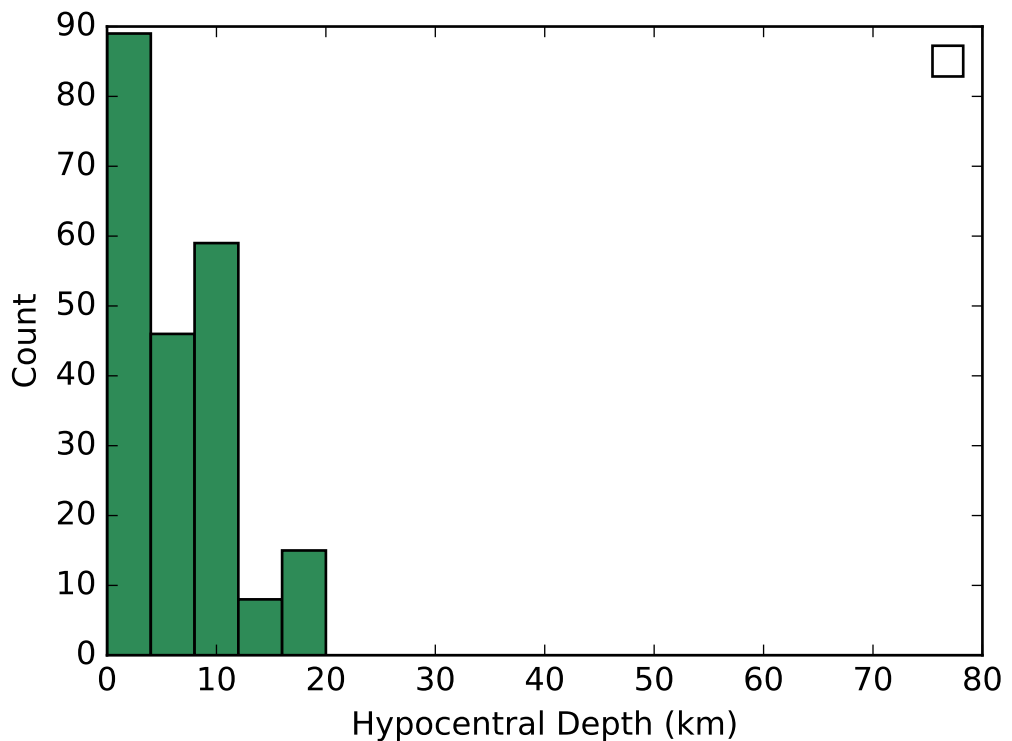
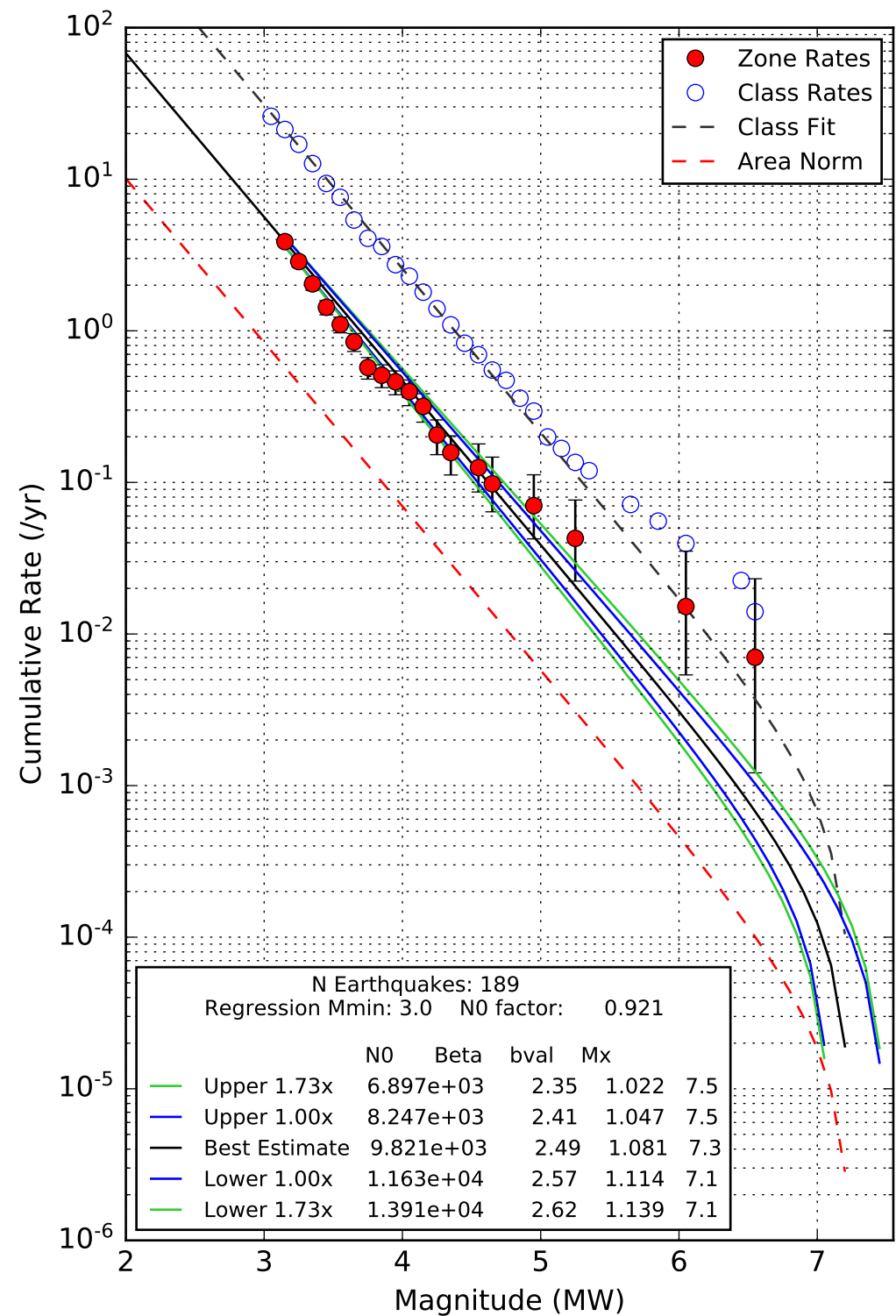
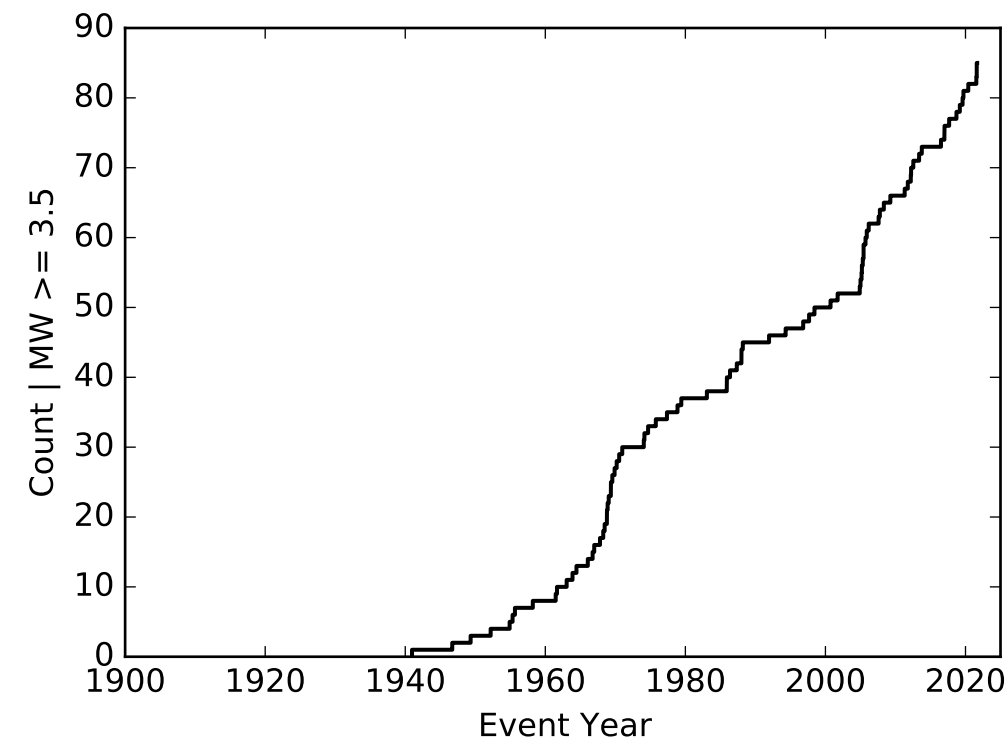
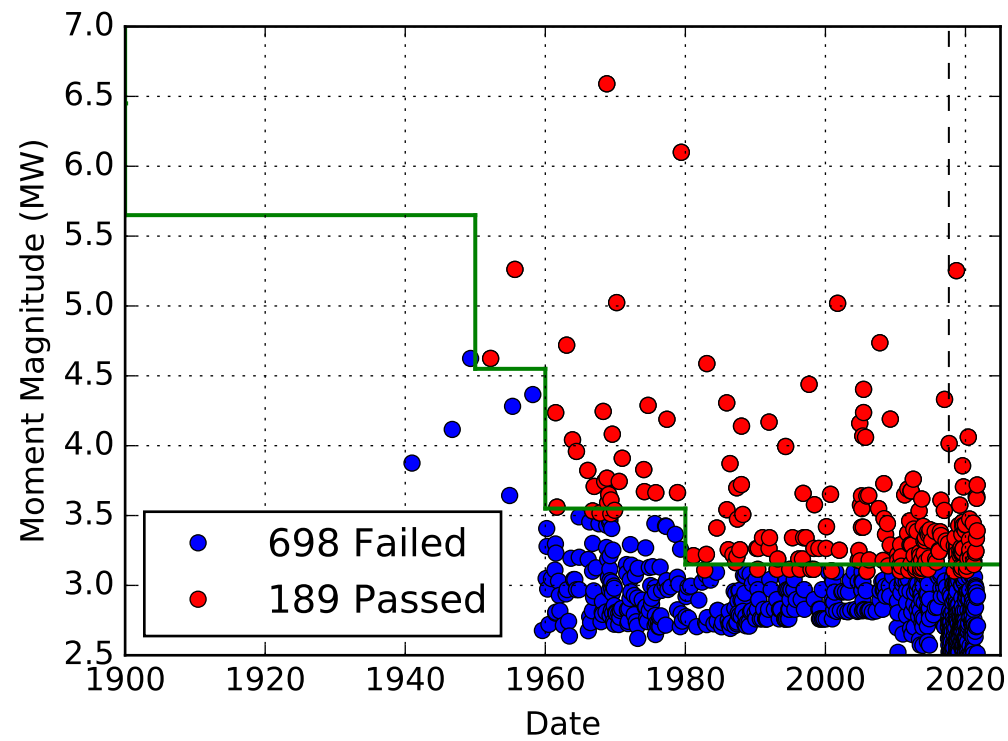
Southeastern Australia (SEA) - Class: 4.0



Center Australia Cratonic (NA_2) - Class: 1.0



Southwestern Australia (SWA) - Class: 1.0



Non-cratonic Australia (NA_3) - Class: 4.0

