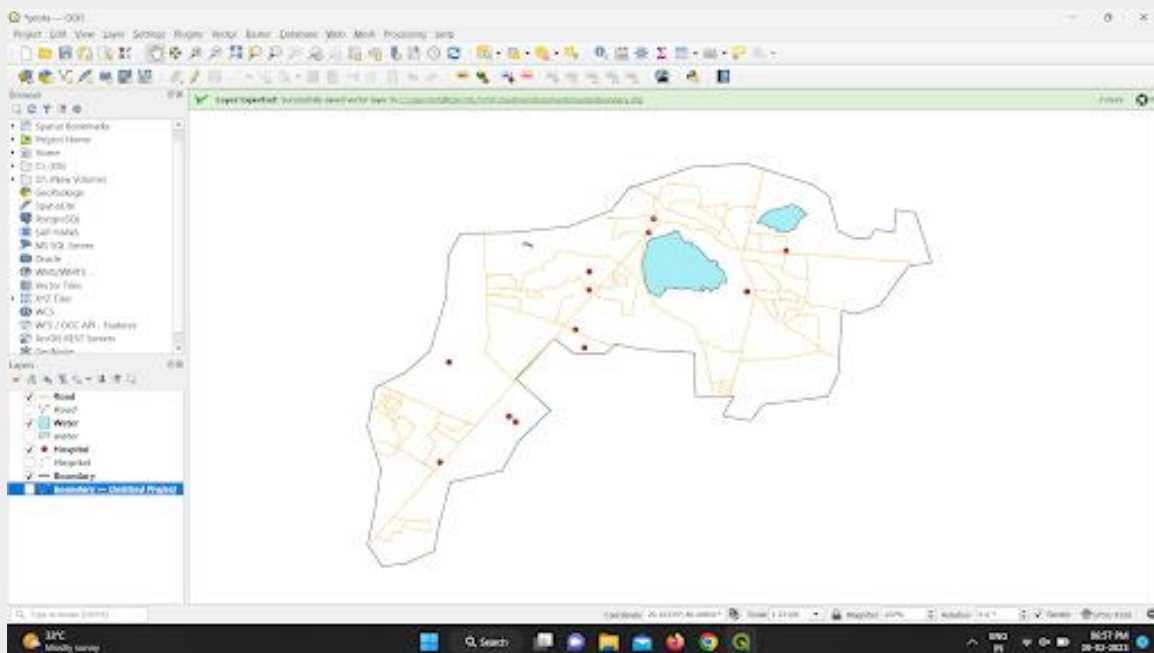


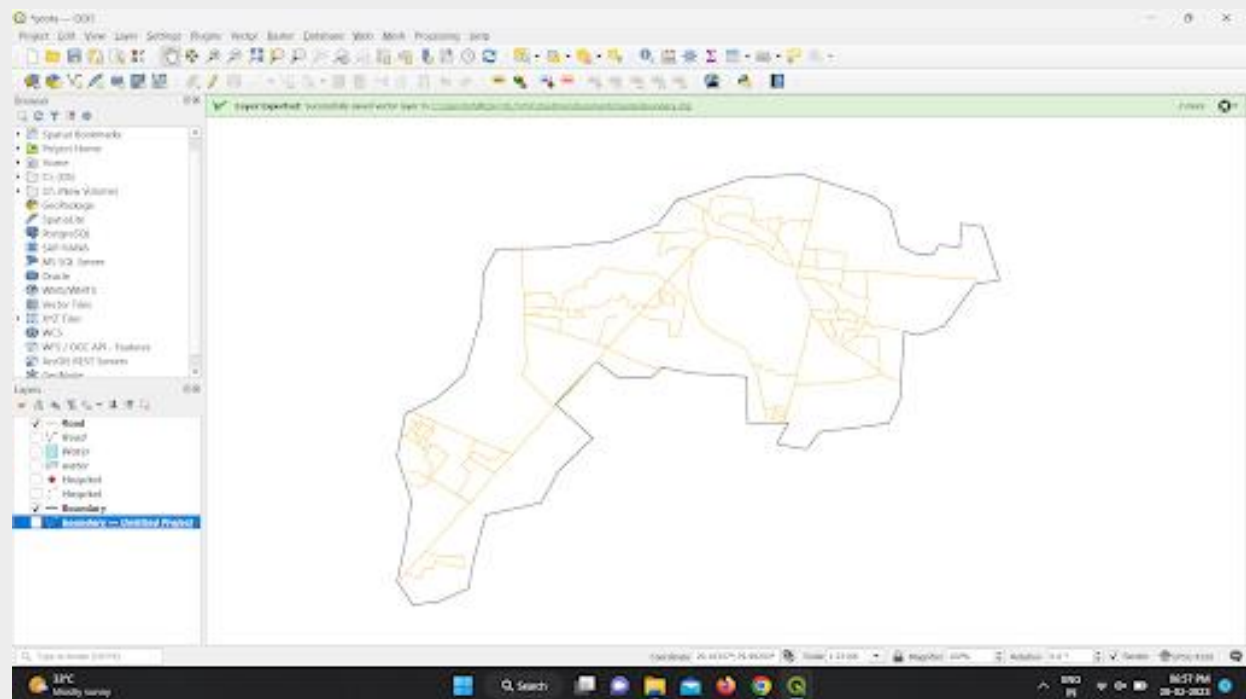
Geota Assignment-1

Aim: Collect Raster and vector data required for your project. Use QGIS to generate vector data from raster.

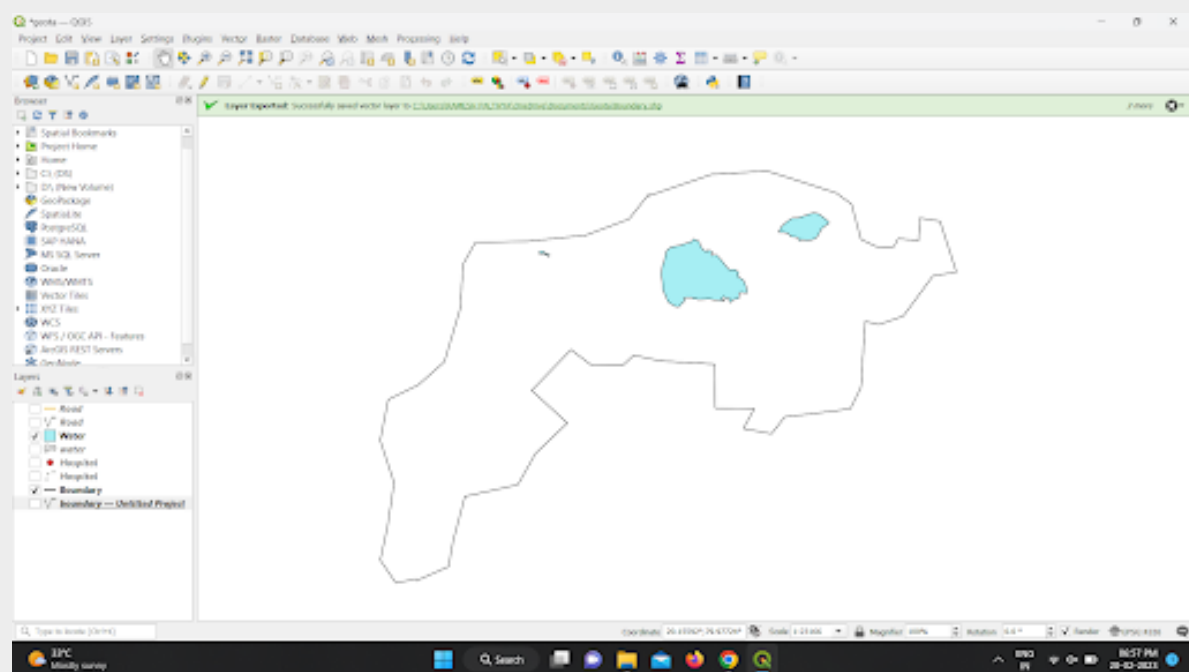
Results:



Road Layer:



Water Layer:



Hospital layer:

