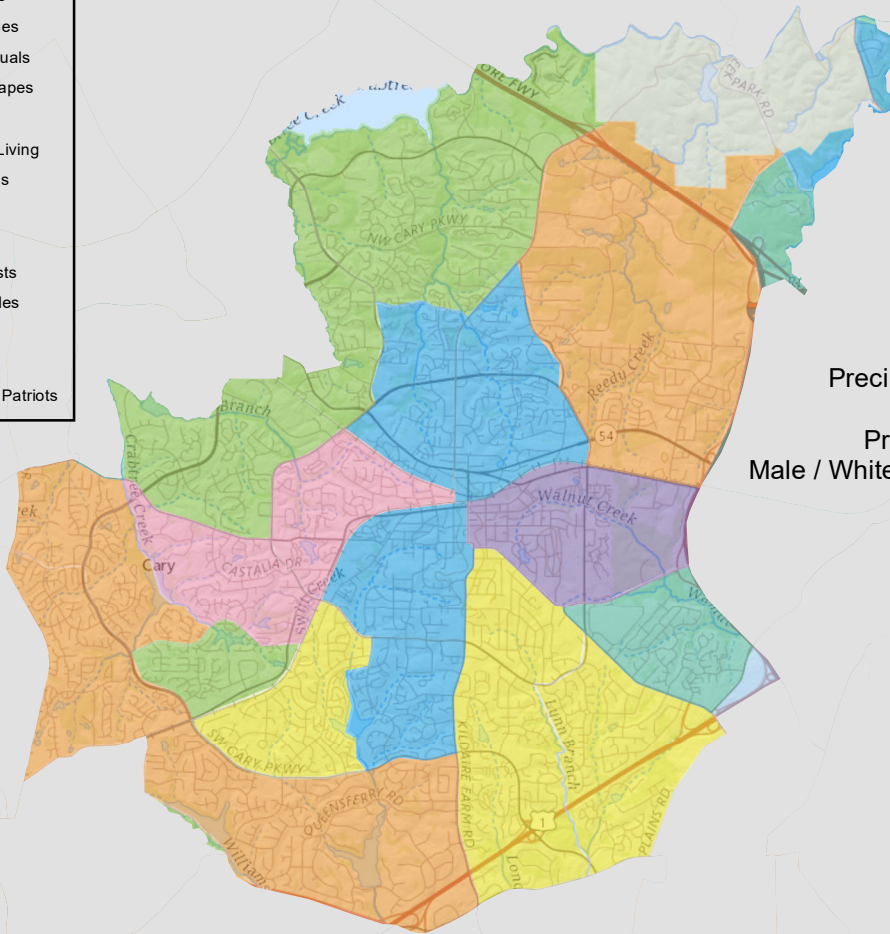


Wake County, NC Political Landscape

Precinct 04

Tapestry Segmentation

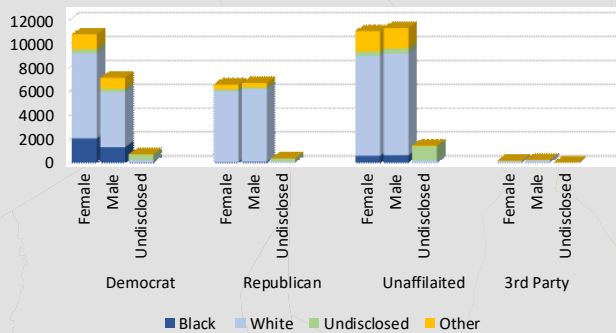
- L1: Affluent Estates
- L2: Upscale Avenues
- L3: Uptown Individuals
- L4: Family Landscapes
- L5: GenXurban
- L6: Cozy Country Living
- L7: Ethnic Enclaves
- L8: Middle Ground
- L9: Senior Styles
- L10: Rustic Outposts
- L11: Midtown Singles
- L12: Hometown
- L13: Next Wave
- L14: Scholars and Patriots



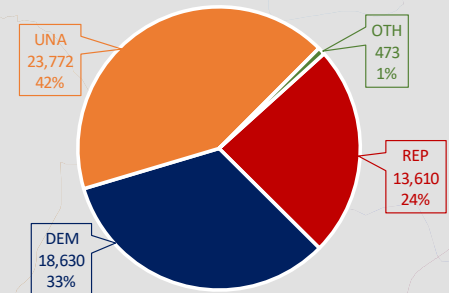
Precinct is 10% of County Voters.

Predominate Demographic:
Male / White / Unaffiliated / 'Affluent Estates' & 'Upscale Avenues'

Precinct 04: Voter Demographic



Precinct 04 - Party Distribution



1:100,000

Data Sources: NC State Board of Elections, <https://www.ncsbe.gov>, 2019 VRDB; NC OneMap, <https://www.nconemap.gov>, 2010 Census Blocks; ESRI, <https://www.esri.com/en-us/arcgis/products/tapestry-segmentation>, Tapestry Segmentaion 2019

Service Layer Credits: USGS The National Map: National Boundaries Dataset, 3DEP Elevation Program, Geographic Names Information System, National Hydrography Dataset, National Land Cover Database, National Structures Dataset, and National Transportation Dataset; USGS Global Ecosystems; U.S. Census Bureau TIGER/Line data; USFS Road Data; Natural Earth Data; U.S. Department of State Humanitarian Information Unit; and NOAA National Centers for Environmental Information, U.S. Coastal Relief Model. Data refreshed August, 2019.