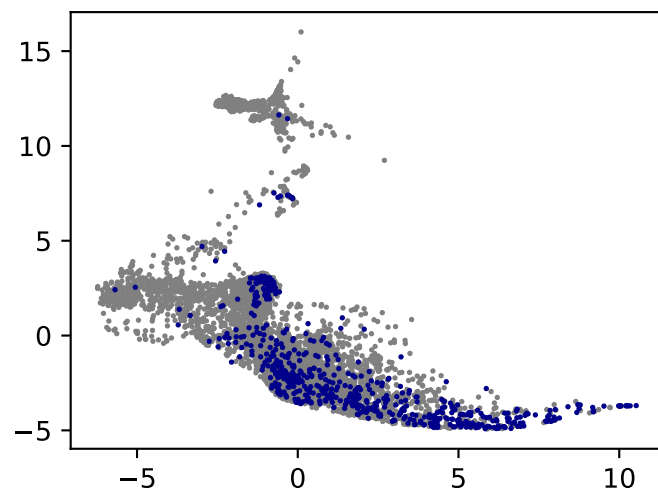
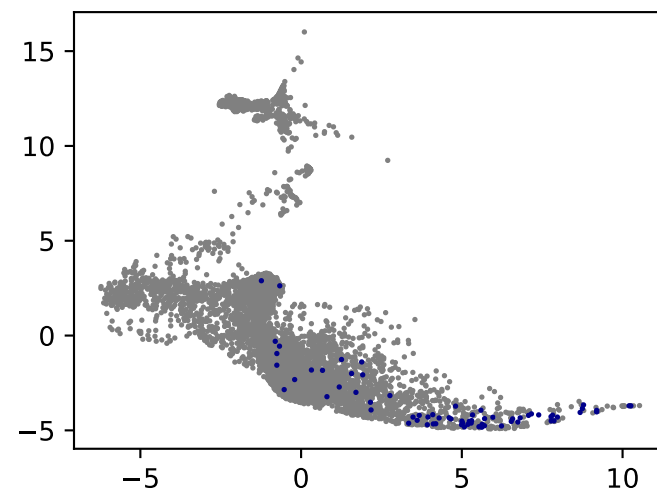


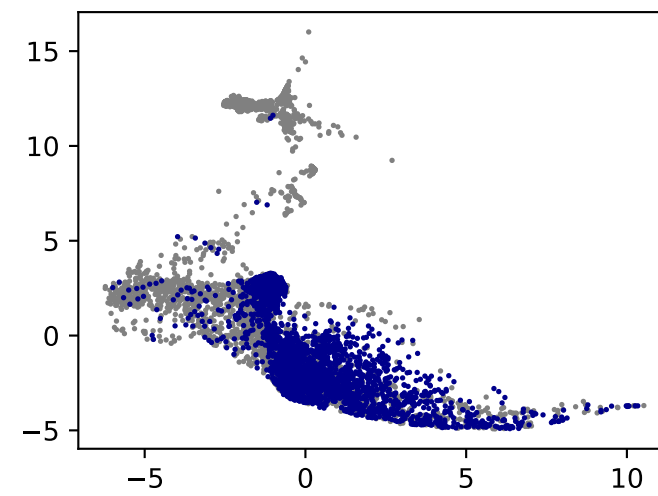
0 - Urban fabric



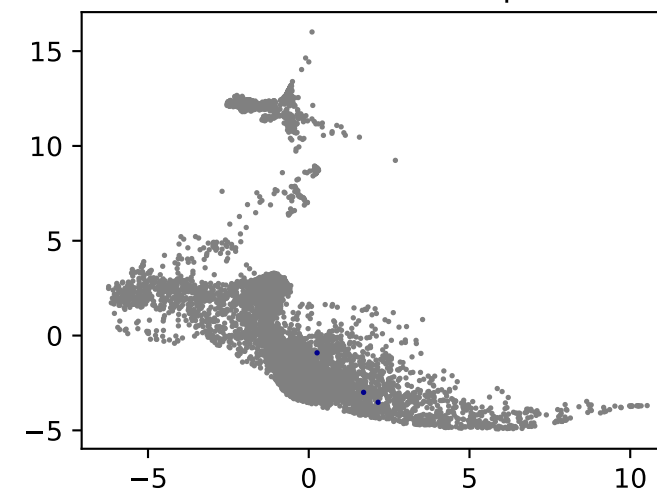
1 - Industrial or commercial units



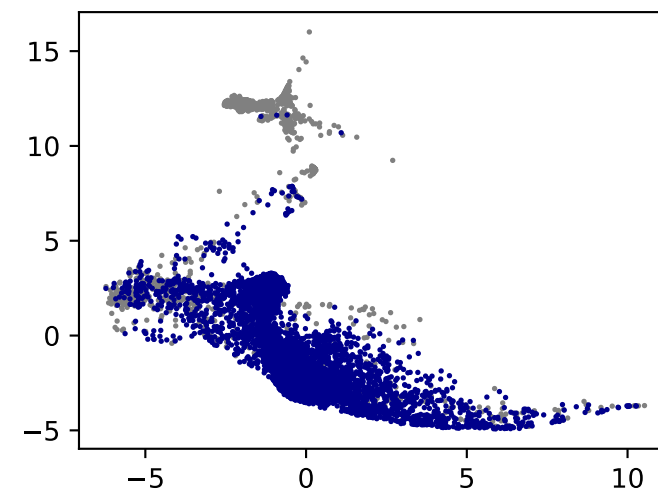
2 - Arable land



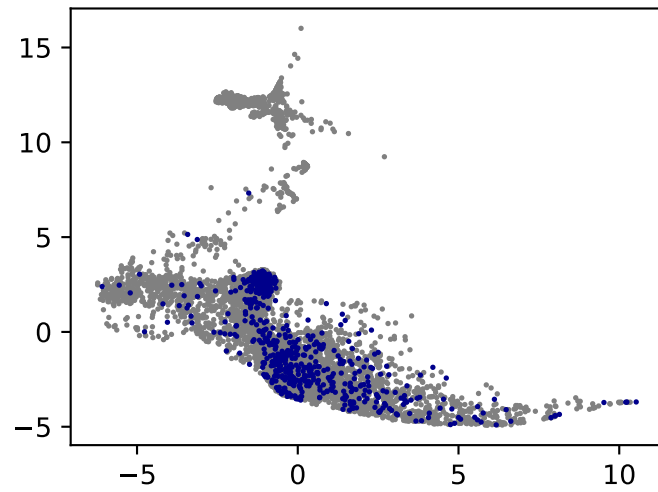
3 - Permanent crops



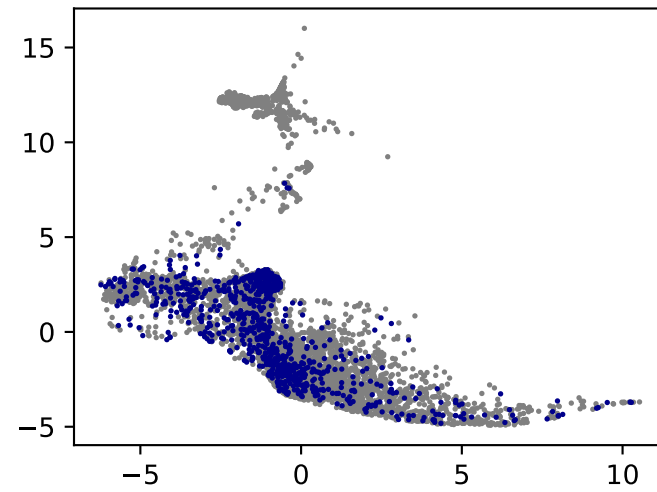
4 - Pastures



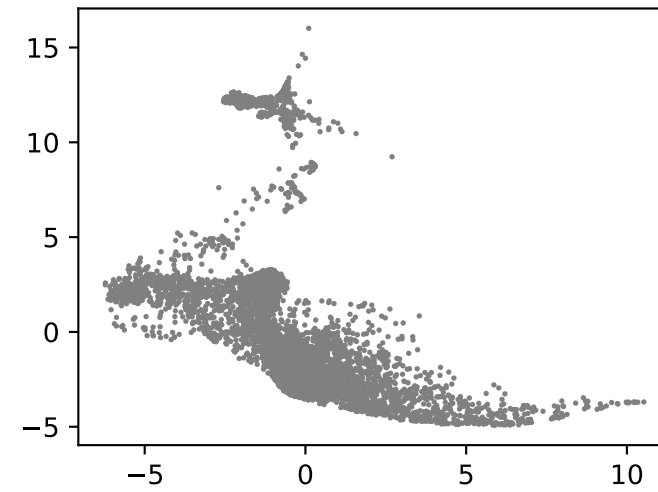
5 - Complex cultivation patterns



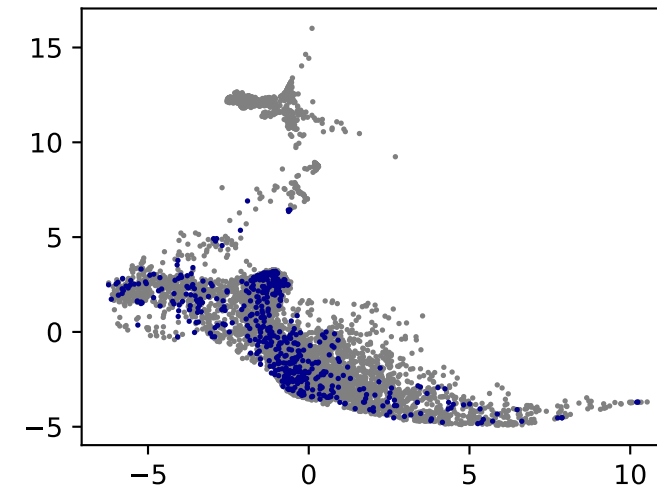
6 - Land principally occupied by agriculture, with significant areas of natural vegetation



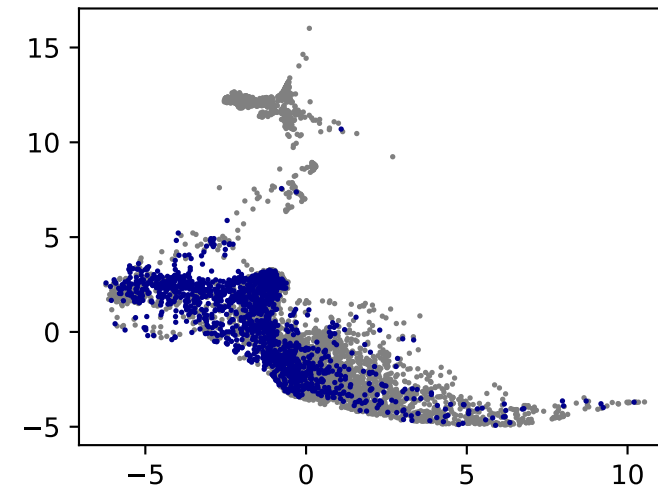
7 - Agro-forestry areas



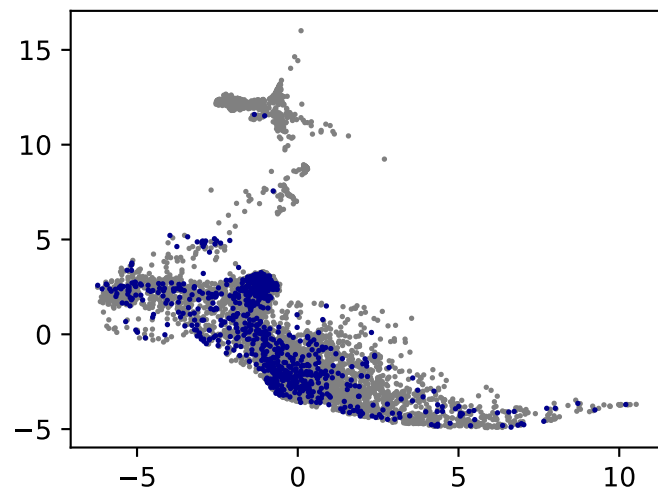
8 - Broad-leaved forest



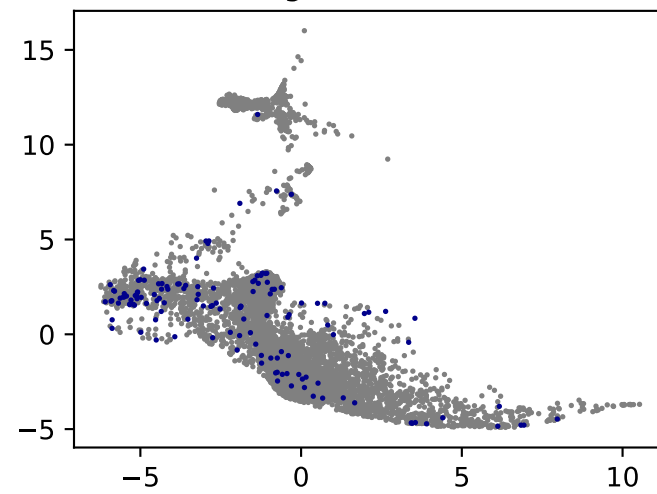
9 - Coniferous forest



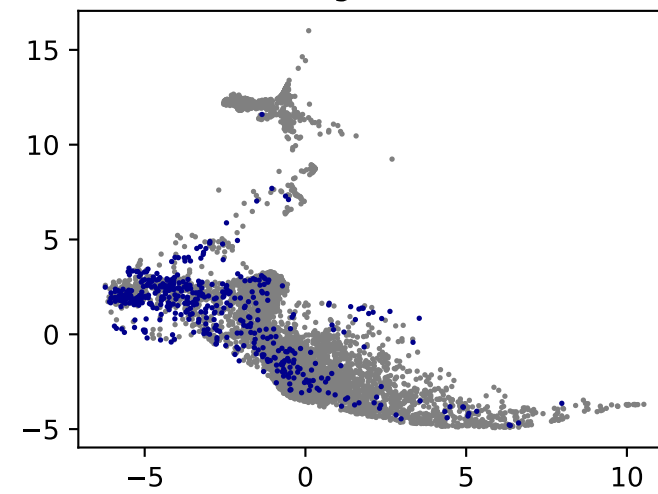
10 - Mixed forest



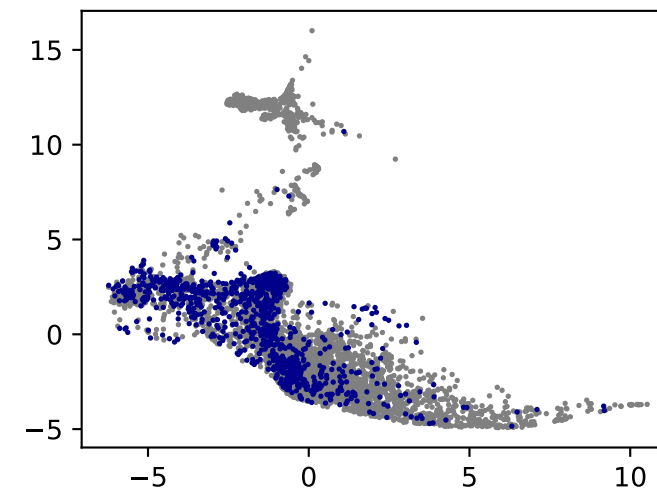
11 - Natural grassland and sparsely vegetated areas



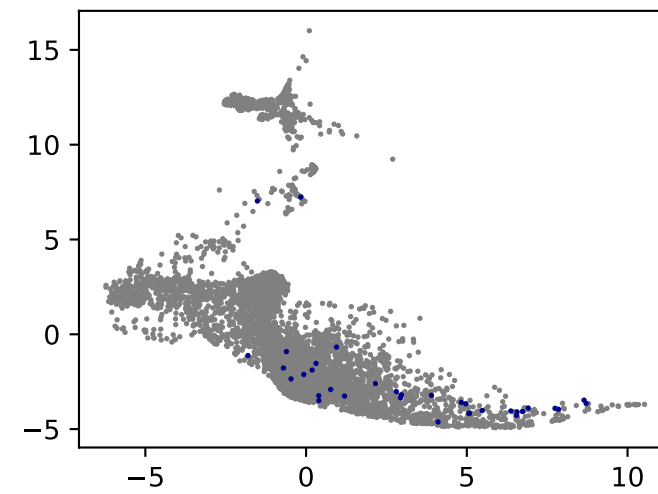
12 - Moors, heathland and sclerophyllous vegetation



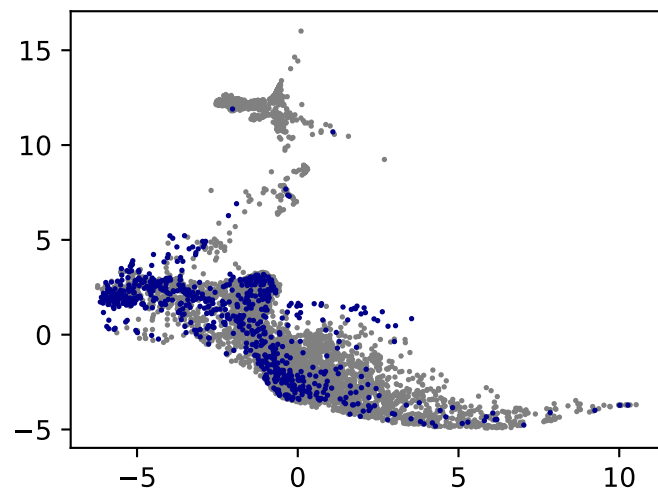
13 - Transitional woodland, shrub



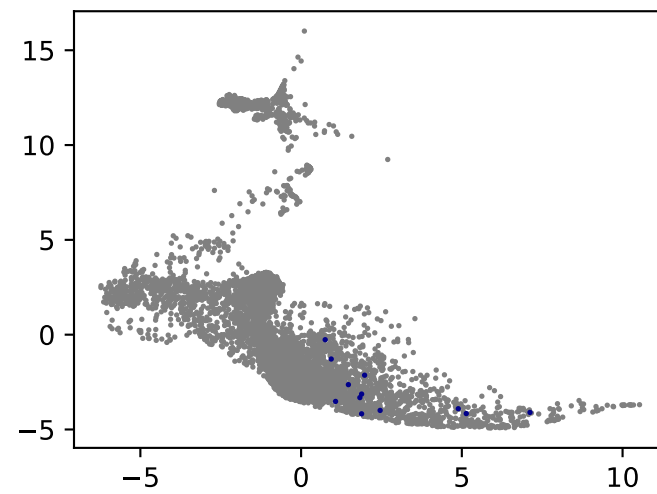
14 - Beaches, dunes, sands



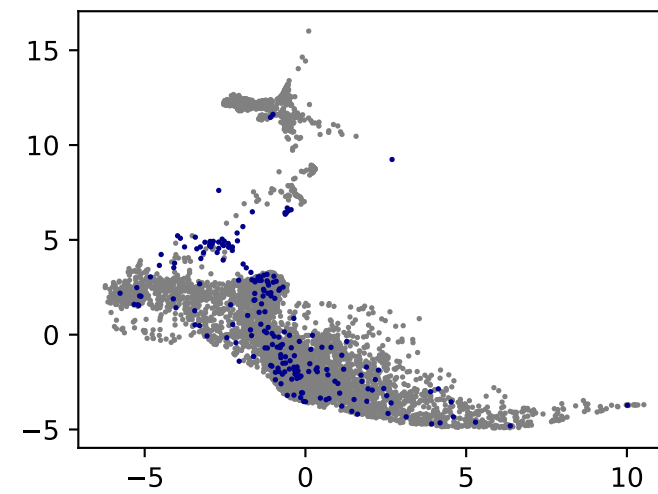
15 - Inland wetlands



16 - Coastal wetlands



17 - Inland waters



18 - Marine waters

