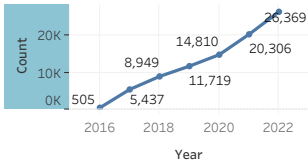
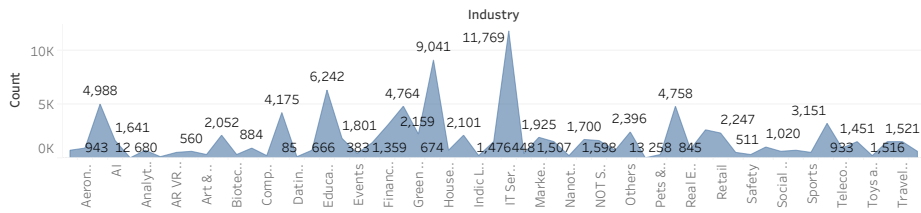


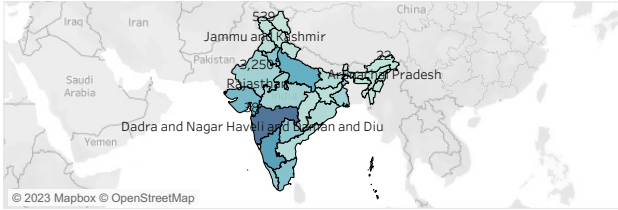
Year	Count
2016	505
2017	8,949
2018	5,437
2019	11,719
2020	14,810
2021	20,306
2022	26,369



Category	Count
Aeron.	4,988
AI	943
Anal.	1,641
AR VR	560
Art & Design	2,052
Biotech.	884
Comp.	85
Datin.	4,175
Educ.	6,242
Events	1,801
Financ.	383
Green	9,041
House.	2,159
Indus.	2,101
Indic.L.	1,476
IT Ser.	11,769
Market.	1,925
Nanot.	1,507
NOT S.	1,598
Others	2,396
Pets & Real E.	4,758
Retail	2,247
Safety	511
Social	1,020
Sports	3,151
Teleco.	933
Toys & Games	1,451
Travel	1,521



A map of India with its states and union territories highlighted in various shades of blue and green. Jammu and Kashmir is in the north, Ladakh to its west, and Chandigarh in the north. Dadra and Nagar Haveli and Diu are in the west. The map also shows neighboring countries like Pakistan, Iran, and China, and the Arabian Sea to the south.



Category	Count
Construction	4,175
Healthcare & Lifesciences	9,041
IT Services	11,769
Professional & Commercial Services	4,758
AVG(0.0)	51,430

