


 Lake Cumberland during 2019 Flooding
March 6th, 2019, 747 feet ASL

 Lake Cumberland during Late 2023
November 20th, 2023, 688 feet ASL

 Cumberland River before the Dam
1941 557 feet ASL

 Current US Route 127

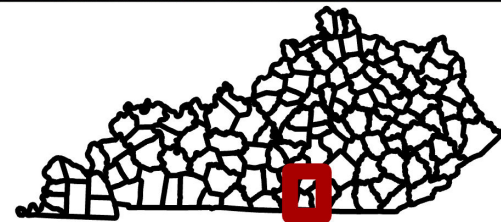
 New US Route 127

 Topography


Dam

 Concrete

 Earthfill



0 1.25 2.5 5 Miles



Planned construction from the
Kentucky Transportation Council
Made by Hayden Hancock, 2024