
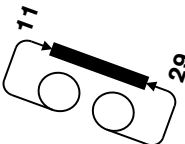

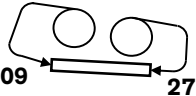

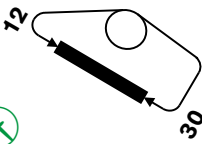

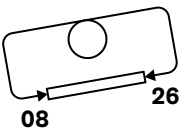




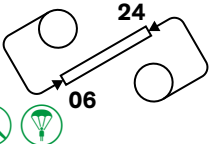
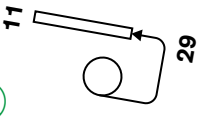
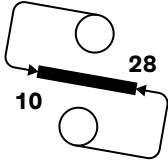
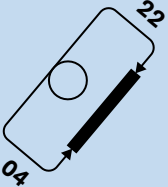
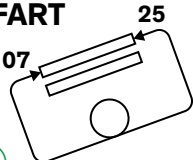
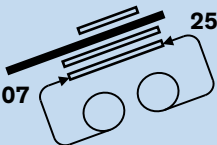
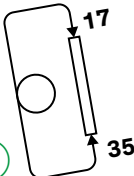
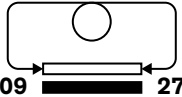

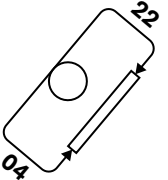
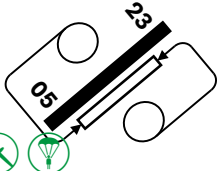
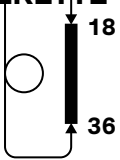

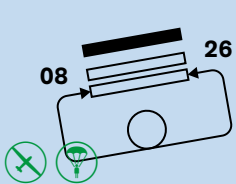
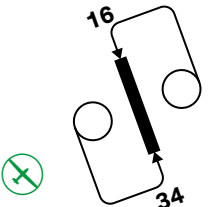
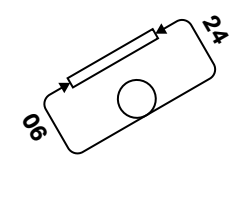
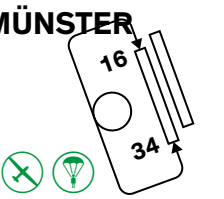
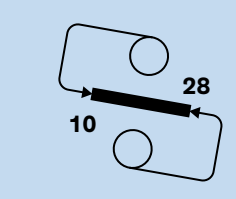

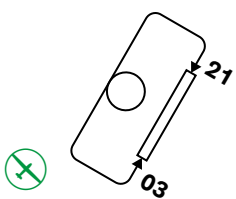
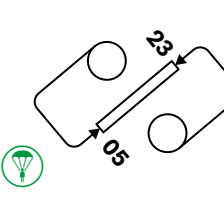
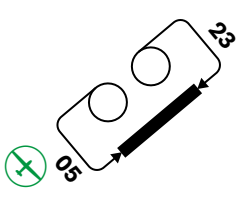
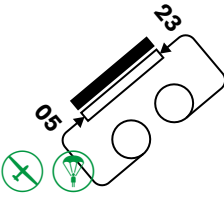
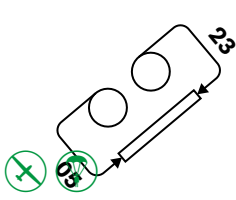
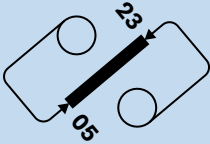
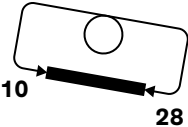
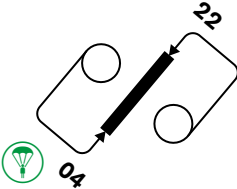
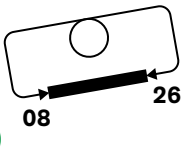
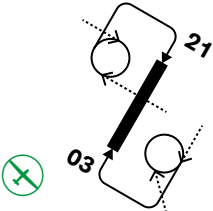
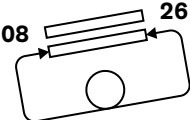
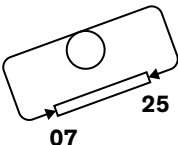


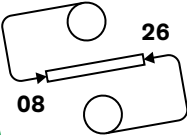
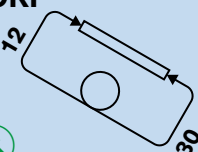
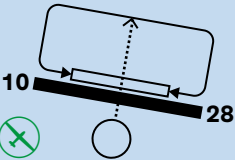
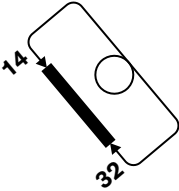
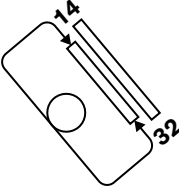

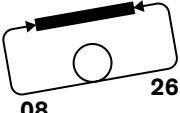
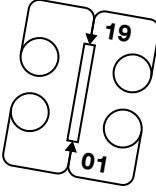

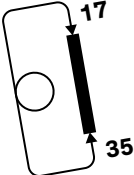


<p>ALPNACH 440M MSL 045° 37.633N / 006° 19.750E</p> <p>134.125 INFO 128.475 TWR</p> 	<p>AMBRI 988 MSL 045° 55.850N / 006° 06.383E</p> <p>118.525 AD</p> 
<p>AMLIKON 417M MSL 046° 11.516N / 006° 16.133E</p> <p>120.125 AD</p> 	<p>BAD RAGAZ 493M MSL 044° 31.083N / 005° 44.150E</p> <p>123.500 AD</p> 
<p>BELLECHASSE 433M MSL 044° 41.783N / 005° 09.250E</p> <p>122.375 AD</p> 	<p>BERN-BELP 510M MSL 044° 41.350N / 005° 24.550E</p> <p>123.125 ATIS 121.025 TWR 123.400 GLD</p> 
<p>BEX 493M MSL 045° 37.633N / 006° 19.750E</p> <p>123.500 AD</p> 	<p>BIEL-KAPPELEN 493 MSL 045° 55.850N / 006° 06.383E</p> <p>123.500 AD</p> 
<p>BIRRFELD 396M MSL 046° 11.516N / 006° 16.133E</p> <p>123.550 AD 119.825 GLD</p> 	<p>BRESSAUCOURT 568M MSL 044° 31.083N / 005° 44.150E</p> <p>122.050 AD</p> 
<p>BUOCHS 450M MSL 044° 41.783N / 005° 09.250E</p> <p>134.125 INFO 119.625 TWR</p> 	<p>BUTTWIL 723M MSL 044° 41.350N / 005° 24.550E</p> <p>122.150 AD</p> 

<p>COURTELARY 685M MSL 045° 37.633N / 006° 19.750E</p> <p>124.600 AD</p> 	<p>DITTINGEN 536 MSL 045° 55.850N / 006° 06.383E</p> <p>118.175 AD</p> 
<p>ECUVILLENS 700M MSL 046° 11.516N / 006° 16.133E</p> <p>120.625 AD</p> 	<p>EMMEN 427M MSL 044° 31.083N / 005° 44.150E</p> <p>134.125 INFO 120.425 TWR</p> 
<p>FRICKTAL-SCHUPFART 545M MSL 044° 41.783N / 005° 09.250E</p> <p>119.550 AD</p> 	<p>GRENCHE 430M MSL 044° 41.350N / 005° 24.550E</p> <p>121.100 ATIS 120.100 TWR 127.575 GLD</p> 
<p>GRUYÈRES 688M MSL 045° 37.633N / 006° 19.750E</p> <p>124.675 AD</p> 	<p>HAUSEN A/A 590 MSL 045° 55.850N / 006° 06.383E</p> <p>130.750 AD</p> 
<p>KÄGISWIL 465M MSL 046° 11.516N / 006° 16.133E</p> <p>134.125 INFO 128.475 TWR</p> 	<p>LA CÔTE 412M MSL 044° 31.083N / 005° 44.150E</p> <p>123.650 AD</p> 
<p>LANGENTHAL 480M MSL 044° 41.783N / 005° 09.250E</p> <p>119.400 AD</p> 	<p>LAUSANNE-LA BLÉCHERETTE 623M MSL 044° 41.350N / 005° 24.550E</p> <p>118.825 INFO 123.200 AD</p> 

<p>LES EPLATURES 1026M MSL 045° 37.633N / 006° 19.750E</p> <p>118.125 TWR</p> 	<p>LOCARNO 198 MSL 045° 55.850N / 006° 06.383E</p> <p>133.450 ATIS 134.825 TWR 122.475 GLD</p> 
<p>LODRINO 259M MSL 046° 11.516N / 006° 16.133E</p> <p>119.625 AD</p> 	<p>LOMMIS 469M MSL 044° 31.083N / 005° 44.150E</p> <p>119.300 AD</p> 
<p>LUZERN-BEROMÜNSTER 654M MSL 044° 41.783N / 005° 09.250E</p> <p>122.450 AD</p> 	<p>MEIRINGEN 577M MSL 044° 41.350N / 005° 24.550E</p> <p>130.150 TWR</p> 
<p>MOLLIS 447M MSL 045° 37.633N / 006° 19.750E</p> <p>134.825 AD</p> 	<p>MONTRICHER 664 MSL 045° 55.850N / 006° 06.383E</p> <p>133.200 AD</p> 
<p>MÔTIERS 732M MSL 046° 11.516N / 006° 16.133E</p> <p>126.650 AD</p> 	<p>MÜNSTER 1328M MSL 044° 31.083N / 005° 44.150E</p> <p>122.075 AD</p> 
<p>NEUCHÂTEL 435M MSL 044° 41.783N / 005° 09.250E</p> <p>123.600 AD</p> 	<p>OLTEN 416M MSL 044° 41.350N / 005° 24.550E</p> <p>118.775 AD</p> 

<p>PAYERNE 445M MSL 045° 37.633N / 006° 19.750E</p> <p>128.675 TWR</p> 	<p>RARON 636 MSL 045° 55.850N / 006° 06.383E</p> <p>126.975 AD</p> 
<p>REICHENBACH 723M MSL 046° 11.516N / 006° 16.133E</p> <p>127.700 AD</p> 	<p>SAANEN 1008M MSL 044° 31.083N / 005° 44.150E</p> <p>119.425 AD</p> 
<p>SAMEDAN 1707M MSL 044° 41.783N / 005° 09.250E</p> <p>136.600 ATIS 135.325 AFIS</p> 	<p>SAN VITTORE 265M MSL 044° 41.350N / 005° 24.550E</p> <p>122.075 ATIS</p> 
<p>SCHAFFHAUSEN 463M MSL 045° 37.633N / 006° 19.750E</p> <p>121.050 AD</p> 	<p>SCHÄNIS 416 MSL 045° 55.850N / 006° 06.383E</p> <p>120.600 AD</p> 
<p>SION 482M MSL 046° 11.516N / 006° 16.133E</p> <p>118.275 TWR</p> 	<p>SITTERDORF 506M MSL 044° 31.083N / 005° 44.150E</p> <p>118.350 AD</p> 
<p>SPECK-FEHRALTORF 536M MSL 044° 41.783N / 005° 09.250E</p> <p>120.350 AD</p> 	<p>ST. GALLEN-ALTENRHEIN 398M MSL 044° 41.350N / 005° 24.550E</p> <p>123.775 ATIS 135.425 TWR 120.175 GLD</p> 

<p>ST. STEPHAN 1007M MSL 044° 41.350N / 005° 24.550E</p> <p>120.050 AD</p> 	<p>THUN 560M MSL 044° 41.350N / 005° 24.550E</p> <p>123.250 GLD</p> 
<p>TRIENGEN 486M MSL 044° 41.350N / 005° 24.550E</p> <p>124.525 AD</p> 	<p>WANGEN-LACHEN 407M MSL 044° 41.350N / 005° 24.550E</p> <p>123.200 AD</p> 
<p>WINTERTHUR 457M MSL 044° 41.350N / 005° 24.550E</p> <p>134.975 AD</p> 	<p>YVERDON-LES-BAINS 433M MSL 044° 41.350N / 005° 24.550E</p> <p>131.125 AD</p> 
<p>ZWEISIMMEN 933M MSL 044° 41.350N / 005° 24.550E</p> <p>121.225 AD</p> 	

Flugplatzdaten Segelflug CH
Release: 0.11
2018-03-11

