
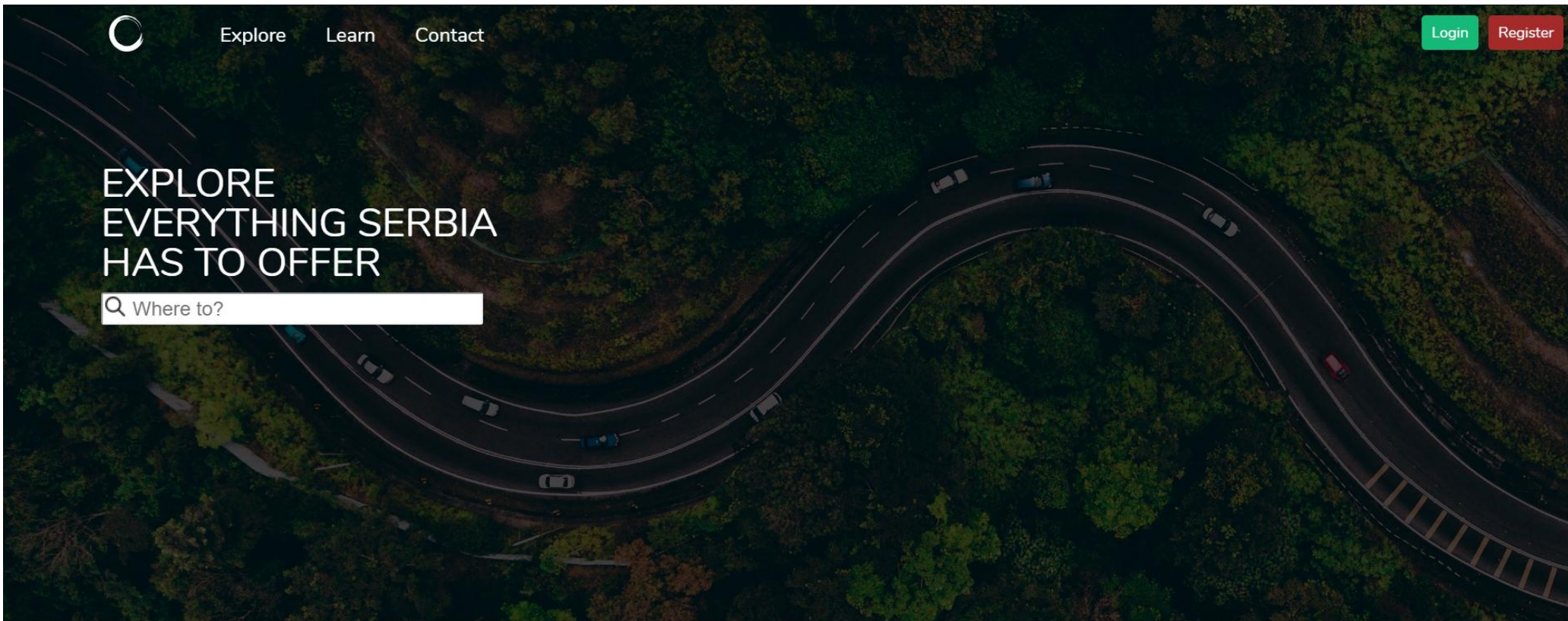


TravelSerbia

Miloš Stojić



Home page



POPULAR PLACES

PICK A CERTAIN DESTINATION AND GO AHEAD



Home page (Popular places)

POPULAR PLACES

PICK A CERTAIN DESTINATION AND GO AHEAD

ARANDJELOVAC

Arandjelovac je grad i opština u Srbiji. Nalazi se u podnožju planina Bukulja i Venčac na oko 255 m nadmorske visine, na 76 km od Beograda. Opština obuhvata dve gradske i 18 seoskih mesnih zajednica. U samom gradu nalazi se Bukovička banja. Administrativno pripada Šumadijskom okrugu sa sedištem u Kragujevcu. Prema poslednjem popisu iz 2002. godine u gradu je živelo 24.309 stanovnika, a na području opštine 48.129 stanovnika.

[Learn more](#)

2000 RSD

GOLIJA

1700 RSD

HOMOLJSKE PLANINE

1300 RSD


IZLET KABLAR

15000 RSD

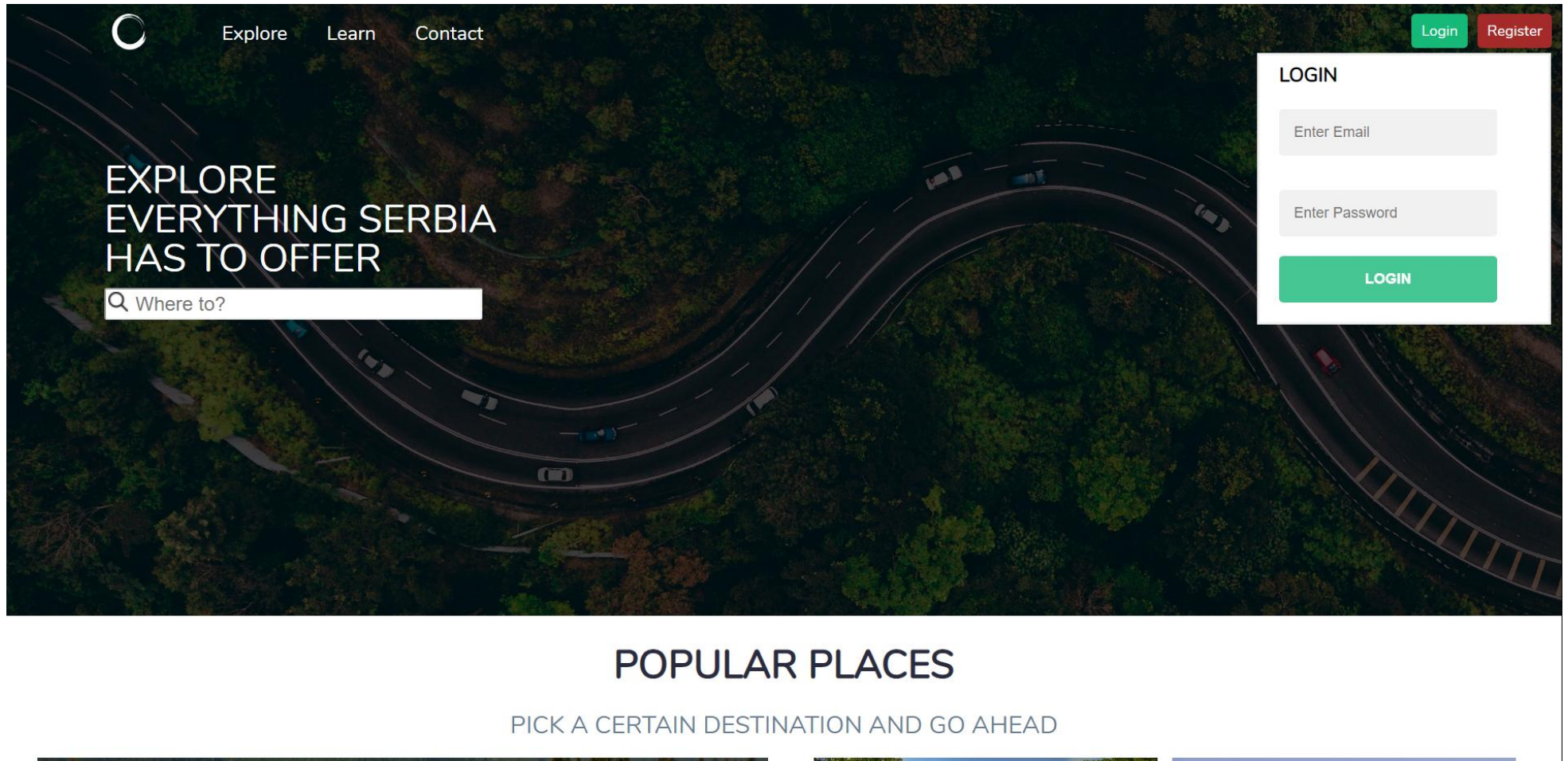
KOPAONIK

Home page (Our destinations)


OUR DESTINATIONS



Home page (Login popup for unauthorized users)




Home page (User authorized)



POPULAR PLACES

PICK A CERTAIN DESTINATION AND GO AHEAD



Home page (Trip recommendation for an authorized user according to his preferences)

RECOMMENDED FOR YOU



Register page

Register to TravelSerbia


Join us now and you will get best recommendations for your trip!

REGISTER

← Go back



Trip page (User unauthorized)



HOMOLJSKE PLANINE

SUMADIJSKI OKRUG, SRBIJA

👉 1700 RSD 📅 6 DAYS

🔍 ASK US

ABOUT TRIP

Vodimo Vas u predele Istočne Srbije gde otkrivamo lepote Homoljskih planina, manastira Gornjak, reke Mlave, banje Ždrela i uživamo u pogledu sa vrha Ježevca. Homoljske planine čine živopisni predeli Istočne Srbije i deo su Karpatsko-balkanskih planina a čuvene su po zanimljivim pećinama, drevnim legendama, običajima i mitovima, brojnim vodotocima, vodopadima, stenovitim planinskim vrhovima, raskošnim pašnjacima, planinskim vidikovcima...

DATE FROM: 2020-07-01

DATE TO: 2020-07-01

STATUS: ACTIVE

TYPE: WALKING TOUR

Trip page (User authorized and not enrolled for the trip)



IZLET UVAC
MACVANSKI OKRUG, SRBIJA

2300 RSD 6 DAYS

ENROLL

ASK US

PARTICIPANTS

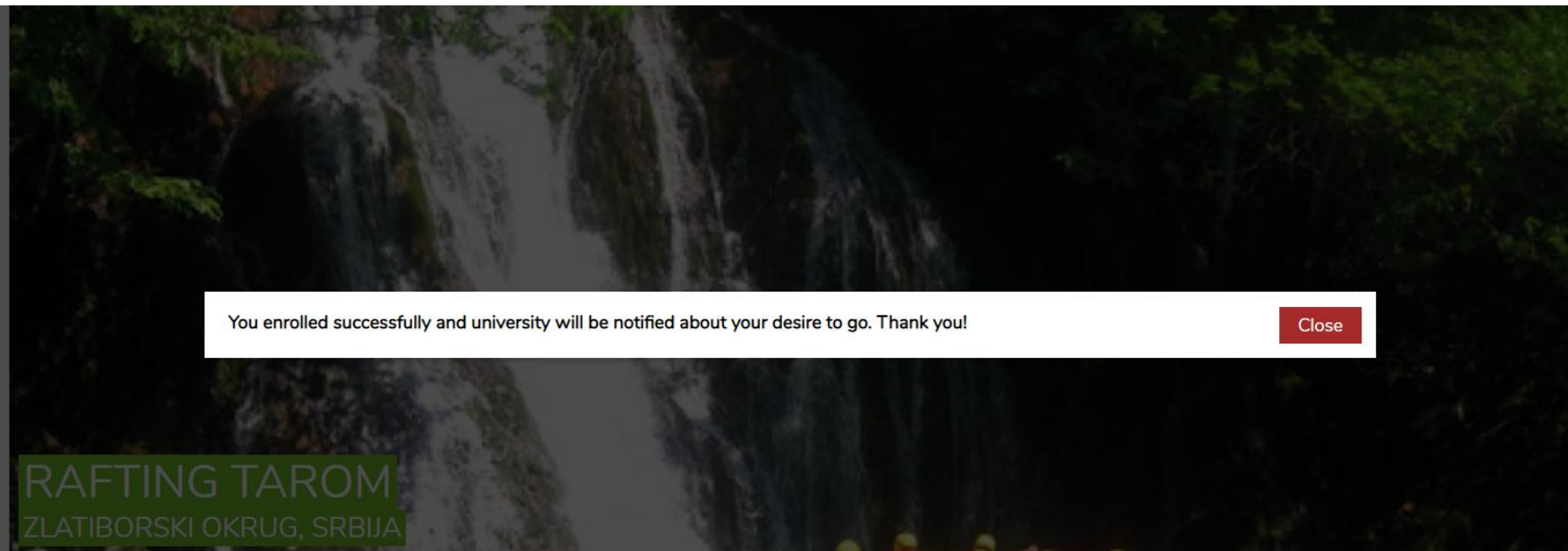
© VIOLETA KATVIC

ABOUT TRIP

Meandri Uvca su destinacija koja je u poslednjih par godina postala izuzetno popularna kako kod domaćih tako i kod stranih turista i to sa veoma dobrim razlogom. Snaga prirode je pokazala svu svoju moć upravo na tom mestu. Priroda je iskoristila svoje umeće da napravi okruženje koje ostavlja bez daha.

DATE FROM:	2020-07-01	DATE TO:	2020-07-01
STATUS:	ACTIVE	TYPE:	WALKING TOUR

Trip page (User authorized and has just signed up for the trip)



You enrolled successfully and university will be notified about your desire to go. Thank you!

[Close](#)


RAFTING TAROM
ZLATIBORSKI OKRUG, SRBIJA

🏆 18000 RSD 📅 6 DAYS

🔍 ASK US

PARTICIPANTS		ABOUT TRIP	
© VIKTOR STOJKOVIC		TARA – se nalazi u zapadnom delu Srbije i pripada unutrašnjem pojasu Dinarida i zauzima površinu od 183km2. Dužina Tare je 50km, a širina 22km i ima prosečnu nadmorsku visinu od 1200m. Najviši vrh je Kozji rid sa 1591m. Pripada grupi podrinjskih Planina i ima složenu geološku prošlost i raznoliku petrografsku građu.	
DATE FROM:	2020-08-01	DATE TO:	2020-08-06
STATUS:	ACTIVE	TYPE:	RAFTING

Trip page (User authorized and already enrolled for trip)



1700 RSD 6 DAYS

ASK US

PARTICIPANTS

VIKTOR BOJANIC
MILOS STOJICIC

ABOUT TRIP

Vodimo Vas u predele Istočne Srbije gde otkrivamo lepote Homoljskih planina, manastira Gornjak, reke Mlave, banje Ždrela i uživamo u pogledu sa vrha Ježevca. Homoljske planine čine živopisni predeli Istočne Srbije i deo su Karpatsko-balkanskih planina a čuvene su po zanimljivim pećinama, drevnim legendama, običajima i mitovima, brojnim vodotocima, vodopadima, stenovitim planinskim vrhovima, raskošnim pašnjacima, planinskim vidikovcima...


DATE FROM: 2020-07-01

DATE TO: 2020-07-01


STATUS: ACTIVE


TYPE: WALKING TOUR


User profile page



MILOS STOJICIC

 AS.STOJICIC@GMAIL.COM

 069 2605 525

 KNEZA MIHAJLA 15

ACCOUNT SETTINGS

NAME

SURNAME

EMAIL

PHONE

ADRESS

PREFERENCES

AVERAGE BUDGET

SAVE IT

Milos

Stojicic

as.stojicic@gmail.com

069 2605 525

Kneza Mihajla 15

Walking tour




1000

SAVE PROFILE

← Go back

User history page

YOUR ACTIVE AND PAST TRIPS:

	<div><div>ZLATIBOR</div><div>ZLATIBORSKI OKRUG, SRBIJA</div><div>DONE</div></div>	<div>YOUR RATING</div> <div></div>
	<div><div>VRNJAČKA BANJA</div><div>RASKI OKRUG, SRBIJA</div><div>ACTIVE</div></div>	

Admin panel (search trips)

ADMIN PANEL

FIND TRIP

← Go back

Admin panel (Change trip information)

ADMIN PANEL

NAME	<input type="text" value="Homoljske planine"/>
TEXT	<input type="text" value="Vodimo Vas u predele Istočne Srbije gde otk"/>
STATUS	<input type="text" value="ACTIVE"/>
TYPE	<input type="text" value="Walking tour"/>
PRICE	<input type="text" value="1700"/>
LOCATION	<input type="text" value="Sumadijski okrug, Srbija"/>
IMAGE URL	<input type="text" value="hp.jpg"/>
DATE FROM	<input type="text" value="07 / 01 / 2020"/>
DATE TO	<input type="text" value="07 / 01 / 2020"/>

SAVE TRIP

← Go back