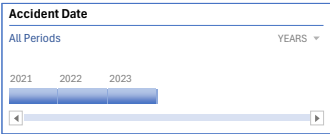


Sum of Number_of_Casualties
417883



Urban_or_Rural...
Rural
Urban

Row Labels	Sum of Number_of_Casualties
Fatal	7135
Serious	59312
Slight	351436
Grand Total	417883

Fatal Severity		
Fatal	7135	1.7%
Other	410748	98.3%



Serious Severity		
Serious	59312	14.2%
Other	358571	85.8%



Slight Severity		
Slight Severity	351436	84.1%
Other	66447	15.9%



Row Labels	Sum of Number_of_Casualties
Agricultural vehicle	1032
Cars	333485
Buses	12798
Vans	33472
Bikes	33672
Others	3424
Grand Total	417883

Car Casualties		
1032 Car	333485	79.8%
333485 Others	84398	20.2%





ROAD ACCIDENT DASHBOARD

Total Casualties : **417883**

Fatal Casualties

7135

1.7%

Serious Casualties

59312

14.2%

Slight Casualties

351436

84.1%

Car Casualties

33348

79.8%

Total Casualties by Vehicle type

 **333485**

 **12798**

 **33672**

 **33472**

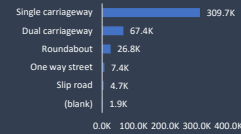
 **1032**

Others 3424

2021 vs 2022 monthly casualties



Casualties by Road type



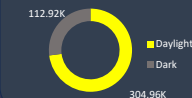
Casualties by Road Surface



Casualties by Location



Casualties by Light condition



Filter Panel

Accident Date

All Periods

YEARS



Urban_or_Rural_Area

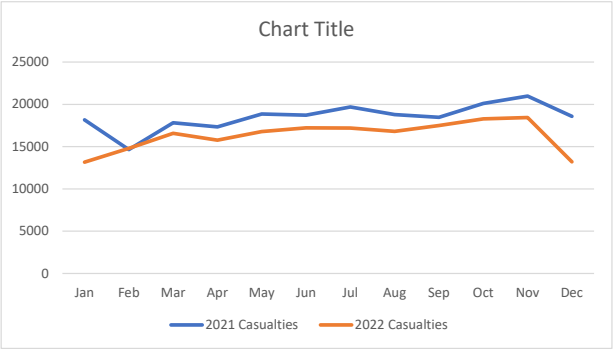
☐ Rural

☐ Urban

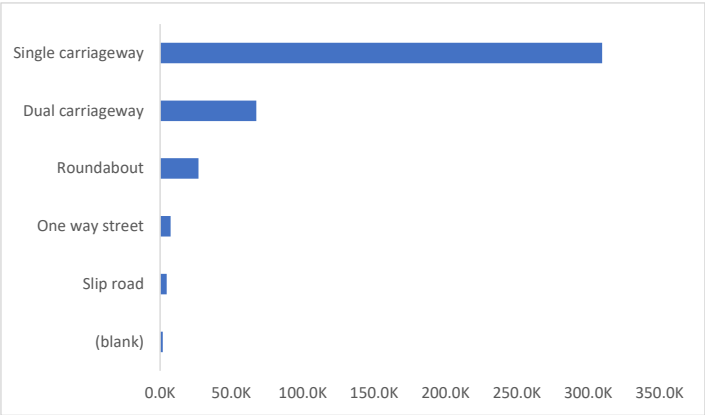
Year	2021
Row Labels	Sum of Number_of_Casualties
Jan	18173
Feb	14648
Mar	17815
Apr	17335
May	18852
Jun	18728
Jul	19682
Aug	18797
Sep	18456
Oct	20109
Nov	20975
Dec	18576
Grand Total	222146

Year	2022
Row Labels	Sum of Number_of_Casualties
Jan	13163
Feb	14804
Mar	16575
Apr	15767
May	16775
Jun	17230
Jul	17201
Aug	16796
Sep	17500
Oct	18287
Nov	18439
Dec	13200
Grand Total	195737

Month	2021 Casualties	2022 Casualties
Jan	18173	13163
Feb	14648	14804
Mar	17815	16575
Apr	17335	15767
May	18852	16775
Jun	18728	17230
Jul	19682	17201
Aug	18797	16796
Sep	18456	17500
Oct	20109	18287
Nov	20975	18439
Dec	18576	13200




Row Labels	Sum of Number_of_Casualties
(blank)	1.9K
Slip road	4.7K
One way street	7.4K
Roundabout	26.8K
Dual carriageway	67.4K
Single carriageway	309.7K
Grand Total	417883

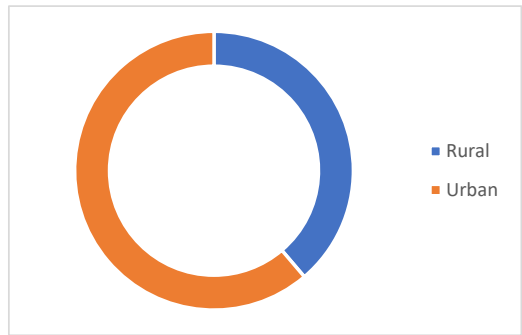


Row Labels	Sum of Number_of_Casualties
Dry	279445
(blank)	396
Wet Surface	115261
Snow/Ice	22781
Grand Total	417883

Road surface type	Number of casualties
Dry	279445
(blank)	396
Wet Surface	115261
Snow/Ice	22781



Row Labels	Sum of Number_of_Casualties
Rural	162.02K
Urban	255.86K
Grand Total	417883



Row Labels	Sum of Number_of_Casualties
Daylight	304.96K
Dark	112.92K
Grand Total	417883





Sum of Number of Casualties

417883

Row Labels	Sum of Number of Casualties
Fatal	7135
Serious	59312
Slight	351436
Grand Total	417883

Row Labels	Sum of Number of Casualties
Agricultural vehicle	1032
Cars	333485
Busnes	12798
Vans	33472
Bikes	33672
Others	3424
Grand Total	417883

Year 2021	
Row Labels	Sum of Number of Casualties
Jan	18173
Feb	14648
Mar	17815
Apr	17335
May	18852
Jun	18728
Jul	19682
Aug	18797
Sep	18456
Oct	20109
Nov	20975
Dec	19576
Grand Total	222146

Year 2022	
Row Labels	Sum of Number of Casualties
Jan	13163
Feb	14804
Mar	16575
Apr	15767
May	16775
Jun	17230
Jul	17201
Aug	16796
Sep	17500
Oct	18287
Nov	18439
Dec	13200
Grand Total	195737

Row Label	Sum of Number of Casualties
(blank)	1.9K
Slip road	4.7K
One way s	7.4K
Roundabo	26.8K
Dual carri	67.4K
Single carr	309.7K
Grand Tot	417883

Row Label	Sum of Number of Casualties
Rural	162.02K
Urban	255.86K
Grand Tot	417883

Row Labels	Sum of Number of Casualties
Dry	279445
(blank)	396
Wet Surface	113261
Snow/Ice	22781
Grand Total	417883

Row Labels	Sum of Number of Casualties
Daylight	304.96K
Dark	112.92K
Grand Total	417883