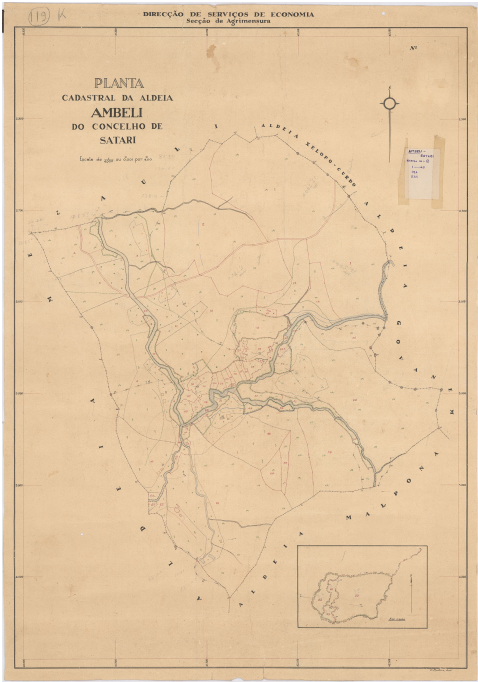


Overview Map




Comparison Report for Shapefile Feature Index: 16

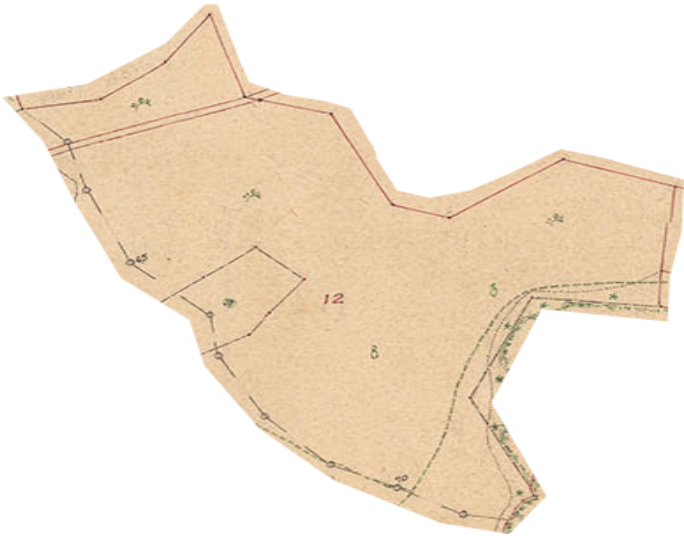
Comparison Method Used: Standard

Best Match Overview

Reference Feature (Index 16, Vertically Flipped)

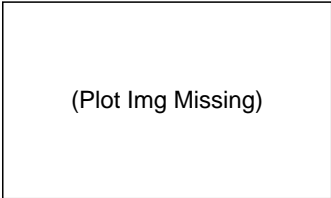


Best Matching Plot (IoU: 0.701 (Sub-village: 1))

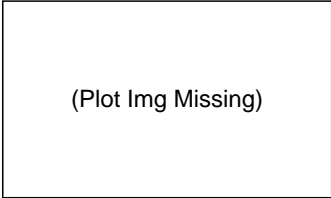


Top 5 Match Details

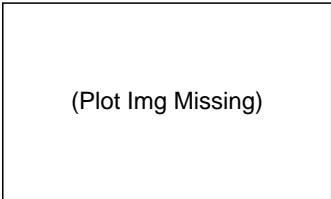
... Top Match Details (continued) ...



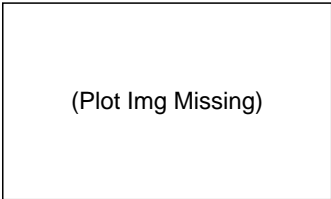
1. Plot: 12.jpg  
IoU: 0.7011 (T: Flipped Horizontally)  
Hausdorff: 72.07 (T: Flipped Horizontally)  
Source DAT: 12.dat  
Sub-village: 1



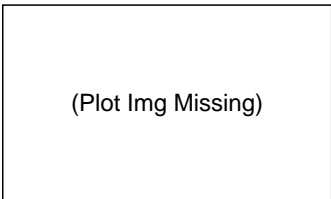
2. Plot: 24.jpg  
IoU: 0.6928 (T: Flipped Horizontally)  
Hausdorff: 128.32 (T: Flipped Horizontally)  
Source DAT: 24.dat  
Sub-village: 1



3. Plot: 5.jpg  
IoU: 0.6821 (T: Original)  
Hausdorff: 104.56 (T: Original)  
Source DAT: 5.dat  
Sub-village: 1



4. Plot: 44.jpg  
IoU: 0.6703 (T: Flipped Horizontally)  
Hausdorff: 97.99 (T: Flipped Vertically (Prioritized))  
Source DAT: 44.dat  
Sub-village: 1



5. Plot: 48.jpg  
IoU: 0.6687 (T: Flipped Vertically (Prioritized))  
Hausdorff: 82.00 (T: Flipped Vertically (Prioritized))  
Source DAT: 48.dat  
Sub-village: 1