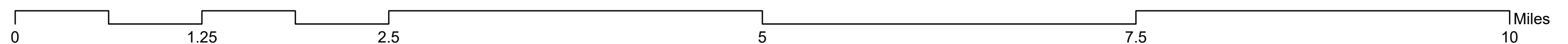


# Popular Arches in the Red River Gorge

Map designed by Hogan Federmann for GEO 409



Data Acquired from the USGS National Hydrological Dataset, National Land Cover Database (NLCB),  
KyFromAbove KYAPED, and the Geographic Names Information System (NGIS)



### NLCD Land Cover Classification Legend

11	Open Water
12	Perennial Ice/ Snow
21	Developed, Open Space
22	Developed, Low Intensity
23	Developed, Medium Intensity
24	Developed, High Intensity
31	Barren Land (Rock/Sand/Clay)
41	Deciduous Forest
42	Evergreen Forest
43	Mixed Forest
51	Dwarf Scrub*
52	Shrub/Scrub
71	Grassland/Herbaceous
72	Sedge/Herbaceous*
73	Lichens*
74	Moss*
81	Pasture/Hay
82	Cultivated Crops
90	Woody Wetlands
95	Emergent Herbaceous Wetlands

\* Alaska only

-  Popular Arches  
 Streams  
 Lakes and Flat Water