


Health Intervention Tracking for COVID-19 (HIT-COVID)

Codebook ▾

Data Dictionary Codebook

06/04/2020 2:34pm

[^ Collapse all instruments](#)


	#	Variable / Field Name	Field Label <i>Field Note</i>	Field Attributes (Field Type, Validation, Choices, Calculations, etc.)
Instrument: Geography And Intro (geography_and_intro)  Enabled as survey <div>⬆ Collapse</div>				
	1	record_id	Record ID	text
	2	email	Email address	text (email), Required
	3	first_name	First name	text, Identifier
	4	last_name	Last name	text, Identifier
	5	country	What country are reporting on?	dropdown (autocomplete), Required
				AFG Afghanistan
				ALA Aland Islands
				ALB Albania
				DZA Algeria
				ASM American Samoa
				AND Andorra
				AGO Angola
				AIA Anguilla
				ATA Antarctica
				ATG Antigua and Barbuda
				ARG Argentina
				ARM Armenia
				ABW Aruba
				AUS Australia
				AUT Austria
				AZE Azerbaijan
				BHS Bahamas
				BHR Bahrain
				BGD Bangladesh
				BRB Barbados
				BLR Belarus
				BEL Belgium
				BLZ Belize
				BEN Benin
				BMU Bermuda
				BTN Bhutan
				BOL Bolivia (Plurinational State of)
				BES "Bonaire, Sint Eustatius and Saba"
				BIH Bosnia and Herzegovina
				BWA Botswana
				BVT Bouvet Island
				BRA Brazil
IOT British Indian Ocean Territory				
BRN Brunei Darussalam				
BGR Bulgaria				
BFA Burkina Faso				
BDI Burundi				
CPV Cabo Verde				

KHM	Cambodia
CMR	Cameroon
CAN	Canada
CYM	Cayman Islands
CAF	Central African Republic
TCD	Chad
CHL	Chile
CHN	China
CXR	Christmas Island
CCK	Cocos (Keeling) Islands
COL	Colombia
COM	Comoros
COG	Congo
COD	"Congo, Democratic Republic of the"
COK	Cook Islands
CRI	Costa Rica
CIV	Côte d'Ivoire
HRV	Croatia
CUB	Cuba
CUW	Curaçao
CYP	Cyprus
CZE	Czechia
DNK	Denmark
DJI	Djibouti
DMA	Dominica
DOM	Dominican Republic
ECU	Ecuador
EGY	Egypt
SLV	El Salvador
GNQ	Equatorial Guinea
ERI	Eritrea
EST	Estonia
SWZ	Eswatini
ETH	Ethiopia
FLK	Falkland Islands (Malvinas)
FRO	Faroe Islands
FJI	Fiji
FIN	Finland
FRA	France
GUF	French Guiana
PYF	French Polynesia
ATF	French Southern Territories
GAB	Gabon
GMB	Gambia
GEO	Georgia
DEU	Germany
GHA	Ghana
GIB	Gibraltar
GRC	Greece
GRL	Greenland
GRD	Grenada
GLP	Guadeloupe
GUM	Guam
GTM	Guatemala

GGY	Guernsey
GIN	Guinea
GNB	Guinea-Bissau
GUY	Guyana
HTI	Haiti
HMD	Heard Island and McDonald Islands
VAT	Holy See
HND	Honduras
HKG	Hong Kong
HUN	Hungary
ISL	Iceland
IND	India
IDN	Indonesia
IRN	Iran (Islamic Republic of)
IRQ	Iraq
IRL	Ireland
IMN	Isle of Man
ISR	Israel
ITA	Italy
JAM	Jamaica
JPN	Japan
JEY	Jersey
JOR	Jordan
KAZ	Kazakhstan
KEN	Kenya
KIR	Kiribati
PRK	Korea (Democratic People's Republic of)
KOR	"Korea, Republic of"
KWT	Kuwait
KGZ	Kyrgyzstan
LAO	Lao People's Democratic Republic
LVA	Latvia
LBN	Lebanon
LSO	Lesotho
LBR	Liberia
LBY	Libya
LIE	Liechtenstein
LTU	Lithuania
LUX	Luxembourg
MAC	Macao
MDG	Madagascar
MWI	Malawi
MYS	Malaysia
MDV	Maldives
MLI	Mali
MLT	Malta
MHL	Marshall Islands
MTQ	Martinique
MRT	Mauritania
MUS	Mauritius
MYT	Mayotte
MEX	Mexico
FSM	Micronesia (Federated States of)
MDA	"Moldova, Republic of"

MCO	Monaco
MNG	Mongolia
MNE	Montenegro
MSR	Montserrat
MAR	Morocco
MOZ	Mozambique
MMR	Myanmar
NAM	Namibia
NRU	Nauru
NPL	Nepal
NLD	Netherlands
NCL	New Caledonia
NZL	New Zealand
NIC	Nicaragua
NER	Niger
NGA	Nigeria
NIU	Niue
NFK	Norfolk Island
MKD	North Macedonia
MNP	Northern Mariana Islands
NOR	Norway
OMN	Oman
PAK	Pakistan
PLW	Palau
PSE	"Palestine, State of"
PAN	Panama
PNG	Papua New Guinea
PRY	Paraguay
PER	Peru
PHL	Philippines
PCN	Pitcairn
POL	Poland
PRT	Portugal
PRI	Puerto Rico
QAT	Qatar
REU	Réunion
ROU	Romania
RUS	Russian Federation
RWA	Rwanda
BLM	Saint Barthélemy
SHN	"Saint Helena, Ascension and Tristan da Cunha"
KNA	Saint Kitts and Nevis
LCA	Saint Lucia
MAF	Saint Martin (French part)
SPM	Saint Pierre and Miquelon
VCT	Saint Vincent and the Grenadines
WSM	Samoa
SMR	San Marino
STP	Sao Tome and Principe
SAU	Saudi Arabia
SEN	Senegal
SRB	Serbia
SYC	Seychelles
SLE	Sierra Leone

				<table><tr><td>SGP</td><td>Singapore</td></tr><tr><td>SXM</td><td>Sint Maarten (Dutch part)</td></tr><tr><td>SVK</td><td>Slovakia</td></tr><tr><td>SVN</td><td>Slovenia</td></tr><tr><td>SLB</td><td>Solomon Islands</td></tr><tr><td>SOM</td><td>Somalia</td></tr><tr><td>ZAF</td><td>South Africa</td></tr><tr><td>SGS</td><td>South Georgia and the South Sandwich Islands</td></tr><tr><td>SSD</td><td>South Sudan</td></tr><tr><td>ESP</td><td>Spain</td></tr><tr><td>LKA</td><td>Sri Lanka</td></tr><tr><td>SDN</td><td>Sudan</td></tr><tr><td>SUR</td><td>Suriname</td></tr><tr><td>SJM</td><td>Svalbard and Jan Mayen</td></tr><tr><td>SWE</td><td>Sweden</td></tr><tr><td>CHE</td><td>Switzerland</td></tr><tr><td>SYR</td><td>Syrian Arab Republic</td></tr><tr><td>TWN</td><td>Taiwan</td></tr><tr><td>TJK</td><td>Tajikistan</td></tr><tr><td>TZA</td><td>"Tanzania, United Republic of"</td></tr><tr><td>THA</td><td>Thailand</td></tr><tr><td>TLS</td><td>Timor-Leste</td></tr><tr><td>TGO</td><td>Togo</td></tr><tr><td>TKL</td><td>Tokelau</td></tr><tr><td>TON</td><td>Tonga</td></tr><tr><td>TTO</td><td>Trinidad and Tobago</td></tr><tr><td>TUN</td><td>Tunisia</td></tr><tr><td>TUR</td><td>Turkey</td></tr><tr><td>TKM</td><td>Turkmenistan</td></tr><tr><td>TCA</td><td>Turks and Caicos Islands</td></tr><tr><td>TUV</td><td>Tuvalu</td></tr><tr><td>UGA</td><td>Uganda</td></tr><tr><td>UKR</td><td>Ukraine</td></tr><tr><td>ARE</td><td>United Arab Emirates</td></tr><tr><td>GBR</td><td>United Kingdom of Great Britain and Northern Ireland</td></tr><tr><td>USA</td><td>United States of America</td></tr><tr><td>UMI</td><td>United States Minor Outlying Islands</td></tr><tr><td>URY</td><td>Uruguay</td></tr><tr><td>UZB</td><td>Uzbekistan</td></tr><tr><td>VUT</td><td>Vanuatu</td></tr><tr><td>VEN</td><td>Venezuela (Bolivarian Republic of)</td></tr><tr><td>VNM</td><td>Vietnam</td></tr><tr><td>VGB</td><td>Virgin Islands (British)</td></tr><tr><td>VIR</td><td>Virgin Islands (U.S.)</td></tr><tr><td>WLF</td><td>Wallis and Futuna</td></tr><tr><td>ESH</td><td>Western Sahara</td></tr><tr><td>YEM</td><td>Yemen</td></tr><tr><td>ZMB</td><td>Zambia</td></tr><tr><td>ZWE</td><td>Zimbabwe</td></tr></table>	SGP	Singapore	SXM	Sint Maarten (Dutch part)	SVK	Slovakia	SVN	Slovenia	SLB	Solomon Islands	SOM	Somalia	ZAF	South Africa	SGS	South Georgia and the South Sandwich Islands	SSD	South Sudan	ESP	Spain	LKA	Sri Lanka	SDN	Sudan	SUR	Suriname	SJM	Svalbard and Jan Mayen	SWE	Sweden	CHE	Switzerland	SYR	Syrian Arab Republic	TWN	Taiwan	TJK	Tajikistan	TZA	"Tanzania, United Republic of"	THA	Thailand	TLS	Timor-Leste	TGO	Togo	TKL	Tokelau	TON	Tonga	TTO	Trinidad and Tobago	TUN	Tunisia	TUR	Turkey	TKM	Turkmenistan	TCA	Turks and Caicos Islands	TUV	Tuvalu	UGA	Uganda	UKR	Ukraine	ARE	United Arab Emirates	GBR	United Kingdom of Great Britain and Northern Ireland	USA	United States of America	UMI	United States Minor Outlying Islands	URY	Uruguay	UZB	Uzbekistan	VUT	Vanuatu	VEN	Venezuela (Bolivarian Republic of)	VNM	Vietnam	VGB	Virgin Islands (British)	VIR	Virgin Islands (U.S.)	WLF	Wallis and Futuna	ESH	Western Sahara	YEM	Yemen	ZMB	Zambia	ZWE	Zimbabwe
SGP	Singapore																																																																																																					
SXM	Sint Maarten (Dutch part)																																																																																																					
SVK	Slovakia																																																																																																					
SVN	Slovenia																																																																																																					
SLB	Solomon Islands																																																																																																					
SOM	Somalia																																																																																																					
ZAF	South Africa																																																																																																					
SGS	South Georgia and the South Sandwich Islands																																																																																																					
SSD	South Sudan																																																																																																					
ESP	Spain																																																																																																					
LKA	Sri Lanka																																																																																																					
SDN	Sudan																																																																																																					
SUR	Suriname																																																																																																					
SJM	Svalbard and Jan Mayen																																																																																																					
SWE	Sweden																																																																																																					
CHE	Switzerland																																																																																																					
SYR	Syrian Arab Republic																																																																																																					
TWN	Taiwan																																																																																																					
TJK	Tajikistan																																																																																																					
TZA	"Tanzania, United Republic of"																																																																																																					
THA	Thailand																																																																																																					
TLS	Timor-Leste																																																																																																					
TGO	Togo																																																																																																					
TKL	Tokelau																																																																																																					
TON	Tonga																																																																																																					
TTO	Trinidad and Tobago																																																																																																					
TUN	Tunisia																																																																																																					
TUR	Turkey																																																																																																					
TKM	Turkmenistan																																																																																																					
TCA	Turks and Caicos Islands																																																																																																					
TUV	Tuvalu																																																																																																					
UGA	Uganda																																																																																																					
UKR	Ukraine																																																																																																					
ARE	United Arab Emirates																																																																																																					
GBR	United Kingdom of Great Britain and Northern Ireland																																																																																																					
USA	United States of America																																																																																																					
UMI	United States Minor Outlying Islands																																																																																																					
URY	Uruguay																																																																																																					
UZB	Uzbekistan																																																																																																					
VUT	Vanuatu																																																																																																					
VEN	Venezuela (Bolivarian Republic of)																																																																																																					
VNM	Vietnam																																																																																																					
VGB	Virgin Islands (British)																																																																																																					
VIR	Virgin Islands (U.S.)																																																																																																					
WLF	Wallis and Futuna																																																																																																					
ESH	Western Sahara																																																																																																					
YEM	Yemen																																																																																																					
ZMB	Zambia																																																																																																					
ZWE	Zimbabwe																																																																																																					
6	geography_and_intro_complete	Section Header: <i>Form Status</i> Complete?	<div>dropdown</div> <table><tr><td>0</td><td>Incomplete</td></tr><tr><td>1</td><td>Unverified</td></tr><tr><td>2</td><td>Complete</td></tr></table>	0	Incomplete	1	Unverified	2	Complete																																																																																													
0	Incomplete																																																																																																					
1	Unverified																																																																																																					
2	Complete																																																																																																					

Instrument: **Admin 1 Unit and Updates** (admin_1_unit_and_updates)  Enabled as survey[^ Collapse](#)

	7	us_only_adminlevel Show the field ONLY if: [country]="USA"	For what administrative level are you entering data?	radio, Required <table><tr><td>0</td><td>National</td></tr><tr><td>1</td><td>State</td></tr><tr><td>2</td><td>County</td></tr><tr><td>3</td><td>Other (including city)</td></tr></table>	0	National	1	State	2	County	3	Other (including city)																																																																														
0	National																																																																																									
1	State																																																																																									
2	County																																																																																									
3	Other (including city)																																																																																									
	8	adm1 Show the field ONLY if: [country]!="USA" OR ([country] ="USA" AND [us_only_adminleve l]!=0)	Administrative 1 Unit (states, provinces etc) Country: [country]	sql SELECT GID_1, CONCAT(NAME_0," - ",NAME_1) FROM `PID_3252_admin_units` WHERE NAME_2 = cast((select value from redcap_data where project_id = 3252 and record=[record-name] and field_name='country') as CHAR)																																																																																						
	9	usa_counties Show the field ONLY if: [country]="USA" AND ([us_only_a dminlevel]=2 OR [us_only_adminl evel]=3)	Select US County:	dropdown (autocomplete), Required <table><tr><td>1001</td><td>Alabama - Autauga County</td></tr><tr><td>1003</td><td>Alabama - Baldwin County</td></tr><tr><td>1005</td><td>Alabama - Barbour County</td></tr><tr><td>1007</td><td>Alabama - Bibb County</td></tr><tr><td>1009</td><td>Alabama - Blount County</td></tr><tr><td>1011</td><td>Alabama - Bullock County</td></tr><tr><td>1013</td><td>Alabama - Butler County</td></tr><tr><td>1015</td><td>Alabama - Calhoun County</td></tr><tr><td>1017</td><td>Alabama - Chambers County</td></tr><tr><td>1019</td><td>Alabama - Cherokee County</td></tr><tr><td>1021</td><td>Alabama - Chilton County</td></tr><tr><td>1023</td><td>Alabama - Choctaw County</td></tr><tr><td>1025</td><td>Alabama - Clarke County</td></tr><tr><td>1027</td><td>Alabama - Clay County</td></tr><tr><td>1029</td><td>Alabama - Cleburne County</td></tr><tr><td>1031</td><td>Alabama - Coffee County</td></tr><tr><td>1033</td><td>Alabama - Colbert County</td></tr><tr><td>1035</td><td>Alabama - Conecuh County</td></tr><tr><td>1037</td><td>Alabama - Coosa County</td></tr><tr><td>1039</td><td>Alabama - Covington County</td></tr><tr><td>1041</td><td>Alabama - Crenshaw County</td></tr><tr><td>1043</td><td>Alabama - Cullman County</td></tr><tr><td>1045</td><td>Alabama - Dale County</td></tr><tr><td>1047</td><td>Alabama - Dallas County</td></tr><tr><td>1049</td><td>Alabama - DeKalb County</td></tr><tr><td>1051</td><td>Alabama - Elmore County</td></tr><tr><td>1053</td><td>Alabama - Escambia County</td></tr><tr><td>1055</td><td>Alabama - Etowah County</td></tr><tr><td>1057</td><td>Alabama - Fayette County</td></tr><tr><td>1059</td><td>Alabama - Franklin County</td></tr><tr><td>1061</td><td>Alabama - Geneva County</td></tr><tr><td>1063</td><td>Alabama - Greene County</td></tr><tr><td>1065</td><td>Alabama - Hale County</td></tr><tr><td>1067</td><td>Alabama - Henry County</td></tr><tr><td>1069</td><td>Alabama - Houston County</td></tr><tr><td>1071</td><td>Alabama - Jackson County</td></tr><tr><td>1073</td><td>Alabama - Jefferson County</td></tr><tr><td>1075</td><td>Alabama - Lamar County</td></tr><tr><td>1077</td><td>Alabama - Lauderdale County</td></tr><tr><td>1079</td><td>Alabama - Lawrence County</td></tr><tr><td>1081</td><td>Alabama - Lee County</td></tr><tr><td>1083</td><td>Alabama - Limestone County</td></tr><tr><td>1085</td><td>Alabama - Lowndes County</td></tr></table>	1001	Alabama - Autauga County	1003	Alabama - Baldwin County	1005	Alabama - Barbour County	1007	Alabama - Bibb County	1009	Alabama - Blount County	1011	Alabama - Bullock County	1013	Alabama - Butler County	1015	Alabama - Calhoun County	1017	Alabama - Chambers County	1019	Alabama - Cherokee County	1021	Alabama - Chilton County	1023	Alabama - Choctaw County	1025	Alabama - Clarke County	1027	Alabama - Clay County	1029	Alabama - Cleburne County	1031	Alabama - Coffee County	1033	Alabama - Colbert County	1035	Alabama - Conecuh County	1037	Alabama - Coosa County	1039	Alabama - Covington County	1041	Alabama - Crenshaw County	1043	Alabama - Cullman County	1045	Alabama - Dale County	1047	Alabama - Dallas County	1049	Alabama - DeKalb County	1051	Alabama - Elmore County	1053	Alabama - Escambia County	1055	Alabama - Etowah County	1057	Alabama - Fayette County	1059	Alabama - Franklin County	1061	Alabama - Geneva County	1063	Alabama - Greene County	1065	Alabama - Hale County	1067	Alabama - Henry County	1069	Alabama - Houston County	1071	Alabama - Jackson County	1073	Alabama - Jefferson County	1075	Alabama - Lamar County	1077	Alabama - Lauderdale County	1079	Alabama - Lawrence County	1081	Alabama - Lee County	1083	Alabama - Limestone County	1085	Alabama - Lowndes County
1001	Alabama - Autauga County																																																																																									
1003	Alabama - Baldwin County																																																																																									
1005	Alabama - Barbour County																																																																																									
1007	Alabama - Bibb County																																																																																									
1009	Alabama - Blount County																																																																																									
1011	Alabama - Bullock County																																																																																									
1013	Alabama - Butler County																																																																																									
1015	Alabama - Calhoun County																																																																																									
1017	Alabama - Chambers County																																																																																									
1019	Alabama - Cherokee County																																																																																									
1021	Alabama - Chilton County																																																																																									
1023	Alabama - Choctaw County																																																																																									
1025	Alabama - Clarke County																																																																																									
1027	Alabama - Clay County																																																																																									
1029	Alabama - Cleburne County																																																																																									
1031	Alabama - Coffee County																																																																																									
1033	Alabama - Colbert County																																																																																									
1035	Alabama - Conecuh County																																																																																									
1037	Alabama - Coosa County																																																																																									
1039	Alabama - Covington County																																																																																									
1041	Alabama - Crenshaw County																																																																																									
1043	Alabama - Cullman County																																																																																									
1045	Alabama - Dale County																																																																																									
1047	Alabama - Dallas County																																																																																									
1049	Alabama - DeKalb County																																																																																									
1051	Alabama - Elmore County																																																																																									
1053	Alabama - Escambia County																																																																																									
1055	Alabama - Etowah County																																																																																									
1057	Alabama - Fayette County																																																																																									
1059	Alabama - Franklin County																																																																																									
1061	Alabama - Geneva County																																																																																									
1063	Alabama - Greene County																																																																																									
1065	Alabama - Hale County																																																																																									
1067	Alabama - Henry County																																																																																									
1069	Alabama - Houston County																																																																																									
1071	Alabama - Jackson County																																																																																									
1073	Alabama - Jefferson County																																																																																									
1075	Alabama - Lamar County																																																																																									
1077	Alabama - Lauderdale County																																																																																									
1079	Alabama - Lawrence County																																																																																									
1081	Alabama - Lee County																																																																																									
1083	Alabama - Limestone County																																																																																									
1085	Alabama - Lowndes County																																																																																									

1087	Alabama - Macon County
1089	Alabama - Madison County
1091	Alabama - Marengo County
1093	Alabama - Marion County
1095	Alabama - Marshall County
1097	Alabama - Mobile County
1099	Alabama - Monroe County
1101	Alabama - Montgomery County
1103	Alabama - Morgan County
1105	Alabama - Perry County
1107	Alabama - Pickens County
1109	Alabama - Pike County
1111	Alabama - Randolph County
1113	Alabama - Russell County
1115	Alabama - St. Clair County
1117	Alabama - Shelby County
1119	Alabama - Sumter County
1121	Alabama - Talladega County
1123	Alabama - Tallapoosa County
1125	Alabama - Tuscaloosa County
1127	Alabama - Walker County
1129	Alabama - Washington County
1131	Alabama - Wilcox County
1133	Alabama - Winston County
2013	Alaska - Aleutians East Borough
2016	Alaska - Aleutians West Census Area
2020	Alaska - Anchorage Municipality
2050	Alaska - Bethel Census Area
2060	Alaska - Bristol Bay Borough
2068	Alaska - Denali Borough
2070	Alaska - Dillingham Census Area
2090	Alaska - Fairbanks North Star Borough
2100	Alaska - Haines Borough
2105	Alaska - Hoonah-Angoon Census Area
2110	Alaska - Juneau City and Borough
2122	Alaska - Kenai Peninsula Borough
2130	Alaska - Ketchikan Gateway Borough
2150	Alaska - Kodiak Island Borough
2158	Alaska - Kusilvak Census Area
2164	Alaska - Lake and Peninsula Borough
2170	Alaska - Matanuska-Susitna Borough
2180	Alaska - Nome Census Area
2185	Alaska - North Slope Borough
2188	Alaska - Northwest Arctic Borough
2195	Alaska - Petersburg Borough
2198	Alaska - Prince of Wales-Hyder Census Area
2220	Alaska - Sitka City and Borough
2230	Alaska - Skagway Municipality
2240	Alaska - Southeast Fairbanks Census Area
2261	Alaska - Valdez-Cordova Census Area
2275	Alaska - Wrangell City and Borough
2282	Alaska - Yakutat City and Borough
2290	Alaska - Yukon-Koyukuk Census Area
4001	Arizona - Apache County

4003	Arizona - Cochise County
4005	Arizona - Coconino County
4007	Arizona - Gila County
4009	Arizona - Graham County
4011	Arizona - Greenlee County
4012	Arizona - La Paz County
4013	Arizona - Maricopa County
4015	Arizona - Mohave County
4017	Arizona - Navajo County
4019	Arizona - Pima County
4021	Arizona - Pinal County
4023	Arizona - Santa Cruz County
4025	Arizona - Yavapai County
4027	Arizona - Yuma County
5001	Arkansas - Arkansas County
5003	Arkansas - Ashley County
5005	Arkansas - Baxter County
5007	Arkansas - Benton County
5009	Arkansas - Boone County
5011	Arkansas - Bradley County
5013	Arkansas - Calhoun County
5015	Arkansas - Carroll County
5017	Arkansas - Chicot County
5019	Arkansas - Clark County
5021	Arkansas - Clay County
5023	Arkansas - Cleburne County
5025	Arkansas - Cleveland County
5027	Arkansas - Columbia County
5029	Arkansas - Conway County
5031	Arkansas - Craighead County
5033	Arkansas - Crawford County
5035	Arkansas - Crittenden County
5037	Arkansas - Cross County
5039	Arkansas - Dallas County
5041	Arkansas - Desha County
5043	Arkansas - Drew County
5045	Arkansas - Faulkner County
5047	Arkansas - Franklin County
5049	Arkansas - Fulton County
5051	Arkansas - Garland County
5053	Arkansas - Grant County
5055	Arkansas - Greene County
5057	Arkansas - Hempstead County
5059	Arkansas - Hot Spring County
5061	Arkansas - Howard County
5063	Arkansas - Independence County
5065	Arkansas - Izard County
5067	Arkansas - Jackson County
5069	Arkansas - Jefferson County
5071	Arkansas - Johnson County
5073	Arkansas - Lafayette County
5075	Arkansas - Lawrence County
5077	Arkansas - Lee County
5079	Arkansas - Lincoln County

5081	Arkansas - Little River County
5083	Arkansas - Logan County
5085	Arkansas - Lonoke County
5087	Arkansas - Madison County
5089	Arkansas - Marion County
5091	Arkansas - Miller County
5093	Arkansas - Mississippi County
5095	Arkansas - Monroe County
5097	Arkansas - Montgomery County
5099	Arkansas - Nevada County
5101	Arkansas - Newton County
5103	Arkansas - Ouachita County
5105	Arkansas - Perry County
5107	Arkansas - Phillips County
5109	Arkansas - Pike County
5111	Arkansas - Poinsett County
5113	Arkansas - Polk County
5115	Arkansas - Pope County
5117	Arkansas - Prairie County
5119	Arkansas - Pulaski County
5121	Arkansas - Randolph County
5123	Arkansas - St. Francis County
5125	Arkansas - Saline County
5127	Arkansas - Scott County
5129	Arkansas - Searcy County
5131	Arkansas - Sebastian County
5133	Arkansas - Sevier County
5135	Arkansas - Sharp County
5137	Arkansas - Stone County
5139	Arkansas - Union County
5141	Arkansas - Van Buren County
5143	Arkansas - Washington County
5145	Arkansas - White County
5147	Arkansas - Woodruff County
5149	Arkansas - Yell County
6001	California - Alameda County
6003	California - Alpine County
6005	California - Amador County
6007	California - Butte County
6009	California - Calaveras County
6011	California - Colusa County
6013	California - Contra Costa County
6015	California - Del Norte County
6017	California - El Dorado County
6019	California - Fresno County
6021	California - Glenn County
6023	California - Humboldt County
6025	California - Imperial County
6027	California - Inyo County
6029	California - Kern County
6031	California - Kings County
6033	California - Lake County
6035	California - Lassen County
6037	California - Los Angeles County

6039	California - Madera County
6041	California - Marin County
6043	California - Mariposa County
6045	California - Mendocino County
6047	California - Merced County
6049	California - Modoc County
6051	California - Mono County
6053	California - Monterey County
6055	California - Napa County
6057	California - Nevada County
6059	California - Orange County
6061	California - Placer County
6063	California - Plumas County
6065	California - Riverside County
6067	California - Sacramento County
6069	California - San Benito County
6071	California - San Bernardino County
6073	California - San Diego County
6075	California - San Francisco County
6077	California - San Joaquin County
6079	California - San Luis Obispo County
6081	California - San Mateo County
6083	California - Santa Barbara County
6085	California - Santa Clara County
6087	California - Santa Cruz County
6089	California - Shasta County
6091	California - Sierra County
6093	California - Siskiyou County
6095	California - Solano County
6097	California - Sonoma County
6099	California - Stanislaus County
6101	California - Sutter County
6103	California - Tehama County
6105	California - Trinity County
6107	California - Tulare County
6109	California - Tuolumne County
6111	California - Ventura County
6113	California - Yolo County
6115	California - Yuba County
8001	Colorado - Adams County
8003	Colorado - Alamosa County
8005	Colorado - Arapahoe County
8007	Colorado - Archuleta County
8009	Colorado - Baca County
8011	Colorado - Bent County
8013	Colorado - Boulder County
8014	Colorado - Broomfield County
8015	Colorado - Chaffee County
8017	Colorado - Cheyenne County
8019	Colorado - Clear Creek County
8021	Colorado - Conejos County
8023	Colorado - Costilla County
8025	Colorado - Crowley County
8027	Colorado - Custer County

8029	Colorado - Delta County
8031	Colorado - Denver County
8033	Colorado - Dolores County
8035	Colorado - Douglas County
8037	Colorado - Eagle County
8039	Colorado - Elbert County
8041	Colorado - El Paso County
8043	Colorado - Fremont County
8045	Colorado - Garfield County
8047	Colorado - Gilpin County
8049	Colorado - Grand County
8051	Colorado - Gunnison County
8053	Colorado - Hinsdale County
8055	Colorado - Huerfano County
8057	Colorado - Jackson County
8059	Colorado - Jefferson County
8061	Colorado - Kiowa County
8063	Colorado - Kit Carson County
8065	Colorado - Lake County
8067	Colorado - La Plata County
8069	Colorado - Larimer County
8071	Colorado - Las Animas County
8073	Colorado - Lincoln County
8075	Colorado - Logan County
8077	Colorado - Mesa County
8079	Colorado - Mineral County
8081	Colorado - Moffat County
8083	Colorado - Montezuma County
8085	Colorado - Montrose County
8087	Colorado - Morgan County
8089	Colorado - Otero County
8091	Colorado - Ouray County
8093	Colorado - Park County
8095	Colorado - Phillips County
8097	Colorado - Pitkin County
8099	Colorado - Prowers County
8101	Colorado - Pueblo County
8103	Colorado - Rio Blanco County
8105	Colorado - Rio Grande County
8107	Colorado - Routt County
8109	Colorado - Saguache County
8111	Colorado - San Juan County
8113	Colorado - San Miguel County
8115	Colorado - Sedgwick County
8117	Colorado - Summit County
8119	Colorado - Teller County
8121	Colorado - Washington County
8123	Colorado - Weld County
8125	Colorado - Yuma County
9001	Connecticut - Fairfield County
9003	Connecticut - Hartford County
9005	Connecticut - Litchfield County
9007	Connecticut - Middlesex County
9009	Connecticut - New Haven County

9011	Connecticut - New London County
9013	Connecticut - Tolland County
9015	Connecticut - Windham County
10001	Delaware - Kent County
10003	Delaware - New Castle County
10005	Delaware - Sussex County
11001	District of Columbia - District of Columbia
12001	Florida - Alachua County
12003	Florida - Baker County
12005	Florida - Bay County
12007	Florida - Bradford County
12009	Florida - Brevard County
12011	Florida - Broward County
12013	Florida - Calhoun County
12015	Florida - Charlotte County
12017	Florida - Citrus County
12019	Florida - Clay County
12021	Florida - Collier County
12023	Florida - Columbia County
12027	Florida - DeSoto County
12029	Florida - Dixie County
12031	Florida - Duval County
12033	Florida - Escambia County
12035	Florida - Flagler County
12037	Florida - Franklin County
12039	Florida - Gadsden County
12041	Florida - Gilchrist County
12043	Florida - Glades County
12045	Florida - Gulf County
12047	Florida - Hamilton County
12049	Florida - Hardee County
12051	Florida - Hendry County
12053	Florida - Hernando County
12055	Florida - Highlands County
12057	Florida - Hillsborough County
12059	Florida - Holmes County
12061	Florida - Indian River County
12063	Florida - Jackson County
12065	Florida - Jefferson County
12067	Florida - Lafayette County
12069	Florida - Lake County
12071	Florida - Lee County
12073	Florida - Leon County
12075	Florida - Levy County
12077	Florida - Liberty County
12079	Florida - Madison County
12081	Florida - Manatee County
12083	Florida - Marion County
12085	Florida - Martin County
12086	Florida - Miami-Dade County
12087	Florida - Monroe County
12089	Florida - Nassau County
12091	Florida - Okaloosa County
12093	Florida - Okeechobee County

12095	Florida - Orange County
12097	Florida - Osceola County
12099	Florida - Palm Beach County
12101	Florida - Pasco County
12103	Florida - Pinellas County
12105	Florida - Polk County
12107	Florida - Putnam County
12109	Florida - St. Johns County
12111	Florida - St. Lucie County
12113	Florida - Santa Rosa County
12115	Florida - Sarasota County
12117	Florida - Seminole County
12119	Florida - Sumter County
12121	Florida - Suwannee County
12123	Florida - Taylor County
12125	Florida - Union County
12127	Florida - Volusia County
12129	Florida - Wakulla County
12131	Florida - Walton County
12133	Florida - Washington County
13001	Georgia - Appling County
13003	Georgia - Atkinson County
13005	Georgia - Bacon County
13007	Georgia - Baker County
13009	Georgia - Baldwin County
13011	Georgia - Banks County
13013	Georgia - Barrow County
13015	Georgia - Bartow County
13017	Georgia - Ben Hill County
13019	Georgia - Berrien County
13021	Georgia - Bibb County
13023	Georgia - Bleckley County
13025	Georgia - Brantley County
13027	Georgia - Brooks County
13029	Georgia - Bryan County
13031	Georgia - Bulloch County
13033	Georgia - Burke County
13035	Georgia - Butts County
13037	Georgia - Calhoun County
13039	Georgia - Camden County
13043	Georgia - Candler County
13045	Georgia - Carroll County
13047	Georgia - Catoosa County
13049	Georgia - Charlton County
13051	Georgia - Chatham County
13053	Georgia - Chattahoochee County
13055	Georgia - Chattooga County
13057	Georgia - Cherokee County
13059	Georgia - Clarke County
13061	Georgia - Clay County
13063	Georgia - Clayton County
13065	Georgia - Clinch County
13067	Georgia - Cobb County
13069	Georgia - Coffee County

13071	Georgia - Colquitt County
13073	Georgia - Columbia County
13075	Georgia - Cook County
13077	Georgia - Coweta County
13079	Georgia - Crawford County
13081	Georgia - Crisp County
13083	Georgia - Dade County
13085	Georgia - Dawson County
13087	Georgia - Decatur County
13089	Georgia - DeKalb County
13091	Georgia - Dodge County
13093	Georgia - Dooly County
13095	Georgia - Dougherty County
13097	Georgia - Douglas County
13099	Georgia - Early County
13101	Georgia - Echols County
13103	Georgia - Effingham County
13105	Georgia - Elbert County
13107	Georgia - Emanuel County
13109	Georgia - Evans County
13111	Georgia - Fannin County
13113	Georgia - Fayette County
13115	Georgia - Floyd County
13117	Georgia - Forsyth County
13119	Georgia - Franklin County
13121	Georgia - Fulton County
13123	Georgia - Gilmer County
13125	Georgia - Glascock County
13127	Georgia - Glynn County
13129	Georgia - Gordon County
13131	Georgia - Grady County
13133	Georgia - Greene County
13135	Georgia - Gwinnett County
13137	Georgia - Habersham County
13139	Georgia - Hall County
13141	Georgia - Hancock County
13143	Georgia - Haralson County
13145	Georgia - Harris County
13147	Georgia - Hart County
13149	Georgia - Heard County
13151	Georgia - Henry County
13153	Georgia - Houston County
13155	Georgia - Irwin County
13157	Georgia - Jackson County
13159	Georgia - Jasper County
13161	Georgia - Jeff Davis County
13163	Georgia - Jefferson County
13165	Georgia - Jenkins County
13167	Georgia - Johnson County
13169	Georgia - Jones County
13171	Georgia - Lamar County
13173	Georgia - Lanier County
13175	Georgia - Laurens County
13177	Georgia - Lee County

13179	Georgia - Liberty County
13181	Georgia - Lincoln County
13183	Georgia - Long County
13185	Georgia - Lowndes County
13187	Georgia - Lumpkin County
13189	Georgia - McDuffie County
13191	Georgia - McIntosh County
13193	Georgia - Macon County
13195	Georgia - Madison County
13197	Georgia - Marion County
13199	Georgia - Meriwether County
13201	Georgia - Miller County
13205	Georgia - Mitchell County
13207	Georgia - Monroe County
13209	Georgia - Montgomery County
13211	Georgia - Morgan County
13213	Georgia - Murray County
13215	Georgia - Muscogee County
13217	Georgia - Newton County
13219	Georgia - Oconee County
13221	Georgia - Oglethorpe County
13223	Georgia - Paulding County
13225	Georgia - Peach County
13227	Georgia - Pickens County
13229	Georgia - Pierce County
13231	Georgia - Pike County
13233	Georgia - Polk County
13235	Georgia - Pulaski County
13237	Georgia - Putnam County
13239	Georgia - Quitman County
13241	Georgia - Rabun County
13243	Georgia - Randolph County
13245	Georgia - Richmond County
13247	Georgia - Rockdale County
13249	Georgia - Schley County
13251	Georgia - Screven County
13253	Georgia - Seminole County
13255	Georgia - Spalding County
13257	Georgia - Stephens County
13259	Georgia - Stewart County
13261	Georgia - Sumter County
13263	Georgia - Talbot County
13265	Georgia - Taliaferro County
13267	Georgia - Tattnall County
13269	Georgia - Taylor County
13271	Georgia - Telfair County
13273	Georgia - Terrell County
13275	Georgia - Thomas County
13277	Georgia - Tift County
13279	Georgia - Toombs County
13281	Georgia - Towns County
13283	Georgia - Treutlen County
13285	Georgia - Troup County
13287	Georgia - Turner County

13289	Georgia - Twiggs County
13291	Georgia - Union County
13293	Georgia - Upson County
13295	Georgia - Walker County
13297	Georgia - Walton County
13299	Georgia - Ware County
13301	Georgia - Warren County
13303	Georgia - Washington County
13305	Georgia - Wayne County
13307	Georgia - Webster County
13309	Georgia - Wheeler County
13311	Georgia - White County
13313	Georgia - Whitfield County
13315	Georgia - Wilcox County
13317	Georgia - Wilkes County
13319	Georgia - Wilkinson County
13321	Georgia - Worth County
15001	Hawaii - Hawaii County
15003	Hawaii - Honolulu County
15005	Hawaii - Kalawao County
15007	Hawaii - Kauai County
15009	Hawaii - Maui County
16001	Idaho - Ada County
16003	Idaho - Adams County
16005	Idaho - Bannock County
16007	Idaho - Bear Lake County
16009	Idaho - Benewah County
16011	Idaho - Bingham County
16013	Idaho - Blaine County
16015	Idaho - Boise County
16017	Idaho - Bonner County
16019	Idaho - Bonneville County
16021	Idaho - Boundary County
16023	Idaho - Butte County
16025	Idaho - Camas County
16027	Idaho - Canyon County
16029	Idaho - Caribou County
16031	Idaho - Cassia County
16033	Idaho - Clark County
16035	Idaho - Clearwater County
16037	Idaho - Custer County
16039	Idaho - Elmore County
16041	Idaho - Franklin County
16043	Idaho - Fremont County
16045	Idaho - Gem County
16047	Idaho - Gooding County
16049	Idaho - Idaho County
16051	Idaho - Jefferson County
16053	Idaho - Jerome County
16055	Idaho - Kootenai County
16057	Idaho - Latah County
16059	Idaho - Lemhi County
16061	Idaho - Lewis County
16063	Idaho - Lincoln County

16065	Idaho - Madison County
16067	Idaho - Minidoka County
16069	Idaho - Nez Perce County
16071	Idaho - Oneida County
16073	Idaho - Owyhee County
16075	Idaho - Payette County
16077	Idaho - Power County
16079	Idaho - Shoshone County
16081	Idaho - Teton County
16083	Idaho - Twin Falls County
16085	Idaho - Valley County
16087	Idaho - Washington County
17001	Illinois - Adams County
17003	Illinois - Alexander County
17005	Illinois - Bond County
17007	Illinois - Boone County
17009	Illinois - Brown County
17011	Illinois - Bureau County
17013	Illinois - Calhoun County
17015	Illinois - Carroll County
17017	Illinois - Cass County
17019	Illinois - Champaign County
17021	Illinois - Christian County
17023	Illinois - Clark County
17025	Illinois - Clay County
17027	Illinois - Clinton County
17029	Illinois - Coles County
17031	Illinois - Cook County
17033	Illinois - Crawford County
17035	Illinois - Cumberland County
17037	Illinois - DeKalb County
17039	Illinois - De Witt County
17041	Illinois - Douglas County
17043	Illinois - DuPage County
17045	Illinois - Edgar County
17047	Illinois - Edwards County
17049	Illinois - Effingham County
17051	Illinois - Fayette County
17053	Illinois - Ford County
17055	Illinois - Franklin County
17057	Illinois - Fulton County
17059	Illinois - Gallatin County
17061	Illinois - Greene County
17063	Illinois - Grundy County
17065	Illinois - Hamilton County
17067	Illinois - Hancock County
17069	Illinois - Hardin County
17071	Illinois - Henderson County
17073	Illinois - Henry County
17075	Illinois - Iroquois County
17077	Illinois - Jackson County
17079	Illinois - Jasper County
17081	Illinois - Jefferson County
17083	Illinois - Jersey County

17085	Illinois - Jo Daviess County
17087	Illinois - Johnson County
17089	Illinois - Kane County
17091	Illinois - Kankakee County
17093	Illinois - Kendall County
17095	Illinois - Knox County
17097	Illinois - Lake County
17099	Illinois - LaSalle County
17101	Illinois - Lawrence County
17103	Illinois - Lee County
17105	Illinois - Livingston County
17107	Illinois - Logan County
17109	Illinois - McDonough County
17111	Illinois - McHenry County
17113	Illinois - McLean County
17115	Illinois - Macon County
17117	Illinois - Macoupin County
17119	Illinois - Madison County
17121	Illinois - Marion County
17123	Illinois - Marshall County
17125	Illinois - Mason County
17127	Illinois - Massac County
17129	Illinois - Menard County
17131	Illinois - Mercer County
17133	Illinois - Monroe County
17135	Illinois - Montgomery County
17137	Illinois - Morgan County
17139	Illinois - Moultrie County
17141	Illinois - Ogle County
17143	Illinois - Peoria County
17145	Illinois - Perry County
17147	Illinois - Piatt County
17149	Illinois - Pike County
17151	Illinois - Pope County
17153	Illinois - Pulaski County
17155	Illinois - Putnam County
17157	Illinois - Randolph County
17159	Illinois - Richland County
17161	Illinois - Rock Island County
17163	Illinois - St. Clair County
17165	Illinois - Saline County
17167	Illinois - Sangamon County
17169	Illinois - Schuyler County
17171	Illinois - Scott County
17173	Illinois - Shelby County
17175	Illinois - Stark County
17177	Illinois - Stephenson County
17179	Illinois - Tazewell County
17181	Illinois - Union County
17183	Illinois - Vermilion County
17185	Illinois - Wabash County
17187	Illinois - Warren County
17189	Illinois - Washington County
17191	Illinois - Wayne County

17193	Illinois - White County
17195	Illinois - Whiteside County
17197	Illinois - Will County
17199	Illinois - Williamson County
17201	Illinois - Winnebago County
17203	Illinois - Woodford County
18001	Indiana - Adams County
18003	Indiana - Allen County
18005	Indiana - Bartholomew County
18007	Indiana - Benton County
18009	Indiana - Blackford County
18011	Indiana - Boone County
18013	Indiana - Brown County
18015	Indiana - Carroll County
18017	Indiana - Cass County
18019	Indiana - Clark County
18021	Indiana - Clay County
18023	Indiana - Clinton County
18025	Indiana - Crawford County
18027	Indiana - Daviess County
18029	Indiana - Dearborn County
18031	Indiana - Decatur County
18033	Indiana - DeKalb County
18035	Indiana - Delaware County
18037	Indiana - Dubois County
18039	Indiana - Elkhart County
18041	Indiana - Fayette County
18043	Indiana - Floyd County
18045	Indiana - Fountain County
18047	Indiana - Franklin County
18049	Indiana - Fulton County
18051	Indiana - Gibson County
18053	Indiana - Grant County
18055	Indiana - Greene County
18057	Indiana - Hamilton County
18059	Indiana - Hancock County
18061	Indiana - Harrison County
18063	Indiana - Hendricks County
18065	Indiana - Henry County
18067	Indiana - Howard County
18069	Indiana - Huntington County
18071	Indiana - Jackson County
18073	Indiana - Jasper County
18075	Indiana - Jay County
18077	Indiana - Jefferson County
18079	Indiana - Jennings County
18081	Indiana - Johnson County
18083	Indiana - Knox County
18085	Indiana - Kosciusko County
18087	Indiana - LaGrange County
18089	Indiana - Lake County
18091	Indiana - LaPorte County
18093	Indiana - Lawrence County
18095	Indiana - Madison County

18097	Indiana - Marion County
18099	Indiana - Marshall County
18101	Indiana - Martin County
18103	Indiana - Miami County
18105	Indiana - Monroe County
18107	Indiana - Montgomery County
18109	Indiana - Morgan County
18111	Indiana - Newton County
18113	Indiana - Noble County
18115	Indiana - Ohio County
18117	Indiana - Orange County
18119	Indiana - Owen County
18121	Indiana - Parke County
18123	Indiana - Perry County
18125	Indiana - Pike County
18127	Indiana - Porter County
18129	Indiana - Posey County
18131	Indiana - Pulaski County
18133	Indiana - Putnam County
18135	Indiana - Randolph County
18137	Indiana - Ripley County
18139	Indiana - Rush County
18141	Indiana - St. Joseph County
18143	Indiana - Scott County
18145	Indiana - Shelby County
18147	Indiana - Spencer County
18149	Indiana - Starke County
18151	Indiana - Steuben County
18153	Indiana - Sullivan County
18155	Indiana - Switzerland County
18157	Indiana - Tippecanoe County
18159	Indiana - Tipton County
18161	Indiana - Union County
18163	Indiana - Vanderburgh County
18165	Indiana - Vermillion County
18167	Indiana - Vigo County
18169	Indiana - Wabash County
18171	Indiana - Warren County
18173	Indiana - Warrick County
18175	Indiana - Washington County
18177	Indiana - Wayne County
18179	Indiana - Wells County
18181	Indiana - White County
18183	Indiana - Whitley County
19001	Iowa - Adair County
19003	Iowa - Adams County
19005	Iowa - Allamakee County
19007	Iowa - Appanoose County
19009	Iowa - Audubon County
19011	Iowa - Benton County
19013	Iowa - Black Hawk County
19015	Iowa - Boone County
19017	Iowa - Bremer County
19019	Iowa - Buchanan County

19021	Iowa - Buena Vista County
19023	Iowa - Butler County
19025	Iowa - Calhoun County
19027	Iowa - Carroll County
19029	Iowa - Cass County
19031	Iowa - Cedar County
19033	Iowa - Cerro Gordo County
19035	Iowa - Cherokee County
19037	Iowa - Chickasaw County
19039	Iowa - Clarke County
19041	Iowa - Clay County
19043	Iowa - Clayton County
19045	Iowa - Clinton County
19047	Iowa - Crawford County
19049	Iowa - Dallas County
19051	Iowa - Davis County
19053	Iowa - Decatur County
19055	Iowa - Delaware County
19057	Iowa - Des Moines County
19059	Iowa - Dickinson County
19061	Iowa - Dubuque County
19063	Iowa - Emmet County
19065	Iowa - Fayette County
19067	Iowa - Floyd County
19069	Iowa - Franklin County
19071	Iowa - Fremont County
19073	Iowa - Greene County
19075	Iowa - Grundy County
19077	Iowa - Guthrie County
19079	Iowa - Hamilton County
19081	Iowa - Hancock County
19083	Iowa - Hardin County
19085	Iowa - Harrison County
19087	Iowa - Henry County
19089	Iowa - Howard County
19091	Iowa - Humboldt County
19093	Iowa - Ida County
19095	Iowa - Iowa County
19097	Iowa - Jackson County
19099	Iowa - Jasper County
19101	Iowa - Jefferson County
19103	Iowa - Johnson County
19105	Iowa - Jones County
19107	Iowa - Keokuk County
19109	Iowa - Kossuth County
19111	Iowa - Lee County
19113	Iowa - Linn County
19115	Iowa - Louisa County
19117	Iowa - Lucas County
19119	Iowa - Lyon County
19121	Iowa - Madison County
19123	Iowa - Mahaska County
19125	Iowa - Marion County
19127	Iowa - Marshall County

19129	Iowa - Mills County
19131	Iowa - Mitchell County
19133	Iowa - Monona County
19135	Iowa - Monroe County
19137	Iowa - Montgomery County
19139	Iowa - Muscatine County
19141	Iowa - O'Brien County
19143	Iowa - Osceola County
19145	Iowa - Page County
19147	Iowa - Palo Alto County
19149	Iowa - Plymouth County
19151	Iowa - Pocahontas County
19153	Iowa - Polk County
19155	Iowa - Pottawattamie County
19157	Iowa - Poweshiek County
19159	Iowa - Ringgold County
19161	Iowa - Sac County
19163	Iowa - Scott County
19165	Iowa - Shelby County
19167	Iowa - Sioux County
19169	Iowa - Story County
19171	Iowa - Tama County
19173	Iowa - Taylor County
19175	Iowa - Union County
19177	Iowa - Van Buren County
19179	Iowa - Wapello County
19181	Iowa - Warren County
19183	Iowa - Washington County
19185	Iowa - Wayne County
19187	Iowa - Webster County
19189	Iowa - Winnebago County
19191	Iowa - Winneshiek County
19193	Iowa - Woodbury County
19195	Iowa - Worth County
19197	Iowa - Wright County
20001	Kansas - Allen County
20003	Kansas - Anderson County
20005	Kansas - Atchison County
20007	Kansas - Barber County
20009	Kansas - Barton County
20011	Kansas - Bourbon County
20013	Kansas - Brown County
20015	Kansas - Butler County
20017	Kansas - Chase County
20019	Kansas - Chautauqua County
20021	Kansas - Cherokee County
20023	Kansas - Cheyenne County
20025	Kansas - Clark County
20027	Kansas - Clay County
20029	Kansas - Cloud County
20031	Kansas - Coffey County
20033	Kansas - Comanche County
20035	Kansas - Cowley County
20037	Kansas - Crawford County

20039	Kansas - Decatur County
20041	Kansas - Dickinson County
20043	Kansas - Doniphan County
20045	Kansas - Douglas County
20047	Kansas - Edwards County
20049	Kansas - Elk County
20051	Kansas - Ellis County
20053	Kansas - Ellsworth County
20055	Kansas - Finney County
20057	Kansas - Ford County
20059	Kansas - Franklin County
20061	Kansas - Geary County
20063	Kansas - Gove County
20065	Kansas - Graham County
20067	Kansas - Grant County
20069	Kansas - Gray County
20071	Kansas - Greeley County
20073	Kansas - Greenwood County
20075	Kansas - Hamilton County
20077	Kansas - Harper County
20079	Kansas - Harvey County
20081	Kansas - Haskell County
20083	Kansas - Hodgeman County
20085	Kansas - Jackson County
20087	Kansas - Jefferson County
20089	Kansas - Jewell County
20091	Kansas - Johnson County
20093	Kansas - Kearny County
20095	Kansas - Kingman County
20097	Kansas - Kiowa County
20099	Kansas - Labette County
20101	Kansas - Lane County
20103	Kansas - Leavenworth County
20105	Kansas - Lincoln County
20107	Kansas - Linn County
20109	Kansas - Logan County
20111	Kansas - Lyon County
20113	Kansas - McPherson County
20115	Kansas - Marion County
20117	Kansas - Marshall County
20119	Kansas - Meade County
20121	Kansas - Miami County
20123	Kansas - Mitchell County
20125	Kansas - Montgomery County
20127	Kansas - Morris County
20129	Kansas - Morton County
20131	Kansas - Nemaha County
20133	Kansas - Neosho County
20135	Kansas - Ness County
20137	Kansas - Norton County
20139	Kansas - Osage County
20141	Kansas - Osborne County
20143	Kansas - Ottawa County
20145	Kansas - Pawnee County

20147	Kansas - Phillips County
20149	Kansas - Pottawatomie County
20151	Kansas - Pratt County
20153	Kansas - Rawlins County
20155	Kansas - Reno County
20157	Kansas - Republic County
20159	Kansas - Rice County
20161	Kansas - Riley County
20163	Kansas - Rooks County
20165	Kansas - Rush County
20167	Kansas - Russell County
20169	Kansas - Saline County
20171	Kansas - Scott County
20173	Kansas - Sedgwick County
20175	Kansas - Seward County
20177	Kansas - Shawnee County
20179	Kansas - Sheridan County
20181	Kansas - Sherman County
20183	Kansas - Smith County
20185	Kansas - Stafford County
20187	Kansas - Stanton County
20189	Kansas - Stevens County
20191	Kansas - Sumner County
20193	Kansas - Thomas County
20195	Kansas - Trego County
20197	Kansas - Wabaunsee County
20199	Kansas - Wallace County
20201	Kansas - Washington County
20203	Kansas - Wichita County
20205	Kansas - Wilson County
20207	Kansas - Woodson County
20209	Kansas - Wyandotte County
21001	Kentucky - Adair County
21003	Kentucky - Allen County
21005	Kentucky - Anderson County
21007	Kentucky - Ballard County
21009	Kentucky - Barren County
21011	Kentucky - Bath County
21013	Kentucky - Bell County
21015	Kentucky - Boone County
21017	Kentucky - Bourbon County
21019	Kentucky - Boyd County
21021	Kentucky - Boyle County
21023	Kentucky - Bracken County
21025	Kentucky - Breathitt County
21027	Kentucky - Breckinridge County
21029	Kentucky - Bullitt County
21031	Kentucky - Butler County
21033	Kentucky - Caldwell County
21035	Kentucky - Calloway County
21037	Kentucky - Campbell County
21039	Kentucky - Carlisle County
21041	Kentucky - Carroll County
21043	Kentucky - Carter County

21045	Kentucky - Casey County
21047	Kentucky - Christian County
21049	Kentucky - Clark County
21051	Kentucky - Clay County
21053	Kentucky - Clinton County
21055	Kentucky - Crittenden County
21057	Kentucky - Cumberland County
21059	Kentucky - Daviess County
21061	Kentucky - Edmonson County
21063	Kentucky - Elliott County
21065	Kentucky - Estill County
21067	Kentucky - Fayette County
21069	Kentucky - Fleming County
21071	Kentucky - Floyd County
21073	Kentucky - Franklin County
21075	Kentucky - Fulton County
21077	Kentucky - Gallatin County
21079	Kentucky - Garrard County
21081	Kentucky - Grant County
21083	Kentucky - Graves County
21085	Kentucky - Grayson County
21087	Kentucky - Green County
21089	Kentucky - Greenup County
21091	Kentucky - Hancock County
21093	Kentucky - Hardin County
21095	Kentucky - Harlan County
21097	Kentucky - Harrison County
21099	Kentucky - Hart County
21101	Kentucky - Henderson County
21103	Kentucky - Henry County
21105	Kentucky - Hickman County
21107	Kentucky - Hopkins County
21109	Kentucky - Jackson County
21111	Kentucky - Jefferson County
21113	Kentucky - Jessamine County
21115	Kentucky - Johnson County
21117	Kentucky - Kenton County
21119	Kentucky - Knott County
21121	Kentucky - Knox County
21123	Kentucky - Larue County
21125	Kentucky - Laurel County
21127	Kentucky - Lawrence County
21129	Kentucky - Lee County
21131	Kentucky - Leslie County
21133	Kentucky - Letcher County
21135	Kentucky - Lewis County
21137	Kentucky - Lincoln County
21139	Kentucky - Livingston County
21141	Kentucky - Logan County
21143	Kentucky - Lyon County
21145	Kentucky - McCracken County
21147	Kentucky - McCreary County
21149	Kentucky - McLean County
21151	Kentucky - Madison County

21153	Kentucky - Magoffin County
21155	Kentucky - Marion County
21157	Kentucky - Marshall County
21159	Kentucky - Martin County
21161	Kentucky - Mason County
21163	Kentucky - Meade County
21165	Kentucky - Menifee County
21167	Kentucky - Mercer County
21169	Kentucky - Metcalfe County
21171	Kentucky - Monroe County
21173	Kentucky - Montgomery County
21175	Kentucky - Morgan County
21177	Kentucky - Muhlenberg County
21179	Kentucky - Nelson County
21181	Kentucky - Nicholas County
21183	Kentucky - Ohio County
21185	Kentucky - Oldham County
21187	Kentucky - Owen County
21189	Kentucky - Owsley County
21191	Kentucky - Pendleton County
21193	Kentucky - Perry County
21195	Kentucky - Pike County
21197	Kentucky - Powell County
21199	Kentucky - Pulaski County
21201	Kentucky - Robertson County
21203	Kentucky - Rockcastle County
21205	Kentucky - Rowan County
21207	Kentucky - Russell County
21209	Kentucky - Scott County
21211	Kentucky - Shelby County
21213	Kentucky - Simpson County
21215	Kentucky - Spencer County
21217	Kentucky - Taylor County
21219	Kentucky - Todd County
21221	Kentucky - Trigg County
21223	Kentucky - Trimble County
21225	Kentucky - Union County
21227	Kentucky - Warren County
21229	Kentucky - Washington County
21231	Kentucky - Wayne County
21233	Kentucky - Webster County
21235	Kentucky - Whitley County
21237	Kentucky - Wolfe County
21239	Kentucky - Woodford County
22001	Louisiana - Acadia Parish
22003	Louisiana - Allen Parish
22005	Louisiana - Ascension Parish
22007	Louisiana - Assumption Parish
22009	Louisiana - Avoyelles Parish
22011	Louisiana - Beauregard Parish
22013	Louisiana - Bienville Parish
22015	Louisiana - Bossier Parish
22017	Louisiana - Caddo Parish
22019	Louisiana - Calcasieu Parish

22021	Louisiana - Caldwell Parish
22023	Louisiana - Cameron Parish
22025	Louisiana - Catahoula Parish
22027	Louisiana - Claiborne Parish
22029	Louisiana - Concordia Parish
22031	Louisiana - De Soto Parish
22033	Louisiana - East Baton Rouge Parish
22035	Louisiana - East Carroll Parish
22037	Louisiana - East Feliciana Parish
22039	Louisiana - Evangeline Parish
22041	Louisiana - Franklin Parish
22043	Louisiana - Grant Parish
22045	Louisiana - Iberia Parish
22047	Louisiana - Iberville Parish
22049	Louisiana - Jackson Parish
22051	Louisiana - Jefferson Parish
22053	Louisiana - Jefferson Davis Parish
22055	Louisiana - Lafayette Parish
22057	Louisiana - Lafourche Parish
22059	Louisiana - LaSalle Parish
22061	Louisiana - Lincoln Parish
22063	Louisiana - Livingston Parish
22065	Louisiana - Madison Parish
22067	Louisiana - Morehouse Parish
22069	Louisiana - Natchitoches Parish
22071	Louisiana - Orleans Parish
22073	Louisiana - Ouachita Parish
22075	Louisiana - Plaquemines Parish
22077	Louisiana - Pointe Coupee Parish
22079	Louisiana - Rapides Parish
22081	Louisiana - Red River Parish
22083	Louisiana - Richland Parish
22085	Louisiana - Sabine Parish
22087	Louisiana - St. Bernard Parish
22089	Louisiana - St. Charles Parish
22091	Louisiana - St. Helena Parish
22093	Louisiana - St. James Parish
22095	Louisiana - St. John the Baptist Parish
22097	Louisiana - St. Landry Parish
22099	Louisiana - St. Martin Parish
22101	Louisiana - St. Mary Parish
22103	Louisiana - St. Tammany Parish
22105	Louisiana - Tangipahoa Parish
22107	Louisiana - Tensas Parish
22109	Louisiana - Terrebonne Parish
22111	Louisiana - Union Parish
22113	Louisiana - Vermilion Parish
22115	Louisiana - Vernon Parish
22117	Louisiana - Washington Parish
22119	Louisiana - Webster Parish
22121	Louisiana - West Baton Rouge Parish
22123	Louisiana - West Carroll Parish
22125	Louisiana - West Feliciana Parish
22127	Louisiana - Winn Parish

23001	Maine - Androscoggin County
23003	Maine - Aroostook County
23005	Maine - Cumberland County
23007	Maine - Franklin County
23009	Maine - Hancock County
23011	Maine - Kennebec County
23013	Maine - Knox County
23015	Maine - Lincoln County
23017	Maine - Oxford County
23019	Maine - Penobscot County
23021	Maine - Piscataquis County
23023	Maine - Sagadahoc County
23025	Maine - Somerset County
23027	Maine - Waldo County
23029	Maine - Washington County
23031	Maine - York County
24001	Maryland - Allegany County
24003	Maryland - Anne Arundel County
24005	Maryland - Baltimore County
24009	Maryland - Calvert County
24011	Maryland - Caroline County
24013	Maryland - Carroll County
24015	Maryland - Cecil County
24017	Maryland - Charles County
24019	Maryland - Dorchester County
24021	Maryland - Frederick County
24023	Maryland - Garrett County
24025	Maryland - Harford County
24027	Maryland - Howard County
24029	Maryland - Kent County
24031	Maryland - Montgomery County
24033	Maryland - Prince George's County
24035	Maryland - Queen Anne's County
24037	Maryland - St. Mary's County
24039	Maryland - Somerset County
24041	Maryland - Talbot County
24043	Maryland - Washington County
24045	Maryland - Wicomico County
24047	Maryland - Worcester County
24510	Maryland - Baltimore city
25001	Massachusetts - Barnstable County
25003	Massachusetts - Berkshire County
25005	Massachusetts - Bristol County
25007	Massachusetts - Dukes County
25009	Massachusetts - Essex County
25011	Massachusetts - Franklin County
25013	Massachusetts - Hampden County
25015	Massachusetts - Hampshire County
25017	Massachusetts - Middlesex County
25019	Massachusetts - Nantucket County
25021	Massachusetts - Norfolk County
25023	Massachusetts - Plymouth County
25025	Massachusetts - Suffolk County
25027	Massachusetts - Worcester County

26001	Michigan - Alcona County
26003	Michigan - Alger County
26005	Michigan - Allegan County
26007	Michigan - Alpena County
26009	Michigan - Antrim County
26011	Michigan - Arenac County
26013	Michigan - Baraga County
26015	Michigan - Barry County
26017	Michigan - Bay County
26019	Michigan - Benzie County
26021	Michigan - Berrien County
26023	Michigan - Branch County
26025	Michigan - Calhoun County
26027	Michigan - Cass County
26029	Michigan - Charlevoix County
26031	Michigan - Cheboygan County
26033	Michigan - Chippewa County
26035	Michigan - Clare County
26037	Michigan - Clinton County
26039	Michigan - Crawford County
26041	Michigan - Delta County
26043	Michigan - Dickinson County
26045	Michigan - Eaton County
26047	Michigan - Emmet County
26049	Michigan - Genesee County
26051	Michigan - Gladwin County
26053	Michigan - Gogebic County
26055	Michigan - Grand Traverse County
26057	Michigan - Gratiot County
26059	Michigan - Hillsdale County
26061	Michigan - Houghton County
26063	Michigan - Huron County
26065	Michigan - Ingham County
26067	Michigan - Ionia County
26069	Michigan - Iosco County
26071	Michigan - Iron County
26073	Michigan - Isabella County
26075	Michigan - Jackson County
26077	Michigan - Kalamazoo County
26079	Michigan - Kalkaska County
26081	Michigan - Kent County
26083	Michigan - Keweenaw County
26085	Michigan - Lake County
26087	Michigan - Lapeer County
26089	Michigan - Leelanau County
26091	Michigan - Lenawee County
26093	Michigan - Livingston County
26095	Michigan - Luce County
26097	Michigan - Mackinac County
26099	Michigan - Macomb County
26101	Michigan - Manistee County
26103	Michigan - Marquette County
26105	Michigan - Mason County
26107	Michigan - Mecosta County

26109	Michigan - Menominee County
26111	Michigan - Midland County
26113	Michigan - Missaukee County
26115	Michigan - Monroe County
26117	Michigan - Montcalm County
26119	Michigan - Montmorency County
26121	Michigan - Muskegon County
26123	Michigan - Newaygo County
26125	Michigan - Oakland County
26127	Michigan - Oceana County
26129	Michigan - Ogemaw County
26131	Michigan - Ontonagon County
26133	Michigan - Osceola County
26135	Michigan - Oscoda County
26137	Michigan - Otsego County
26139	Michigan - Ottawa County
26141	Michigan - Presque Isle County
26143	Michigan - Roscommon County
26145	Michigan - Saginaw County
26147	Michigan - St. Clair County
26149	Michigan - St. Joseph County
26151	Michigan - Sanilac County
26153	Michigan - Schoolcraft County
26155	Michigan - Shiawassee County
26157	Michigan - Tuscola County
26159	Michigan - Van Buren County
26161	Michigan - Washtenaw County
26163	Michigan - Wayne County
26165	Michigan - Wexford County
27001	Minnesota - Aitkin County
27003	Minnesota - Anoka County
27005	Minnesota - Becker County
27007	Minnesota - Beltrami County
27009	Minnesota - Benton County
27011	Minnesota - Big Stone County
27013	Minnesota - Blue Earth County
27015	Minnesota - Brown County
27017	Minnesota - Carlton County
27019	Minnesota - Carver County
27021	Minnesota - Cass County
27023	Minnesota - Chippewa County
27025	Minnesota - Chisago County
27027	Minnesota - Clay County
27029	Minnesota - Clearwater County
27031	Minnesota - Cook County
27033	Minnesota - Cottonwood County
27035	Minnesota - Crow Wing County
27037	Minnesota - Dakota County
27039	Minnesota - Dodge County
27041	Minnesota - Douglas County
27043	Minnesota - Faribault County
27045	Minnesota - Fillmore County
27047	Minnesota - Freeborn County
27049	Minnesota - Goodhue County

27051	Minnesota - Grant County
27053	Minnesota - Hennepin County
27055	Minnesota - Houston County
27057	Minnesota - Hubbard County
27059	Minnesota - Isanti County
27061	Minnesota - Itasca County
27063	Minnesota - Jackson County
27065	Minnesota - Kanabec County
27067	Minnesota - Kandiyohi County
27069	Minnesota - Kittson County
27071	Minnesota - Koochiching County
27073	Minnesota - Lac qui Parle County
27075	Minnesota - Lake County
27077	Minnesota - Lake of the Woods County
27079	Minnesota - Le Sueur County
27081	Minnesota - Lincoln County
27083	Minnesota - Lyon County
27085	Minnesota - McLeod County
27087	Minnesota - Mahnommen County
27089	Minnesota - Marshall County
27091	Minnesota - Martin County
27093	Minnesota - Meeker County
27095	Minnesota - Mille Lacs County
27097	Minnesota - Morrison County
27099	Minnesota - Mower County
27101	Minnesota - Murray County
27103	Minnesota - Nicollet County
27105	Minnesota - Nobles County
27107	Minnesota - Norman County
27109	Minnesota - Olmsted County
27111	Minnesota - Otter Tail County
27113	Minnesota - Pennington County
27115	Minnesota - Pine County
27117	Minnesota - Pipestone County
27119	Minnesota - Polk County
27121	Minnesota - Pope County
27123	Minnesota - Ramsey County
27125	Minnesota - Red Lake County
27127	Minnesota - Redwood County
27129	Minnesota - Renville County
27131	Minnesota - Rice County
27133	Minnesota - Rock County
27135	Minnesota - Roseau County
27137	Minnesota - St. Louis County
27139	Minnesota - Scott County
27141	Minnesota - Sherburne County
27143	Minnesota - Sibley County
27145	Minnesota - Stearns County
27147	Minnesota - Steele County
27149	Minnesota - Stevens County
27151	Minnesota - Swift County
27153	Minnesota - Todd County
27155	Minnesota - Traverse County
27157	Minnesota - Wabasha County

27159	Minnesota - Wadena County
27161	Minnesota - Waseca County
27163	Minnesota - Washington County
27165	Minnesota - Watonwan County
27167	Minnesota - Wilkin County
27169	Minnesota - Winona County
27171	Minnesota - Wright County
27173	Minnesota - Yellow Medicine County
28001	Mississippi - Adams County
28003	Mississippi - Alcorn County
28005	Mississippi - Amite County
28007	Mississippi - Attala County
28009	Mississippi - Benton County
28011	Mississippi - Bolivar County
28013	Mississippi - Calhoun County
28015	Mississippi - Carroll County
28017	Mississippi - Chickasaw County
28019	Mississippi - Choctaw County
28021	Mississippi - Claiborne County
28023	Mississippi - Clarke County
28025	Mississippi - Clay County
28027	Mississippi - Coahoma County
28029	Mississippi - Copiah County
28031	Mississippi - Covington County
28033	Mississippi - DeSoto County
28035	Mississippi - Forrest County
28037	Mississippi - Franklin County
28039	Mississippi - George County
28041	Mississippi - Greene County
28043	Mississippi - Grenada County
28045	Mississippi - Hancock County
28047	Mississippi - Harrison County
28049	Mississippi - Hinds County
28051	Mississippi - Holmes County
28053	Mississippi - Humphreys County
28055	Mississippi - Issaquena County
28057	Mississippi - Itawamba County
28059	Mississippi - Jackson County
28061	Mississippi - Jasper County
28063	Mississippi - Jefferson County
28065	Mississippi - Jefferson Davis County
28067	Mississippi - Jones County
28069	Mississippi - Kemper County
28071	Mississippi - Lafayette County
28073	Mississippi - Lamar County
28075	Mississippi - Lauderdale County
28077	Mississippi - Lawrence County
28079	Mississippi - Leake County
28081	Mississippi - Lee County
28083	Mississippi - Leflore County
28085	Mississippi - Lincoln County
28087	Mississippi - Lowndes County
28089	Mississippi - Madison County
28091	Mississippi - Marion County

28093	Mississippi - Marshall County
28095	Mississippi - Monroe County
28097	Mississippi - Montgomery County
28099	Mississippi - Neshoba County
28101	Mississippi - Newton County
28103	Mississippi - Noxubee County
28105	Mississippi - Oktibbeha County
28107	Mississippi - Panola County
28109	Mississippi - Pearl River County
28111	Mississippi - Perry County
28113	Mississippi - Pike County
28115	Mississippi - Pontotoc County
28117	Mississippi - Prentiss County
28119	Mississippi - Quitman County
28121	Mississippi - Rankin County
28123	Mississippi - Scott County
28125	Mississippi - Sharkey County
28127	Mississippi - Simpson County
28129	Mississippi - Smith County
28131	Mississippi - Stone County
28133	Mississippi - Sunflower County
28135	Mississippi - Tallahatchie County
28137	Mississippi - Tate County
28139	Mississippi - Tippah County
28141	Mississippi - Tishomingo County
28143	Mississippi - Tunica County
28145	Mississippi - Union County
28147	Mississippi - Walthall County
28149	Mississippi - Warren County
28151	Mississippi - Washington County
28153	Mississippi - Wayne County
28155	Mississippi - Webster County
28157	Mississippi - Wilkinson County
28159	Mississippi - Winston County
28161	Mississippi - Yalobusha County
28163	Mississippi - Yazoo County
29001	Missouri - Adair County
29003	Missouri - Andrew County
29005	Missouri - Atchison County
29007	Missouri - Audrain County
29009	Missouri - Barry County
29011	Missouri - Barton County
29013	Missouri - Bates County
29015	Missouri - Benton County
29017	Missouri - Bollinger County
29019	Missouri - Boone County
29021	Missouri - Buchanan County
29023	Missouri - Butler County
29025	Missouri - Caldwell County
29027	Missouri - Callaway County
29029	Missouri - Camden County
29031	Missouri - Cape Girardeau County
29033	Missouri - Carroll County
29035	Missouri - Carter County

29037	Missouri - Cass County
29039	Missouri - Cedar County
29041	Missouri - Chariton County
29043	Missouri - Christian County
29045	Missouri - Clark County
29047	Missouri - Clay County
29049	Missouri - Clinton County
29051	Missouri - Cole County
29053	Missouri - Cooper County
29055	Missouri - Crawford County
29057	Missouri - Dade County
29059	Missouri - Dallas County
29061	Missouri - Daviess County
29063	Missouri - DeKalb County
29065	Missouri - Dent County
29067	Missouri - Douglas County
29069	Missouri - Dunklin County
29071	Missouri - Franklin County
29073	Missouri - Gasconade County
29075	Missouri - Gentry County
29077	Missouri - Greene County
29079	Missouri - Grundy County
29081	Missouri - Harrison County
29083	Missouri - Henry County
29085	Missouri - Hickory County
29087	Missouri - Holt County
29089	Missouri - Howard County
29091	Missouri - Howell County
29093	Missouri - Iron County
29095	Missouri - Jackson County
29097	Missouri - Jasper County
29099	Missouri - Jefferson County
29101	Missouri - Johnson County
29103	Missouri - Knox County
29105	Missouri - Laclede County
29107	Missouri - Lafayette County
29109	Missouri - Lawrence County
29111	Missouri - Lewis County
29113	Missouri - Lincoln County
29115	Missouri - Linn County
29117	Missouri - Livingston County
29119	Missouri - McDonald County
29121	Missouri - Macon County
29123	Missouri - Madison County
29125	Missouri - Maries County
29127	Missouri - Marion County
29129	Missouri - Mercer County
29131	Missouri - Miller County
29133	Missouri - Mississippi County
29135	Missouri - Moniteau County
29137	Missouri - Monroe County
29139	Missouri - Montgomery County
29141	Missouri - Morgan County
29143	Missouri - New Madrid County

29145	Missouri - Newton County
29147	Missouri - Nodaway County
29149	Missouri - Oregon County
29151	Missouri - Osage County
29153	Missouri - Ozark County
29155	Missouri - Pemiscot County
29157	Missouri - Perry County
29159	Missouri - Pettis County
29161	Missouri - Phelps County
29163	Missouri - Pike County
29165	Missouri - Platte County
29167	Missouri - Polk County
29169	Missouri - Pulaski County
29171	Missouri - Putnam County
29173	Missouri - Ralls County
29175	Missouri - Randolph County
29177	Missouri - Ray County
29179	Missouri - Reynolds County
29181	Missouri - Ripley County
29183	Missouri - St. Charles County
29185	Missouri - St. Clair County
29186	Missouri - Ste. Genevieve County
29187	Missouri - St. Francois County
29189	Missouri - St. Louis County
29195	Missouri - Saline County
29197	Missouri - Schuyler County
29199	Missouri - Scotland County
29201	Missouri - Scott County
29203	Missouri - Shannon County
29205	Missouri - Shelby County
29207	Missouri - Stoddard County
29209	Missouri - Stone County
29211	Missouri - Sullivan County
29213	Missouri - Taney County
29215	Missouri - Texas County
29217	Missouri - Vernon County
29219	Missouri - Warren County
29221	Missouri - Washington County
29223	Missouri - Wayne County
29225	Missouri - Webster County
29227	Missouri - Worth County
29229	Missouri - Wright County
29510	Missouri - St. Louis city
30001	Montana - Beaverhead County
30003	Montana - Big Horn County
30005	Montana - Blaine County
30007	Montana - Broadwater County
30009	Montana - Carbon County
30011	Montana - Carter County
30013	Montana - Cascade County
30015	Montana - Chouteau County
30017	Montana - Custer County
30019	Montana - Daniels County
30021	Montana - Dawson County

30023	Montana - Deer Lodge County
30025	Montana - Fallon County
30027	Montana - Fergus County
30029	Montana - Flathead County
30031	Montana - Gallatin County
30033	Montana - Garfield County
30035	Montana - Glacier County
30037	Montana - Golden Valley County
30039	Montana - Granite County
30041	Montana - Hill County
30043	Montana - Jefferson County
30045	Montana - Judith Basin County
30047	Montana - Lake County
30049	Montana - Lewis and Clark County
30051	Montana - Liberty County
30053	Montana - Lincoln County
30055	Montana - McCone County
30057	Montana - Madison County
30059	Montana - Meagher County
30061	Montana - Mineral County
30063	Montana - Missoula County
30065	Montana - Musselshell County
30067	Montana - Park County
30069	Montana - Petroleum County
30071	Montana - Phillips County
30073	Montana - Pondera County
30075	Montana - Powder River County
30077	Montana - Powell County
30079	Montana - Prairie County
30081	Montana - Ravalli County
30083	Montana - Richland County
30085	Montana - Roosevelt County
30087	Montana - Rosebud County
30089	Montana - Sanders County
30091	Montana - Sheridan County
30093	Montana - Silver Bow County
30095	Montana - Stillwater County
30097	Montana - Sweet Grass County
30099	Montana - Teton County
30101	Montana - Toole County
30103	Montana - Treasure County
30105	Montana - Valley County
30107	Montana - Wheatland County
30109	Montana - Wibaux County
30111	Montana - Yellowstone County
31001	Nebraska - Adams County
31003	Nebraska - Antelope County
31005	Nebraska - Arthur County
31007	Nebraska - Banner County
31009	Nebraska - Blaine County
31011	Nebraska - Boone County
31013	Nebraska - Box Butte County
31015	Nebraska - Boyd County
31017	Nebraska - Brown County

31019	Nebraska - Buffalo County
31021	Nebraska - Burt County
31023	Nebraska - Butler County
31025	Nebraska - Cass County
31027	Nebraska - Cedar County
31029	Nebraska - Chase County
31031	Nebraska - Cherry County
31033	Nebraska - Cheyenne County
31035	Nebraska - Clay County
31037	Nebraska - Colfax County
31039	Nebraska - Cuming County
31041	Nebraska - Custer County
31043	Nebraska - Dakota County
31045	Nebraska - Dawes County
31047	Nebraska - Dawson County
31049	Nebraska - Deuel County
31051	Nebraska - Dixon County
31053	Nebraska - Dodge County
31055	Nebraska - Douglas County
31057	Nebraska - Dundy County
31059	Nebraska - Fillmore County
31061	Nebraska - Franklin County
31063	Nebraska - Frontier County
31065	Nebraska - Furnas County
31067	Nebraska - Gage County
31069	Nebraska - Garden County
31071	Nebraska - Garfield County
31073	Nebraska - Gosper County
31075	Nebraska - Grant County
31077	Nebraska - Greeley County
31079	Nebraska - Hall County
31081	Nebraska - Hamilton County
31083	Nebraska - Harlan County
31085	Nebraska - Hayes County
31087	Nebraska - Hitchcock County
31089	Nebraska - Holt County
31091	Nebraska - Hooker County
31093	Nebraska - Howard County
31095	Nebraska - Jefferson County
31097	Nebraska - Johnson County
31099	Nebraska - Kearney County
31101	Nebraska - Keith County
31103	Nebraska - Keya Paha County
31105	Nebraska - Kimball County
31107	Nebraska - Knox County
31109	Nebraska - Lancaster County
31111	Nebraska - Lincoln County
31113	Nebraska - Logan County
31115	Nebraska - Loup County
31117	Nebraska - McPherson County
31119	Nebraska - Madison County
31121	Nebraska - Merrick County
31123	Nebraska - Morrill County
31125	Nebraska - Nance County

31127	Nebraska - Nemaha County
31129	Nebraska - Nuckolls County
31131	Nebraska - Otoe County
31133	Nebraska - Pawnee County
31135	Nebraska - Perkins County
31137	Nebraska - Phelps County
31139	Nebraska - Pierce County
31141	Nebraska - Platte County
31143	Nebraska - Polk County
31145	Nebraska - Red Willow County
31147	Nebraska - Richardson County
31149	Nebraska - Rock County
31151	Nebraska - Saline County
31153	Nebraska - Sarpy County
31155	Nebraska - Saunders County
31157	Nebraska - Scotts Bluff County
31159	Nebraska - Seward County
31161	Nebraska - Sheridan County
31163	Nebraska - Sherman County
31165	Nebraska - Sioux County
31167	Nebraska - Stanton County
31169	Nebraska - Thayer County
31171	Nebraska - Thomas County
31173	Nebraska - Thurston County
31175	Nebraska - Valley County
31177	Nebraska - Washington County
31179	Nebraska - Wayne County
31181	Nebraska - Webster County
31183	Nebraska - Wheeler County
31185	Nebraska - York County
32001	Nevada - Churchill County
32003	Nevada - Clark County
32005	Nevada - Douglas County
32007	Nevada - Elko County
32009	Nevada - Esmeralda County
32011	Nevada - Eureka County
32013	Nevada - Humboldt County
32015	Nevada - Lander County
32017	Nevada - Lincoln County
32019	Nevada - Lyon County
32021	Nevada - Mineral County
32023	Nevada - Nye County
32027	Nevada - Pershing County
32029	Nevada - Storey County
32031	Nevada - Washoe County
32033	Nevada - White Pine County
32510	Nevada - Carson City
33001	New Hampshire - Belknap County
33003	New Hampshire - Carroll County
33005	New Hampshire - Cheshire County
33007	New Hampshire - Coos County
33009	New Hampshire - Grafton County
33011	New Hampshire - Hillsborough County
33013	New Hampshire - Merrimack County

33015	New Hampshire - Rockingham County
33017	New Hampshire - Strafford County
33019	New Hampshire - Sullivan County
34001	New Jersey - Atlantic County
34003	New Jersey - Bergen County
34005	New Jersey - Burlington County
34007	New Jersey - Camden County
34009	New Jersey - Cape May County
34011	New Jersey - Cumberland County
34013	New Jersey - Essex County
34015	New Jersey - Gloucester County
34017	New Jersey - Hudson County
34019	New Jersey - Hunterdon County
34021	New Jersey - Mercer County
34023	New Jersey - Middlesex County
34025	New Jersey - Monmouth County
34027	New Jersey - Morris County
34029	New Jersey - Ocean County
34031	New Jersey - Passaic County
34033	New Jersey - Salem County
34035	New Jersey - Somerset County
34037	New Jersey - Sussex County
34039	New Jersey - Union County
34041	New Jersey - Warren County
35001	New Mexico - Bernalillo County
35003	New Mexico - Catron County
35005	New Mexico - Chaves County
35006	New Mexico - Cibola County
35007	New Mexico - Colfax County
35009	New Mexico - Curry County
35011	New Mexico - De Baca County
35013	New Mexico - Doña Ana County
35015	New Mexico - Eddy County
35017	New Mexico - Grant County
35019	New Mexico - Guadalupe County
35021	New Mexico - Harding County
35023	New Mexico - Hidalgo County
35025	New Mexico - Lea County
35027	New Mexico - Lincoln County
35028	New Mexico - Los Alamos County
35029	New Mexico - Luna County
35031	New Mexico - McKinley County
35033	New Mexico - Mora County
35035	New Mexico - Otero County
35037	New Mexico - Quay County
35039	New Mexico - Rio Arriba County
35041	New Mexico - Roosevelt County
35043	New Mexico - Sandoval County
35045	New Mexico - San Juan County
35047	New Mexico - San Miguel County
35049	New Mexico - Santa Fe County
35051	New Mexico - Sierra County
35053	New Mexico - Socorro County
35055	New Mexico - Taos County

35057	New Mexico - Torrance County
35059	New Mexico - Union County
35061	New Mexico - Valencia County
36001	New York - Albany County
36003	New York - Allegany County
36005	New York - Bronx County
36007	New York - Broome County
36009	New York - Cattaraugus County
36011	New York - Cayuga County
36013	New York - Chautauqua County
36015	New York - Chemung County
36017	New York - Chenango County
36019	New York - Clinton County
36021	New York - Columbia County
36023	New York - Cortland County
36025	New York - Delaware County
36027	New York - Dutchess County
36029	New York - Erie County
36031	New York - Essex County
36033	New York - Franklin County
36035	New York - Fulton County
36037	New York - Genesee County
36039	New York - Greene County
36041	New York - Hamilton County
36043	New York - Herkimer County
36045	New York - Jefferson County
36047	New York - Kings County
36049	New York - Lewis County
36051	New York - Livingston County
36053	New York - Madison County
36055	New York - Monroe County
36057	New York - Montgomery County
36059	New York - Nassau County
36061	New York - New York County
36063	New York - Niagara County
36065	New York - Oneida County
36067	New York - Onondaga County
36069	New York - Ontario County
36071	New York - Orange County
36073	New York - Orleans County
36075	New York - Oswego County
36077	New York - Otsego County
36079	New York - Putnam County
36081	New York - Queens County
36083	New York - Rensselaer County
36085	New York - Richmond County
36087	New York - Rockland County
36089	New York - St. Lawrence County
36091	New York - Saratoga County
36093	New York - Schenectady County
36095	New York - Schoharie County
36097	New York - Schuyler County
36099	New York - Seneca County
36101	New York - Steuben County

36103	New York - Suffolk County
36105	New York - Sullivan County
36107	New York - Tioga County
36109	New York - Tompkins County
36111	New York - Ulster County
36113	New York - Warren County
36115	New York - Washington County
36117	New York - Wayne County
36119	New York - Westchester County
36121	New York - Wyoming County
36123	New York - Yates County
37001	North Carolina - Alamance County
37003	North Carolina - Alexander County
37005	North Carolina - Alleghany County
37007	North Carolina - Anson County
37009	North Carolina - Ashe County
37011	North Carolina - Avery County
37013	North Carolina - Beaufort County
37015	North Carolina - Bertie County
37017	North Carolina - Bladen County
37019	North Carolina - Brunswick County
37021	North Carolina - Buncombe County
37023	North Carolina - Burke County
37025	North Carolina - Cabarrus County
37027	North Carolina - Caldwell County
37029	North Carolina - Camden County
37031	North Carolina - Carteret County
37033	North Carolina - Caswell County
37035	North Carolina - Catawba County
37037	North Carolina - Chatham County
37039	North Carolina - Cherokee County
37041	North Carolina - Chowan County
37043	North Carolina - Clay County
37045	North Carolina - Cleveland County
37047	North Carolina - Columbus County
37049	North Carolina - Craven County
37051	North Carolina - Cumberland County
37053	North Carolina - Currituck County
37055	North Carolina - Dare County
37057	North Carolina - Davidson County
37059	North Carolina - Davie County
37061	North Carolina - Duplin County
37063	North Carolina - Durham County
37065	North Carolina - Edgecombe County
37067	North Carolina - Forsyth County
37069	North Carolina - Franklin County
37071	North Carolina - Gaston County
37073	North Carolina - Gates County
37075	North Carolina - Graham County
37077	North Carolina - Granville County
37079	North Carolina - Greene County
37081	North Carolina - Guilford County
37083	North Carolina - Halifax County
37085	North Carolina - Harnett County

37087	North Carolina - Haywood County
37089	North Carolina - Henderson County
37091	North Carolina - Hertford County
37093	North Carolina - Hoke County
37095	North Carolina - Hyde County
37097	North Carolina - Iredell County
37099	North Carolina - Jackson County
37101	North Carolina - Johnston County
37103	North Carolina - Jones County
37105	North Carolina - Lee County
37107	North Carolina - Lenoir County
37109	North Carolina - Lincoln County
37111	North Carolina - McDowell County
37113	North Carolina - Macon County
37115	North Carolina - Madison County
37117	North Carolina - Martin County
37119	North Carolina - Mecklenburg County
37121	North Carolina - Mitchell County
37123	North Carolina - Montgomery County
37125	North Carolina - Moore County
37127	North Carolina - Nash County
37129	North Carolina - New Hanover County
37131	North Carolina - Northampton County
37133	North Carolina - Onslow County
37135	North Carolina - Orange County
37137	North Carolina - Pamlico County
37139	North Carolina - Pasquotank County
37141	North Carolina - Pender County
37143	North Carolina - Perquimans County
37145	North Carolina - Person County
37147	North Carolina - Pitt County
37149	North Carolina - Polk County
37151	North Carolina - Randolph County
37153	North Carolina - Richmond County
37155	North Carolina - Robeson County
37157	North Carolina - Rockingham County
37159	North Carolina - Rowan County
37161	North Carolina - Rutherford County
37163	North Carolina - Sampson County
37165	North Carolina - Scotland County
37167	North Carolina - Stanly County
37169	North Carolina - Stokes County
37171	North Carolina - Surry County
37173	North Carolina - Swain County
37175	North Carolina - Transylvania County
37177	North Carolina - Tyrrell County
37179	North Carolina - Union County
37181	North Carolina - Vance County
37183	North Carolina - Wake County
37185	North Carolina - Warren County
37187	North Carolina - Washington County
37189	North Carolina - Watauga County
37191	North Carolina - Wayne County
37193	North Carolina - Wilkes County

37195	North Carolina - Wilson County
37197	North Carolina - Yadkin County
37199	North Carolina - Yancey County
38001	North Dakota - Adams County
38003	North Dakota - Barnes County
38005	North Dakota - Benson County
38007	North Dakota - Billings County
38009	North Dakota - Bottineau County
38011	North Dakota - Bowman County
38013	North Dakota - Burke County
38015	North Dakota - Burleigh County
38017	North Dakota - Cass County
38019	North Dakota - Cavalier County
38021	North Dakota - Dickey County
38023	North Dakota - Divide County
38025	North Dakota - Dunn County
38027	North Dakota - Eddy County
38029	North Dakota - Emmons County
38031	North Dakota - Foster County
38033	North Dakota - Golden Valley County
38035	North Dakota - Grand Forks County
38037	North Dakota - Grant County
38039	North Dakota - Griggs County
38041	North Dakota - Hettinger County
38043	North Dakota - Kidder County
38045	North Dakota - LaMoure County
38047	North Dakota - Logan County
38049	North Dakota - McHenry County
38051	North Dakota - McIntosh County
38053	North Dakota - McKenzie County
38055	North Dakota - McLean County
38057	North Dakota - Mercer County
38059	North Dakota - Morton County
38061	North Dakota - Mountrail County
38063	North Dakota - Nelson County
38065	North Dakota - Oliver County
38067	North Dakota - Pembina County
38069	North Dakota - Pierce County
38071	North Dakota - Ramsey County
38073	North Dakota - Ransom County
38075	North Dakota - Renville County
38077	North Dakota - Richland County
38079	North Dakota - Rolette County
38081	North Dakota - Sargent County
38083	North Dakota - Sheridan County
38085	North Dakota - Sioux County
38087	North Dakota - Slope County
38089	North Dakota - Stark County
38091	North Dakota - Steele County
38093	North Dakota - Stutsman County
38095	North Dakota - Towner County
38097	North Dakota - Traill County
38099	North Dakota - Walsh County
38101	North Dakota - Ward County

38103	North Dakota - Wells County
38105	North Dakota - Williams County
39001	Ohio - Adams County
39003	Ohio - Allen County
39005	Ohio - Ashland County
39007	Ohio - Ashtabula County
39009	Ohio - Athens County
39011	Ohio - Auglaize County
39013	Ohio - Belmont County
39015	Ohio - Brown County
39017	Ohio - Butler County
39019	Ohio - Carroll County
39021	Ohio - Champaign County
39023	Ohio - Clark County
39025	Ohio - Clermont County
39027	Ohio - Clinton County
39029	Ohio - Columbiana County
39031	Ohio - Coshocton County
39033	Ohio - Crawford County
39035	Ohio - Cuyahoga County
39037	Ohio - Darke County
39039	Ohio - Defiance County
39041	Ohio - Delaware County
39043	Ohio - Erie County
39045	Ohio - Fairfield County
39047	Ohio - Fayette County
39049	Ohio - Franklin County
39051	Ohio - Fulton County
39053	Ohio - Gallia County
39055	Ohio - Geauga County
39057	Ohio - Greene County
39059	Ohio - Guernsey County
39061	Ohio - Hamilton County
39063	Ohio - Hancock County
39065	Ohio - Hardin County
39067	Ohio - Harrison County
39069	Ohio - Henry County
39071	Ohio - Highland County
39073	Ohio - Hocking County
39075	Ohio - Holmes County
39077	Ohio - Huron County
39079	Ohio - Jackson County
39081	Ohio - Jefferson County
39083	Ohio - Knox County
39085	Ohio - Lake County
39087	Ohio - Lawrence County
39089	Ohio - Licking County
39091	Ohio - Logan County
39093	Ohio - Lorain County
39095	Ohio - Lucas County
39097	Ohio - Madison County
39099	Ohio - Mahoning County
39101	Ohio - Marion County
39103	Ohio - Medina County

39105	Ohio - Meigs County
39107	Ohio - Mercer County
39109	Ohio - Miami County
39111	Ohio - Monroe County
39113	Ohio - Montgomery County
39115	Ohio - Morgan County
39117	Ohio - Morrow County
39119	Ohio - Muskingum County
39121	Ohio - Noble County
39123	Ohio - Ottawa County
39125	Ohio - Paulding County
39127	Ohio - Perry County
39129	Ohio - Pickaway County
39131	Ohio - Pike County
39133	Ohio - Portage County
39135	Ohio - Preble County
39137	Ohio - Putnam County
39139	Ohio - Richland County
39141	Ohio - Ross County
39143	Ohio - Sandusky County
39145	Ohio - Scioto County
39147	Ohio - Seneca County
39149	Ohio - Shelby County
39151	Ohio - Stark County
39153	Ohio - Summit County
39155	Ohio - Trumbull County
39157	Ohio - Tuscarawas County
39159	Ohio - Union County
39161	Ohio - Van Wert County
39163	Ohio - Vinton County
39165	Ohio - Warren County
39167	Ohio - Washington County
39169	Ohio - Wayne County
39171	Ohio - Williams County
39173	Ohio - Wood County
39175	Ohio - Wyandot County
40001	Oklahoma - Adair County
40003	Oklahoma - Alfalfa County
40005	Oklahoma - Atoka County
40007	Oklahoma - Beaver County
40009	Oklahoma - Beckham County
40011	Oklahoma - Blaine County
40013	Oklahoma - Bryan County
40015	Oklahoma - Caddo County
40017	Oklahoma - Canadian County
40019	Oklahoma - Carter County
40021	Oklahoma - Cherokee County
40023	Oklahoma - Choctaw County
40025	Oklahoma - Cimarron County
40027	Oklahoma - Cleveland County
40029	Oklahoma - Coal County
40031	Oklahoma - Comanche County
40033	Oklahoma - Cotton County
40035	Oklahoma - Craig County

40037	Oklahoma - Creek County
40039	Oklahoma - Custer County
40041	Oklahoma - Delaware County
40043	Oklahoma - Dewey County
40045	Oklahoma - Ellis County
40047	Oklahoma - Garfield County
40049	Oklahoma - Garvin County
40051	Oklahoma - Grady County
40053	Oklahoma - Grant County
40055	Oklahoma - Greer County
40057	Oklahoma - Harmon County
40059	Oklahoma - Harper County
40061	Oklahoma - Haskell County
40063	Oklahoma - Hughes County
40065	Oklahoma - Jackson County
40067	Oklahoma - Jefferson County
40069	Oklahoma - Johnston County
40071	Oklahoma - Kay County
40073	Oklahoma - Kingfisher County
40075	Oklahoma - Kiowa County
40077	Oklahoma - Latimer County
40079	Oklahoma - Le Flore County
40081	Oklahoma - Lincoln County
40083	Oklahoma - Logan County
40085	Oklahoma - Love County
40087	Oklahoma - McClain County
40089	Oklahoma - McCurtain County
40091	Oklahoma - McIntosh County
40093	Oklahoma - Major County
40095	Oklahoma - Marshall County
40097	Oklahoma - Mayes County
40099	Oklahoma - Murray County
40101	Oklahoma - Muskogee County
40103	Oklahoma - Noble County
40105	Oklahoma - Nowata County
40107	Oklahoma - Okfuskee County
40109	Oklahoma - Oklahoma County
40111	Oklahoma - Okmulgee County
40113	Oklahoma - Osage County
40115	Oklahoma - Ottawa County
40117	Oklahoma - Pawnee County
40119	Oklahoma - Payne County
40121	Oklahoma - Pittsburg County
40123	Oklahoma - Pontotoc County
40125	Oklahoma - Pottawatomie County
40127	Oklahoma - Pushmataha County
40129	Oklahoma - Roger Mills County
40131	Oklahoma - Rogers County
40133	Oklahoma - Seminole County
40135	Oklahoma - Sequoyah County
40137	Oklahoma - Stephens County
40139	Oklahoma - Texas County
40141	Oklahoma - Tillman County
40143	Oklahoma - Tulsa County

40145	Oklahoma - Wagoner County
40147	Oklahoma - Washington County
40149	Oklahoma - Washita County
40151	Oklahoma - Woods County
40153	Oklahoma - Woodward County
41001	Oregon - Baker County
41003	Oregon - Benton County
41005	Oregon - Clackamas County
41007	Oregon - Clatsop County
41009	Oregon - Columbia County
41011	Oregon - Coos County
41013	Oregon - Crook County
41015	Oregon - Curry County
41017	Oregon - Deschutes County
41019	Oregon - Douglas County
41021	Oregon - Gilliam County
41023	Oregon - Grant County
41025	Oregon - Harney County
41027	Oregon - Hood River County
41029	Oregon - Jackson County
41031	Oregon - Jefferson County
41033	Oregon - Josephine County
41035	Oregon - Klamath County
41037	Oregon - Lake County
41039	Oregon - Lane County
41041	Oregon - Lincoln County
41043	Oregon - Linn County
41045	Oregon - Malheur County
41047	Oregon - Marion County
41049	Oregon - Morrow County
41051	Oregon - Multnomah County
41053	Oregon - Polk County
41055	Oregon - Sherman County
41057	Oregon - Tillamook County
41059	Oregon - Umatilla County
41061	Oregon - Union County
41063	Oregon - Wallowa County
41065	Oregon - Wasco County
41067	Oregon - Washington County
41069	Oregon - Wheeler County
41071	Oregon - Yamhill County
42001	Pennsylvania - Adams County
42003	Pennsylvania - Allegheny County
42005	Pennsylvania - Armstrong County
42007	Pennsylvania - Beaver County
42009	Pennsylvania - Bedford County
42011	Pennsylvania - Berks County
42013	Pennsylvania - Blair County
42015	Pennsylvania - Bradford County
42017	Pennsylvania - Bucks County
42019	Pennsylvania - Butler County
42021	Pennsylvania - Cambria County
42023	Pennsylvania - Cameron County
42025	Pennsylvania - Carbon County

42027	Pennsylvania - Centre County
42029	Pennsylvania - Chester County
42031	Pennsylvania - Clarion County
42033	Pennsylvania - Clearfield County
42035	Pennsylvania - Clinton County
42037	Pennsylvania - Columbia County
42039	Pennsylvania - Crawford County
42041	Pennsylvania - Cumberland County
42043	Pennsylvania - Dauphin County
42045	Pennsylvania - Delaware County
42047	Pennsylvania - Elk County
42049	Pennsylvania - Erie County
42051	Pennsylvania - Fayette County
42053	Pennsylvania - Forest County
42055	Pennsylvania - Franklin County
42057	Pennsylvania - Fulton County
42059	Pennsylvania - Greene County
42061	Pennsylvania - Huntingdon County
42063	Pennsylvania - Indiana County
42065	Pennsylvania - Jefferson County
42067	Pennsylvania - Juniata County
42069	Pennsylvania - Lackawanna County
42071	Pennsylvania - Lancaster County
42073	Pennsylvania - Lawrence County
42075	Pennsylvania - Lebanon County
42077	Pennsylvania - Lehigh County
42079	Pennsylvania - Luzerne County
42081	Pennsylvania - Lycoming County
42083	Pennsylvania - McKean County
42085	Pennsylvania - Mercer County
42087	Pennsylvania - Mifflin County
42089	Pennsylvania - Monroe County
42091	Pennsylvania - Montgomery County
42093	Pennsylvania - Montour County
42095	Pennsylvania - Northampton County
42097	Pennsylvania - Northumberland County
42099	Pennsylvania - Perry County
42101	Pennsylvania - Philadelphia County
42103	Pennsylvania - Pike County
42105	Pennsylvania - Potter County
42107	Pennsylvania - Schuylkill County
42109	Pennsylvania - Snyder County
42111	Pennsylvania - Somerset County
42113	Pennsylvania - Sullivan County
42115	Pennsylvania - Susquehanna County
42117	Pennsylvania - Tioga County
42119	Pennsylvania - Union County
42121	Pennsylvania - Venango County
42123	Pennsylvania - Warren County
42125	Pennsylvania - Washington County
42127	Pennsylvania - Wayne County
42129	Pennsylvania - Westmoreland County
42131	Pennsylvania - Wyoming County
42133	Pennsylvania - York County

44001	Rhode Island - Bristol County
44003	Rhode Island - Kent County
44005	Rhode Island - Newport County
44007	Rhode Island - Providence County
44009	Rhode Island - Washington County
45001	South Carolina - Abbeville County
45003	South Carolina - Aiken County
45005	South Carolina - Allendale County
45007	South Carolina - Anderson County
45009	South Carolina - Bamberg County
45011	South Carolina - Barnwell County
45013	South Carolina - Beaufort County
45015	South Carolina - Berkeley County
45017	South Carolina - Calhoun County
45019	South Carolina - Charleston County
45021	South Carolina - Cherokee County
45023	South Carolina - Chester County
45025	South Carolina - Chesterfield County
45027	South Carolina - Clarendon County
45029	South Carolina - Colleton County
45031	South Carolina - Darlington County
45033	South Carolina - Dillon County
45035	South Carolina - Dorchester County
45037	South Carolina - Edgefield County
45039	South Carolina - Fairfield County
45041	South Carolina - Florence County
45043	South Carolina - Georgetown County
45045	South Carolina - Greenville County
45047	South Carolina - Greenwood County
45049	South Carolina - Hampton County
45051	South Carolina - Horry County
45053	South Carolina - Jasper County
45055	South Carolina - Kershaw County
45057	South Carolina - Lancaster County
45059	South Carolina - Laurens County
45061	South Carolina - Lee County
45063	South Carolina - Lexington County
45065	South Carolina - McCormick County
45067	South Carolina - Marion County
45069	South Carolina - Marlboro County
45071	South Carolina - Newberry County
45073	South Carolina - Oconee County
45075	South Carolina - Orangeburg County
45077	South Carolina - Pickens County
45079	South Carolina - Richland County
45081	South Carolina - Saluda County
45083	South Carolina - Spartanburg County
45085	South Carolina - Sumter County
45087	South Carolina - Union County
45089	South Carolina - Williamsburg County
45091	South Carolina - York County
46003	South Dakota - Aurora County
46005	South Dakota - Beadle County
46007	South Dakota - Bennett County

46009	South Dakota - Bon Homme County
46011	South Dakota - Brookings County
46013	South Dakota - Brown County
46015	South Dakota - Brule County
46017	South Dakota - Buffalo County
46019	South Dakota - Butte County
46021	South Dakota - Campbell County
46023	South Dakota - Charles Mix County
46025	South Dakota - Clark County
46027	South Dakota - Clay County
46029	South Dakota - Codington County
46031	South Dakota - Corson County
46033	South Dakota - Custer County
46035	South Dakota - Davison County
46037	South Dakota - Day County
46039	South Dakota - Deuel County
46041	South Dakota - Dewey County
46043	South Dakota - Douglas County
46045	South Dakota - Edmunds County
46047	South Dakota - Fall River County
46049	South Dakota - Faulk County
46051	South Dakota - Grant County
46053	South Dakota - Gregory County
46055	South Dakota - Haakon County
46057	South Dakota - Hamlin County
46059	South Dakota - Hand County
46061	South Dakota - Hanson County
46063	South Dakota - Harding County
46065	South Dakota - Hughes County
46067	South Dakota - Hutchinson County
46069	South Dakota - Hyde County
46071	South Dakota - Jackson County
46073	South Dakota - Jerauld County
46075	South Dakota - Jones County
46077	South Dakota - Kingsbury County
46079	South Dakota - Lake County
46081	South Dakota - Lawrence County
46083	South Dakota - Lincoln County
46085	South Dakota - Lyman County
46087	South Dakota - McCook County
46089	South Dakota - McPherson County
46091	South Dakota - Marshall County
46093	South Dakota - Meade County
46095	South Dakota - Mellette County
46097	South Dakota - Miner County
46099	South Dakota - Minnehaha County
46101	South Dakota - Moody County
46102	South Dakota - Oglala Lakota County
46103	South Dakota - Pennington County
46105	South Dakota - Perkins County
46107	South Dakota - Potter County
46109	South Dakota - Roberts County
46111	South Dakota - Sanborn County
46115	South Dakota - Spink County

46117	South Dakota - Stanley County
46119	South Dakota - Sully County
46121	South Dakota - Todd County
46123	South Dakota - Tripp County
46125	South Dakota - Turner County
46127	South Dakota - Union County
46129	South Dakota - Walworth County
46135	South Dakota - Yankton County
46137	South Dakota - Ziebach County
47001	Tennessee - Anderson County
47003	Tennessee - Bedford County
47005	Tennessee - Benton County
47007	Tennessee - Bledsoe County
47009	Tennessee - Blount County
47011	Tennessee - Bradley County
47013	Tennessee - Campbell County
47015	Tennessee - Cannon County
47017	Tennessee - Carroll County
47019	Tennessee - Carter County
47021	Tennessee - Cheatham County
47023	Tennessee - Chester County
47025	Tennessee - Claiborne County
47027	Tennessee - Clay County
47029	Tennessee - Cocke County
47031	Tennessee - Coffee County
47033	Tennessee - Crockett County
47035	Tennessee - Cumberland County
47037	Tennessee - Davidson County
47039	Tennessee - Decatur County
47041	Tennessee - DeKalb County
47043	Tennessee - Dickson County
47045	Tennessee - Dyer County
47047	Tennessee - Fayette County
47049	Tennessee - Fentress County
47051	Tennessee - Franklin County
47053	Tennessee - Gibson County
47055	Tennessee - Giles County
47057	Tennessee - Grainger County
47059	Tennessee - Greene County
47061	Tennessee - Grundy County
47063	Tennessee - Hamblen County
47065	Tennessee - Hamilton County
47067	Tennessee - Hancock County
47069	Tennessee - Hardeman County
47071	Tennessee - Hardin County
47073	Tennessee - Hawkins County
47075	Tennessee - Haywood County
47077	Tennessee - Henderson County
47079	Tennessee - Henry County
47081	Tennessee - Hickman County
47083	Tennessee - Houston County
47085	Tennessee - Humphreys County
47087	Tennessee - Jackson County
47089	Tennessee - Jefferson County

47091	Tennessee - Johnson County
47093	Tennessee - Knox County
47095	Tennessee - Lake County
47097	Tennessee - Lauderdale County
47099	Tennessee - Lawrence County
47101	Tennessee - Lewis County
47103	Tennessee - Lincoln County
47105	Tennessee - Loudon County
47107	Tennessee - McMinn County
47109	Tennessee - McNairy County
47111	Tennessee - Macon County
47113	Tennessee - Madison County
47115	Tennessee - Marion County
47117	Tennessee - Marshall County
47119	Tennessee - Maury County
47121	Tennessee - Meigs County
47123	Tennessee - Monroe County
47125	Tennessee - Montgomery County
47127	Tennessee - Moore County
47129	Tennessee - Morgan County
47131	Tennessee - Obion County
47133	Tennessee - Overton County
47135	Tennessee - Perry County
47137	Tennessee - Pickett County
47139	Tennessee - Polk County
47141	Tennessee - Putnam County
47143	Tennessee - Rhea County
47145	Tennessee - Roane County
47147	Tennessee - Robertson County
47149	Tennessee - Rutherford County
47151	Tennessee - Scott County
47153	Tennessee - Sequatchie County
47155	Tennessee - Sevier County
47157	Tennessee - Shelby County
47159	Tennessee - Smith County
47161	Tennessee - Stewart County
47163	Tennessee - Sullivan County
47165	Tennessee - Sumner County
47167	Tennessee - Tipton County
47169	Tennessee - Trousdale County
47171	Tennessee - Unicoi County
47173	Tennessee - Union County
47175	Tennessee - Van Buren County
47177	Tennessee - Warren County
47179	Tennessee - Washington County
47181	Tennessee - Wayne County
47183	Tennessee - Weakley County
47185	Tennessee - White County
47187	Tennessee - Williamson County
47189	Tennessee - Wilson County
48001	Texas - Anderson County
48003	Texas - Andrews County
48005	Texas - Angelina County
48007	Texas - Aransas County

48009	Texas - Archer County
48011	Texas - Armstrong County
48013	Texas - Atascosa County
48015	Texas - Austin County
48017	Texas - Bailey County
48019	Texas - Bandera County
48021	Texas - Bastrop County
48023	Texas - Baylor County
48025	Texas - Bee County
48027	Texas - Bell County
48029	Texas - Bexar County
48031	Texas - Blanco County
48033	Texas - Borden County
48035	Texas - Bosque County
48037	Texas - Bowie County
48039	Texas - Brazoria County
48041	Texas - Brazos County
48043	Texas - Brewster County
48045	Texas - Briscoe County
48047	Texas - Brooks County
48049	Texas - Brown County
48051	Texas - Burleson County
48053	Texas - Burnet County
48055	Texas - Caldwell County
48057	Texas - Calhoun County
48059	Texas - Callahan County
48061	Texas - Cameron County
48063	Texas - Camp County
48065	Texas - Carson County
48067	Texas - Cass County
48069	Texas - Castro County
48071	Texas - Chambers County
48073	Texas - Cherokee County
48075	Texas - Childress County
48077	Texas - Clay County
48079	Texas - Cochran County
48081	Texas - Coke County
48083	Texas - Coleman County
48085	Texas - Collin County
48087	Texas - Collingsworth County
48089	Texas - Colorado County
48091	Texas - Comal County
48093	Texas - Comanche County
48095	Texas - Concho County
48097	Texas - Cooke County
48099	Texas - Coryell County
48101	Texas - Cottle County
48103	Texas - Crane County
48105	Texas - Crockett County
48107	Texas - Crosby County
48109	Texas - Culberson County
48111	Texas - Dallam County
48113	Texas - Dallas County
48115	Texas - Dawson County

48117	Texas - Deaf Smith County
48119	Texas - Delta County
48121	Texas - Denton County
48123	Texas - DeWitt County
48125	Texas - Dickens County
48127	Texas - Dimmit County
48129	Texas - Donley County
48131	Texas - Duval County
48133	Texas - Eastland County
48135	Texas - Ector County
48137	Texas - Edwards County
48139	Texas - Ellis County
48141	Texas - El Paso County
48143	Texas - Erath County
48145	Texas - Falls County
48147	Texas - Fannin County
48149	Texas - Fayette County
48151	Texas - Fisher County
48153	Texas - Floyd County
48155	Texas - Foard County
48157	Texas - Fort Bend County
48159	Texas - Franklin County
48161	Texas - Freestone County
48163	Texas - Frio County
48165	Texas - Gaines County
48167	Texas - Galveston County
48169	Texas - Garza County
48171	Texas - Gillespie County
48173	Texas - Glasscock County
48175	Texas - Goliad County
48177	Texas - Gonzales County
48179	Texas - Gray County
48181	Texas - Grayson County
48183	Texas - Gregg County
48185	Texas - Grimes County
48187	Texas - Guadalupe County
48189	Texas - Hale County
48191	Texas - Hall County
48193	Texas - Hamilton County
48195	Texas - Hansford County
48197	Texas - Hardeman County
48199	Texas - Hardin County
48201	Texas - Harris County
48203	Texas - Harrison County
48205	Texas - Hartley County
48207	Texas - Haskell County
48209	Texas - Hays County
48211	Texas - Hemphill County
48213	Texas - Henderson County
48215	Texas - Hidalgo County
48217	Texas - Hill County
48219	Texas - Hockley County
48221	Texas - Hood County
48223	Texas - Hopkins County

48225	Texas - Houston County
48227	Texas - Howard County
48229	Texas - Hudspeth County
48231	Texas - Hunt County
48233	Texas - Hutchinson County
48235	Texas - Irion County
48237	Texas - Jack County
48239	Texas - Jackson County
48241	Texas - Jasper County
48243	Texas - Jeff Davis County
48245	Texas - Jefferson County
48247	Texas - Jim Hogg County
48249	Texas - Jim Wells County
48251	Texas - Johnson County
48253	Texas - Jones County
48255	Texas - Karnes County
48257	Texas - Kaufman County
48259	Texas - Kendall County
48261	Texas - Kenedy County
48263	Texas - Kent County
48265	Texas - Kerr County
48267	Texas - Kimble County
48269	Texas - King County
48271	Texas - Kinney County
48273	Texas - Kleberg County
48275	Texas - Knox County
48277	Texas - Lamar County
48279	Texas - Lamb County
48281	Texas - Lampasas County
48283	Texas - La Salle County
48285	Texas - Lavaca County
48287	Texas - Lee County
48289	Texas - Leon County
48291	Texas - Liberty County
48293	Texas - Limestone County
48295	Texas - Lipscomb County
48297	Texas - Live Oak County
48299	Texas - Llano County
48301	Texas - Loving County
48303	Texas - Lubbock County
48305	Texas - Lynn County
48307	Texas - McCulloch County
48309	Texas - McLennan County
48311	Texas - McMullen County
48313	Texas - Madison County
48315	Texas - Marion County
48317	Texas - Martin County
48319	Texas - Mason County
48321	Texas - Matagorda County
48323	Texas - Maverick County
48325	Texas - Medina County
48327	Texas - Menard County
48329	Texas - Midland County
48331	Texas - Milam County

48333	Texas - Mills County
48335	Texas - Mitchell County
48337	Texas - Montague County
48339	Texas - Montgomery County
48341	Texas - Moore County
48343	Texas - Morris County
48345	Texas - Motley County
48347	Texas - Nacogdoches County
48349	Texas - Navarro County
48351	Texas - Newton County
48353	Texas - Nolan County
48355	Texas - Nueces County
48357	Texas - Ochiltree County
48359	Texas - Oldham County
48361	Texas - Orange County
48363	Texas - Palo Pinto County
48365	Texas - Panola County
48367	Texas - Parker County
48369	Texas - Parmer County
48371	Texas - Pecos County
48373	Texas - Polk County
48375	Texas - Potter County
48377	Texas - Presidio County
48379	Texas - Rains County
48381	Texas - Randall County
48383	Texas - Reagan County
48385	Texas - Real County
48387	Texas - Red River County
48389	Texas - Reeves County
48391	Texas - Refugio County
48393	Texas - Roberts County
48395	Texas - Robertson County
48397	Texas - Rockwall County
48399	Texas - Runnels County
48401	Texas - Rusk County
48403	Texas - Sabine County
48405	Texas - San Augustine County
48407	Texas - San Jacinto County
48409	Texas - San Patricio County
48411	Texas - San Saba County
48413	Texas - Schleicher County
48415	Texas - Scurry County
48417	Texas - Shackelford County
48419	Texas - Shelby County
48421	Texas - Sherman County
48423	Texas - Smith County
48425	Texas - Somervell County
48427	Texas - Starr County
48429	Texas - Stephens County
48431	Texas - Sterling County
48433	Texas - Stonewall County
48435	Texas - Sutton County
48437	Texas - Swisher County
48439	Texas - Tarrant County

48441	Texas - Taylor County
48443	Texas - Terrell County
48445	Texas - Terry County
48447	Texas - Throckmorton County
48449	Texas - Titus County
48451	Texas - Tom Green County
48453	Texas - Travis County
48455	Texas - Trinity County
48457	Texas - Tyler County
48459	Texas - Upshur County
48461	Texas - Upton County
48463	Texas - Uvalde County
48465	Texas - Val Verde County
48467	Texas - Van Zandt County
48469	Texas - Victoria County
48471	Texas - Walker County
48473	Texas - Waller County
48475	Texas - Ward County
48477	Texas - Washington County
48479	Texas - Webb County
48481	Texas - Wharton County
48483	Texas - Wheeler County
48485	Texas - Wichita County
48487	Texas - Wilbarger County
48489	Texas - Willacy County
48491	Texas - Williamson County
48493	Texas - Wilson County
48495	Texas - Winkler County
48497	Texas - Wise County
48499	Texas - Wood County
48501	Texas - Yoakum County
48503	Texas - Young County
48505	Texas - Zapata County
48507	Texas - Zavala County
49001	Utah - Beaver County
49003	Utah - Box Elder County
49005	Utah - Cache County
49007	Utah - Carbon County
49009	Utah - Daggett County
49011	Utah - Davis County
49013	Utah - Duchesne County
49015	Utah - Emery County
49017	Utah - Garfield County
49019	Utah - Grand County
49021	Utah - Iron County
49023	Utah - Juab County
49025	Utah - Kane County
49027	Utah - Millard County
49029	Utah - Morgan County
49031	Utah - Piute County
49033	Utah - Rich County
49035	Utah - Salt Lake County
49037	Utah - San Juan County
49039	Utah - Sanpete County

49041	Utah - Sevier County
49043	Utah - Summit County
49045	Utah - Tooele County
49047	Utah - Uintah County
49049	Utah - Utah County
49051	Utah - Wasatch County
49053	Utah - Washington County
49055	Utah - Wayne County
49057	Utah - Weber County
50001	Vermont - Addison County
50003	Vermont - Bennington County
50005	Vermont - Caledonia County
50007	Vermont - Chittenden County
50009	Vermont - Essex County
50011	Vermont - Franklin County
50013	Vermont - Grand Isle County
50015	Vermont - Lamoille County
50017	Vermont - Orange County
50019	Vermont - Orleans County
50021	Vermont - Rutland County
50023	Vermont - Washington County
50025	Vermont - Windham County
50027	Vermont - Windsor County
51001	Virginia - Accomack County
51003	Virginia - Albemarle County
51005	Virginia - Alleghany County
51007	Virginia - Amelia County
51009	Virginia - Amherst County
51011	Virginia - Appomattox County
51013	Virginia - Arlington County
51015	Virginia - Augusta County
51017	Virginia - Bath County
51019	Virginia - Bedford County
51021	Virginia - Bland County
51023	Virginia - Botetourt County
51025	Virginia - Brunswick County
51027	Virginia - Buchanan County
51029	Virginia - Buckingham County
51031	Virginia - Campbell County
51033	Virginia - Caroline County
51035	Virginia - Carroll County
51036	Virginia - Charles City County
51037	Virginia - Charlotte County
51041	Virginia - Chesterfield County
51043	Virginia - Clarke County
51045	Virginia - Craig County
51047	Virginia - Culpeper County
51049	Virginia - Cumberland County
51051	Virginia - Dickenson County
51053	Virginia - Dinwiddie County
51057	Virginia - Essex County
51059	Virginia - Fairfax County
51061	Virginia - Fauquier County
51063	Virginia - Floyd County

51065	Virginia - Fluvanna County
51067	Virginia - Franklin County
51069	Virginia - Frederick County
51071	Virginia - Giles County
51073	Virginia - Gloucester County
51075	Virginia - Goochland County
51077	Virginia - Grayson County
51079	Virginia - Greene County
51081	Virginia - Greensville County
51083	Virginia - Halifax County
51085	Virginia - Hanover County
51087	Virginia - Henrico County
51089	Virginia - Henry County
51091	Virginia - Highland County
51093	Virginia - Isle of Wight County
51095	Virginia - James City County
51097	Virginia - King and Queen County
51099	Virginia - King George County
51101	Virginia - King William County
51103	Virginia - Lancaster County
51105	Virginia - Lee County
51107	Virginia - Loudoun County
51109	Virginia - Louisa County
51111	Virginia - Lunenburg County
51113	Virginia - Madison County
51115	Virginia - Mathews County
51117	Virginia - Mecklenburg County
51119	Virginia - Middlesex County
51121	Virginia - Montgomery County
51125	Virginia - Nelson County
51127	Virginia - New Kent County
51131	Virginia - Northampton County
51133	Virginia - Northumberland County
51135	Virginia - Nottoway County
51137	Virginia - Orange County
51139	Virginia - Page County
51141	Virginia - Patrick County
51143	Virginia - Pittsylvania County
51145	Virginia - Powhatan County
51147	Virginia - Prince Edward County
51149	Virginia - Prince George County
51153	Virginia - Prince William County
51155	Virginia - Pulaski County
51157	Virginia - Rappahannock County
51159	Virginia - Richmond County
51161	Virginia - Roanoke County
51163	Virginia - Rockbridge County
51165	Virginia - Rockingham County
51167	Virginia - Russell County
51169	Virginia - Scott County
51171	Virginia - Shenandoah County
51173	Virginia - Smyth County
51175	Virginia - Southampton County
51177	Virginia - Spotsylvania County


51179	Virginia - Stafford County
51181	Virginia - Surry County
51183	Virginia - Sussex County
51185	Virginia - Tazewell County
51187	Virginia - Warren County
51191	Virginia - Washington County
51193	Virginia - Westmoreland County
51195	Virginia - Wise County
51197	Virginia - Wythe County
51199	Virginia - York County
51510	Virginia - Alexandria city
51520	Virginia - Bristol city
51530	Virginia - Buena Vista city
51540	Virginia - Charlottesville city
51550	Virginia - Chesapeake city
51570	Virginia - Colonial Heights city
51580	Virginia - Covington city
51590	Virginia - Danville city
51595	Virginia - Emporia city
51600	Virginia - Fairfax city
51610	Virginia - Falls Church city
51620	Virginia - Franklin city
51630	Virginia - Fredericksburg city
51640	Virginia - Galax city
51650	Virginia - Hampton city
51660	Virginia - Harrisonburg city
51670	Virginia - Hopewell city
51678	Virginia - Lexington city
51680	Virginia - Lynchburg city
51683	Virginia - Manassas city
51685	Virginia - Manassas Park city
51690	Virginia - Martinsville city
51700	Virginia - Newport News city
51710	Virginia - Norfolk city
51720	Virginia - Norton city
51730	Virginia - Petersburg city
51735	Virginia - Poquoson city
51740	Virginia - Portsmouth city
51750	Virginia - Radford city
51760	Virginia - Richmond city
51770	Virginia - Roanoke city
51775	Virginia - Salem city
51790	Virginia - Staunton city
51800	Virginia - Suffolk city
51810	Virginia - Virginia Beach city
51820	Virginia - Waynesboro city
51830	Virginia - Williamsburg city
51840	Virginia - Winchester city
53001	Washington - Adams County
53003	Washington - Asotin County
53005	Washington - Benton County
53007	Washington - Chelan County
53009	Washington - Clallam County
53011	Washington - Clark County

53013	Washington - Columbia County
53015	Washington - Cowlitz County
53017	Washington - Douglas County
53019	Washington - Ferry County
53021	Washington - Franklin County
53023	Washington - Garfield County
53025	Washington - Grant County
53027	Washington - Grays Harbor County
53029	Washington - Island County
53031	Washington - Jefferson County
53033	Washington - King County
53035	Washington - Kitsap County
53037	Washington - Kittitas County
53039	Washington - Klickitat County
53041	Washington - Lewis County
53043	Washington - Lincoln County
53045	Washington - Mason County
53047	Washington - Okanogan County
53049	Washington - Pacific County
53051	Washington - Pend Oreille County
53053	Washington - Pierce County
53055	Washington - San Juan County
53057	Washington - Skagit County
53059	Washington - Skamania County
53061	Washington - Snohomish County
53063	Washington - Spokane County
53065	Washington - Stevens County
53067	Washington - Thurston County
53069	Washington - Wahkiakum County
53071	Washington - Walla Walla County
53073	Washington - Whatcom County
53075	Washington - Whitman County
53077	Washington - Yakima County
54001	West Virginia - Barbour County
54003	West Virginia - Berkeley County
54005	West Virginia - Boone County
54007	West Virginia - Braxton County
54009	West Virginia - Brooke County
54011	West Virginia - Cabell County
54013	West Virginia - Calhoun County
54015	West Virginia - Clay County
54017	West Virginia - Doddridge County
54019	West Virginia - Fayette County
54021	West Virginia - Gilmer County
54023	West Virginia - Grant County
54025	West Virginia - Greenbrier County
54027	West Virginia - Hampshire County
54029	West Virginia - Hancock County
54031	West Virginia - Hardy County
54033	West Virginia - Harrison County
54035	West Virginia - Jackson County
54037	West Virginia - Jefferson County
54039	West Virginia - Kanawha County
54041	West Virginia - Lewis County

54043	West Virginia - Lincoln County
54045	West Virginia - Logan County
54047	West Virginia - McDowell County
54049	West Virginia - Marion County
54051	West Virginia - Marshall County
54053	West Virginia - Mason County
54055	West Virginia - Mercer County
54057	West Virginia - Mineral County
54059	West Virginia - Mingo County
54061	West Virginia - Monongalia County
54063	West Virginia - Monroe County
54065	West Virginia - Morgan County
54067	West Virginia - Nicholas County
54069	West Virginia - Ohio County
54071	West Virginia - Pendleton County
54073	West Virginia - Pleasants County
54075	West Virginia - Pocahontas County
54077	West Virginia - Preston County
54079	West Virginia - Putnam County
54081	West Virginia - Raleigh County
54083	West Virginia - Randolph County
54085	West Virginia - Ritchie County
54087	West Virginia - Roane County
54089	West Virginia - Summers County
54091	West Virginia - Taylor County
54093	West Virginia - Tucker County
54095	West Virginia - Tyler County
54097	West Virginia - Upshur County
54099	West Virginia - Wayne County
54101	West Virginia - Webster County
54103	West Virginia - Wetzel County
54105	West Virginia - Wirt County
54107	West Virginia - Wood County
54109	West Virginia - Wyoming County
55001	Wisconsin - Adams County
55003	Wisconsin - Ashland County
55005	Wisconsin - Barron County
55007	Wisconsin - Bayfield County
55009	Wisconsin - Brown County
55011	Wisconsin - Buffalo County
55013	Wisconsin - Burnett County
55015	Wisconsin - Calumet County
55017	Wisconsin - Chippewa County
55019	Wisconsin - Clark County
55021	Wisconsin - Columbia County
55023	Wisconsin - Crawford County
55025	Wisconsin - Dane County
55027	Wisconsin - Dodge County
55029	Wisconsin - Door County
55031	Wisconsin - Douglas County
55033	Wisconsin - Dunn County
55035	Wisconsin - Eau Claire County
55037	Wisconsin - Florence County
55039	Wisconsin - Fond du Lac County

55041	Wisconsin - Forest County
55043	Wisconsin - Grant County
55045	Wisconsin - Green County
55047	Wisconsin - Green Lake County
55049	Wisconsin - Iowa County
55051	Wisconsin - Iron County
55053	Wisconsin - Jackson County
55055	Wisconsin - Jefferson County
55057	Wisconsin - Juneau County
55059	Wisconsin - Kenosha County
55061	Wisconsin - Kewaunee County
55063	Wisconsin - La Crosse County
55065	Wisconsin - Lafayette County
55067	Wisconsin - Langlade County
55069	Wisconsin - Lincoln County
55071	Wisconsin - Manitowoc County
55073	Wisconsin - Marathon County
55075	Wisconsin - Marinette County
55077	Wisconsin - Marquette County
55078	Wisconsin - Menominee County
55079	Wisconsin - Milwaukee County
55081	Wisconsin - Monroe County
55083	Wisconsin - Oconto County
55085	Wisconsin - Oneida County
55087	Wisconsin - Outagamie County
55089	Wisconsin - Ozaukee County
55091	Wisconsin - Pepin County
55093	Wisconsin - Pierce County
55095	Wisconsin - Polk County
55097	Wisconsin - Portage County
55099	Wisconsin - Price County
55101	Wisconsin - Racine County
55103	Wisconsin - Richland County
55105	Wisconsin - Rock County
55107	Wisconsin - Rusk County
55109	Wisconsin - St. Croix County
55111	Wisconsin - Sauk County
55113	Wisconsin - Sawyer County
55115	Wisconsin - Shawano County
55117	Wisconsin - Sheboygan County
55119	Wisconsin - Taylor County
55121	Wisconsin - Trempealeau County
55123	Wisconsin - Vernon County
55125	Wisconsin - Vilas County
55127	Wisconsin - Walworth County
55129	Wisconsin - Washburn County
55131	Wisconsin - Washington County
55133	Wisconsin - Waukesha County
55135	Wisconsin - Waupaca County
55137	Wisconsin - Waushara County
55139	Wisconsin - Winnebago County
55141	Wisconsin - Wood County
56001	Wyoming - Albany County
56003	Wyoming - Big Horn County

				<table border="1"> <tr><td>56005</td><td>Wyoming - Campbell County</td></tr> <tr><td>56007</td><td>Wyoming - Carbon County</td></tr> <tr><td>56009</td><td>Wyoming - Converse County</td></tr> <tr><td>56011</td><td>Wyoming - Crook County</td></tr> <tr><td>56013</td><td>Wyoming - Fremont County</td></tr> <tr><td>56015</td><td>Wyoming - Goshen County</td></tr> <tr><td>56017</td><td>Wyoming - Hot Springs County</td></tr> <tr><td>56019</td><td>Wyoming - Johnson County</td></tr> <tr><td>56021</td><td>Wyoming - Laramie County</td></tr> <tr><td>56023</td><td>Wyoming - Lincoln County</td></tr> <tr><td>56025</td><td>Wyoming - Natrona County</td></tr> <tr><td>56027</td><td>Wyoming - Niobrara County</td></tr> <tr><td>56029</td><td>Wyoming - Park County</td></tr> <tr><td>56031</td><td>Wyoming - Platte County</td></tr> <tr><td>56033</td><td>Wyoming - Sheridan County</td></tr> <tr><td>56035</td><td>Wyoming - Sublette County</td></tr> <tr><td>56037</td><td>Wyoming - Sweetwater County</td></tr> <tr><td>56039</td><td>Wyoming - Teton County</td></tr> <tr><td>56041</td><td>Wyoming - Uinta County</td></tr> <tr><td>56043</td><td>Wyoming - Washakie County</td></tr> <tr><td>56045</td><td>Wyoming - Weston County</td></tr> </table>	56005	Wyoming - Campbell County	56007	Wyoming - Carbon County	56009	Wyoming - Converse County	56011	Wyoming - Crook County	56013	Wyoming - Fremont County	56015	Wyoming - Goshen County	56017	Wyoming - Hot Springs County	56019	Wyoming - Johnson County	56021	Wyoming - Laramie County	56023	Wyoming - Lincoln County	56025	Wyoming - Natrona County	56027	Wyoming - Niobrara County	56029	Wyoming - Park County	56031	Wyoming - Platte County	56033	Wyoming - Sheridan County	56035	Wyoming - Sublette County	56037	Wyoming - Sweetwater County	56039	Wyoming - Teton County	56041	Wyoming - Uinta County	56043	Wyoming - Washakie County	56045	Wyoming - Weston County
56005	Wyoming - Campbell County																																													
56007	Wyoming - Carbon County																																													
56009	Wyoming - Converse County																																													
56011	Wyoming - Crook County																																													
56013	Wyoming - Fremont County																																													
56015	Wyoming - Goshen County																																													
56017	Wyoming - Hot Springs County																																													
56019	Wyoming - Johnson County																																													
56021	Wyoming - Laramie County																																													
56023	Wyoming - Lincoln County																																													
56025	Wyoming - Natrona County																																													
56027	Wyoming - Niobrara County																																													
56029	Wyoming - Park County																																													
56031	Wyoming - Platte County																																													
56033	Wyoming - Sheridan County																																													
56035	Wyoming - Sublette County																																													
56037	Wyoming - Sweetwater County																																													
56039	Wyoming - Teton County																																													
56041	Wyoming - Uinta County																																													
56043	Wyoming - Washakie County																																													
56045	Wyoming - Weston County																																													
10	national_entry Show the field ONLY if: ([adm1]="") AND ([us_only_adminlevel]="") OR [us_only_adminlevel]="1") OR [us_only_adminlevel]="0"	You have not indicated an first level administrative unit. Are you entering data for national-level policy?	yesno, Required <table border="1"> <tr><td>1</td><td>Yes</td></tr> <tr><td>0</td><td>No</td></tr> </table>	1	Yes	0	No																																							
1	Yes																																													
0	No																																													
11	adm_lowest Show the field ONLY if: [country]!="USA" OR ([country]="USA" AND [us_only_adminlevel]=3)	Name of the lowest-level administrative division (e.g., name of the city or county, when applicable) Leave blank if entering data for country or admin 1 (state/province) unit.	text																																											
12	updated_domains	Please indicate whether there have been any updates in each of the following policy areas for the geographic area selected. If there are no updates that have been made since the previous update, mark 'no updates.'	checkbox, Required <table border="1"> <tr><td>closed_border_up</td><td>updated_domains__closed_bord</td></tr> <tr><td>symp_screening_up</td><td>updated_domains__symp_screer</td></tr> <tr><td>quar_iso_up</td><td>updated_domains__quar_iso_up</td></tr> <tr><td>household_confined_up</td><td>updated_domains__household_c</td></tr> <tr><td>limited_mvt_up</td><td>updated_domains__limited_mvt_</td></tr> <tr><td>school_closed_up</td><td>updated_domains__school_close</td></tr> <tr><td>nursing_home_closed_up</td><td>updated_domains__nursing_hon</td></tr> <tr><td>office_closed_up</td><td>updated_domains__office_closec</td></tr> <tr><td>religious_closed_up</td><td>updated_domains__religious_do</td></tr> <tr><td>entertainment_closed_up</td><td>updated_domains__entertainme</td></tr> </table>	closed_border_up	updated_domains__closed_bord	symp_screening_up	updated_domains__symp_screer	quar_iso_up	updated_domains__quar_iso_up	household_confined_up	updated_domains__household_c	limited_mvt_up	updated_domains__limited_mvt_	school_closed_up	updated_domains__school_close	nursing_home_closed_up	updated_domains__nursing_hon	office_closed_up	updated_domains__office_closec	religious_closed_up	updated_domains__religious_do	entertainment_closed_up	updated_domains__entertainme																							
closed_border_up	updated_domains__closed_bord																																													
symp_screening_up	updated_domains__symp_screer																																													
quar_iso_up	updated_domains__quar_iso_up																																													
household_confined_up	updated_domains__household_c																																													
limited_mvt_up	updated_domains__limited_mvt_																																													
school_closed_up	updated_domains__school_close																																													
nursing_home_closed_up	updated_domains__nursing_hon																																													
office_closed_up	updated_domains__office_closec																																													
religious_closed_up	updated_domains__religious_do																																													
entertainment_closed_up	updated_domains__entertainme																																													

				<table border="1"> <tr> <td>restaurant_closed_up</td> <td>updated_domains__restaurant_c</td> </tr> <tr> <td>store_closed_up</td> <td>updated_domains__store_closed</td> </tr> <tr> <td>public_transport_closed_up</td> <td>updated_domains__public_trans</td> </tr> <tr> <td>public_space_closed_up</td> <td>updated_domains__public_space</td> </tr> <tr> <td>social_group_limits_up</td> <td>updated_domains__social_group</td> </tr> <tr> <td>contact_tracing_up</td> <td>updated_domains__contact_trac</td> </tr> <tr> <td>testing_symp_up</td> <td>updated_domains__testing_symp</td> </tr> <tr> <td>testing_asymp_up</td> <td>updated_domains__testing_asymp</td> </tr> <tr> <td>enforcement_deployed_up</td> <td>updated_domains__enforcemen</td> </tr> <tr> <td>state_of_emergency_up</td> <td>updated_domains__state_of_em</td> </tr> <tr> <td>mask_up</td> <td>updated_domains__mask_up</td> </tr> <tr> <td>others_up</td> <td>updated_domains__others_up</td> </tr> <tr> <td>mobile_up</td> <td>updated_domains__mobile_up</td> </tr> <tr> <td>behavior_up</td> <td>updated_domains__behavior_up</td> </tr> <tr> <td>public_funding_up</td> <td>updated_domains__public_fundi</td> </tr> <tr> <td>econ_up</td> <td>updated_domains__econ_up</td> </tr> <tr> <td>no_updates</td> <td>updated_domains__no_updates</td> </tr> </table>	restaurant_closed_up	updated_domains__restaurant_c	store_closed_up	updated_domains__store_closed	public_transport_closed_up	updated_domains__public_trans	public_space_closed_up	updated_domains__public_space	social_group_limits_up	updated_domains__social_group	contact_tracing_up	updated_domains__contact_trac	testing_symp_up	updated_domains__testing_symp	testing_asymp_up	updated_domains__testing_asymp	enforcement_deployed_up	updated_domains__enforcemen	state_of_emergency_up	updated_domains__state_of_em	mask_up	updated_domains__mask_up	others_up	updated_domains__others_up	mobile_up	updated_domains__mobile_up	behavior_up	updated_domains__behavior_up	public_funding_up	updated_domains__public_fundi	econ_up	updated_domains__econ_up	no_updates	updated_domains__no_updates
restaurant_closed_up	updated_domains__restaurant_c																																					
store_closed_up	updated_domains__store_closed																																					
public_transport_closed_up	updated_domains__public_trans																																					
public_space_closed_up	updated_domains__public_space																																					
social_group_limits_up	updated_domains__social_group																																					
contact_tracing_up	updated_domains__contact_trac																																					
testing_symp_up	updated_domains__testing_symp																																					
testing_asymp_up	updated_domains__testing_asymp																																					
enforcement_deployed_up	updated_domains__enforcemen																																					
state_of_emergency_up	updated_domains__state_of_em																																					
mask_up	updated_domains__mask_up																																					
others_up	updated_domains__others_up																																					
mobile_up	updated_domains__mobile_up																																					
behavior_up	updated_domains__behavior_up																																					
public_funding_up	updated_domains__public_fundi																																					
econ_up	updated_domains__econ_up																																					
no_updates	updated_domains__no_updates																																					
				Field Annotation: @NONEOFTHEABOVE=no_updates																																		
13	admin_1_unit_and_updates_com plete	Section Header: <i>Form Status</i> Complete?	dropdown <table border="1"> <tr> <td>0</td> <td>Incomplete</td> </tr> <tr> <td>1</td> <td>Unverified</td> </tr> <tr> <td>2</td> <td>Complete</td> </tr> </table>		0	Incomplete	1	Unverified	2	Complete																												
0	Incomplete																																					
1	Unverified																																					
2	Complete																																					
Instrument: Border Closures (border_closures)  Enabled as survey ^ Collapse																																						
14	closed_border_specific	Section Header: <i>Border Closures</i> What has changed in terms of restrictions?	checkbox, Required <table border="1"> <tr> <td>1</td> <td>closed_border_specific__1</td> <td>restrictions for people coming in by air</td> </tr> <tr> <td>2</td> <td>closed_border_specific__2</td> <td>restrictions for people coming in by land</td> </tr> <tr> <td>3</td> <td>closed_border_specific__3</td> <td>restrictions for people coming in by sea</td> </tr> <tr> <td>4</td> <td>closed_border_specific__4</td> <td>restrictions for people leaving by air</td> </tr> <tr> <td>5</td> <td>closed_border_specific__5</td> <td>restrictions for people leaving by land</td> </tr> <tr> <td>6</td> <td>closed_border_specific__6</td> <td>restrictions for people leaving by sea</td> </tr> </table>		1	closed_border_specific__1	restrictions for people coming in by air	2	closed_border_specific__2	restrictions for people coming in by land	3	closed_border_specific__3	restrictions for people coming in by sea	4	closed_border_specific__4	restrictions for people leaving by air	5	closed_border_specific__5	restrictions for people leaving by land	6	closed_border_specific__6	restrictions for people leaving by sea																
1	closed_border_specific__1	restrictions for people coming in by air																																				
2	closed_border_specific__2	restrictions for people coming in by land																																				
3	closed_border_specific__3	restrictions for people coming in by sea																																				
4	closed_border_specific__4	restrictions for people leaving by air																																				
5	closed_border_specific__5	restrictions for people leaving by land																																				
6	closed_border_specific__6	restrictions for people leaving by sea																																				

15	closed_border_in_air_status Show the field ONLY if: [closed_border_specific(1)]=1	What is the updated status on restrictions on people coming in by air travel?	dropdown, Required <table><tr><td>1</td><td>closed</td></tr><tr><td>2</td><td>partially closed</td></tr><tr><td>3</td><td>open</td></tr><tr><td>9</td><td>unknown</td></tr></table> Field Annotation: @HIDECHOICE='9'	1	closed	2	partially closed	3	open	9	unknown
1	closed										
2	partially closed										
3	open										
9	unknown										
16	closed_border_in_air_pop Show the field ONLY if: [closed_border_specific(1)]=1 AND [closed_border_in_air_status]=2	For partially closed borders, for which subpopulations are there restrictions for coming in by air travel?	dropdown, Required <table><tr><td>2</td><td>geographic subpopulation</td></tr><tr><td>3</td><td>other subpopulation</td></tr></table>	2	geographic subpopulation	3	other subpopulation				
2	geographic subpopulation										
3	other subpopulation										
17	closed_border_in_air_t Show the field ONLY if: [closed_border_specific(1)]=1 AND [closed_border_in_air_status]<>9	When did this change occur?	text (date_dmy, Min: 2019-12-30), Required								
18	closed_border_in_air_details Show the field ONLY if: [closed_border_specific(1)]=1	Details	notes								
19	closed_border_in_land_status Show the field ONLY if: [closed_border_specific(2)]=1	What is the updated status on restrictions related to people coming in by land?	dropdown, Required <table><tr><td>1</td><td>closed</td></tr><tr><td>2</td><td>partially closed</td></tr><tr><td>3</td><td>open</td></tr><tr><td>9</td><td>unknown</td></tr></table> Field Annotation: @HIDECHOICE='9'	1	closed	2	partially closed	3	open	9	unknown
1	closed										
2	partially closed										
3	open										
9	unknown										
20	closed_border_in_land_pop Show the field ONLY if: [closed_border_specific(2)]=1 AND [closed_border_in_land_status]=2	For partially closed borders, for which subpopulations are there restrictions for coming in by land?	dropdown, Required <table><tr><td>2</td><td>geographic subpopulation</td></tr><tr><td>3</td><td>other subpopulation</td></tr></table>	2	geographic subpopulation	3	other subpopulation				
2	geographic subpopulation										
3	other subpopulation										
21	closed_border_in_land_t Show the field ONLY if: [closed_border_specific(2)]=1 AND [closed_border_in_land_status]<>9	When did this change occur?	text (date_dmy, Min: 2019-12-30), Required								
22	closed_border_in_land_details Show the field ONLY if: [closed_border_specific(2)]=1	Details	notes								
23	closed_border_in_sea_status Show the field ONLY if: [closed_border_specific(3)]=1	What is the updated status on restrictions on people coming in by sea?	dropdown, Required <table><tr><td>1</td><td>closed</td></tr><tr><td>2</td><td>partially closed</td></tr><tr><td>3</td><td>open</td></tr><tr><td>9</td><td>unknown</td></tr></table> Field Annotation: @HIDECHOICE='9'	1	closed	2	partially closed	3	open	9	unknown
1	closed										
2	partially closed										
3	open										
9	unknown										
24	closed_border_in_sea_pop Show the field ONLY if: [closed_border_specific(3)]=1 AND [closed_border_in_sea_status]=2	For partially closed borders, for which subpopulations are there restrictions for coming in by sea?	dropdown, Required <table><tr><td>2</td><td>geographic subpopulation</td></tr><tr><td>3</td><td>other subpopulation</td></tr></table>	2	geographic subpopulation	3	other subpopulation				
2	geographic subpopulation										
3	other subpopulation										
25	closed_border_in_sea_t Show the field ONLY if: [closed_border_specific(3)]=1 AND [closed_border_in_sea_status]<>9	When did this change occur?	text (date_dmy, Min: 2019-12-30), Required								
26	closed_border_in_sea_details Show the field ONLY if: [closed_border_specific(3)]=1	Details	notes								


27	closed_border_out_air_status Show the field ONLY if: [closed_border_specific(4)]=1	What is the updated status on restrictions on people leaving by air travel?	dropdown, Required <table><tr><td>1</td><td>closed</td></tr><tr><td>2</td><td>partially closed</td></tr><tr><td>3</td><td>open</td></tr><tr><td>9</td><td>unknown</td></tr></table> Field Annotation: @HIDECHOICE='9'	1	closed	2	partially closed	3	open	9	unknown
1	closed										
2	partially closed										
3	open										
9	unknown										
28	closed_border_out_air_pop Show the field ONLY if: [closed_border_specific(4)]=1 AND [closed_border_out_air_status]=2	For partially closed borders, for which subpopulations are there restrictions for leaving by air travel?	dropdown, Required <table><tr><td>2</td><td>geographic subpopulation</td></tr><tr><td>3</td><td>other subpopulation</td></tr></table>	2	geographic subpopulation	3	other subpopulation				
2	geographic subpopulation										
3	other subpopulation										
29	closed_border_out_air_t Show the field ONLY if: [closed_border_specific(4)]=1 AND [closed_border_out_air_status]<>9	When did this change occur?	text (date_dmy, Min: 2019-12-30), Required								
30	closed_border_out_air_details Show the field ONLY if: [closed_border_specific(4)]=1	Details	notes								
31	closed_border_out_land_status Show the field ONLY if: [closed_border_specific(5)]=1	What is the updated status on restrictions on people leaving by land?	dropdown, Required <table><tr><td>1</td><td>closed</td></tr><tr><td>2</td><td>partially closed</td></tr><tr><td>3</td><td>open</td></tr><tr><td>9</td><td>unknown</td></tr></table> Field Annotation: @HIDECHOICE='9'	1	closed	2	partially closed	3	open	9	unknown
1	closed										
2	partially closed										
3	open										
9	unknown										
32	closed_border_out_land_pop Show the field ONLY if: [closed_border_specific(5)]=1 AND [closed_border_out_land_status]=2	For partially closed borders, for which subpopulations are there restrictions for leaving by land?	dropdown, Required <table><tr><td>2</td><td>geographic subpopulation</td></tr><tr><td>3</td><td>other subpopulation</td></tr></table>	2	geographic subpopulation	3	other subpopulation				
2	geographic subpopulation										
3	other subpopulation										
33	closed_border_out_land_t Show the field ONLY if: [closed_border_specific(5)]=1 AND [closed_border_out_land_status]<>9	When did this change occur?	text (date_dmy, Min: 2019-12-30), Required								
34	closed_border_out_land_details Show the field ONLY if: [closed_border_specific(5)]=1	Details	notes								
35	closed_border_out_sea_status Show the field ONLY if: [closed_border_specific(6)]=1	What is the updated status on restrictions on people leaving by sea?	dropdown, Required <table><tr><td>1</td><td>closed</td></tr><tr><td>2</td><td>partially closed</td></tr><tr><td>3</td><td>open</td></tr><tr><td>9</td><td>unknown</td></tr></table> Field Annotation: @HIDECHOICE='9'	1	closed	2	partially closed	3	open	9	unknown
1	closed										
2	partially closed										
3	open										
9	unknown										
36	closed_border_out_sea_pop Show the field ONLY if: [closed_border_specific(6)]=1 AND [closed_border_out_sea_status]=2	For partially closed borders, for which subpopulations are there restrictions for leaving by sea?	dropdown, Required <table><tr><td>2</td><td>geographic subpopulation</td></tr><tr><td>3</td><td>other subpopulation</td></tr></table>	2	geographic subpopulation	3	other subpopulation				
2	geographic subpopulation										
3	other subpopulation										
37	closed_border_out_sea_t Show the field ONLY if: [closed_border_specific(6)]=1 AND [closed_border_out_sea_status]<>9	When did this change occur?	text (date_dmy, Min: 2019-12-30), Required								
38	closed_border_out_sea_details Show the field ONLY if: [closed_border_specific(6)]=1	Details	notes								

39	closed_border_source Show the field ONLY if: ([closed_border_specific(1)]=1 AND [closed_border_in_air_status]<>9) OR ([closed_border_specific(2)]=1 AND [closed_border_in_land_status]<>9) OR ([closed_border_specific(3)]=1 AND [closed_border_in_sea_status]<>9) OR ([closed_border_specific(4)]=1 AND [closed_border_out_air_status]<>9) OR ([closed_border_specific(5)]=1 AND [closed_border_out_land_status]<>9) OR ([closed_border_specific(6)]=1 AND [closed_border_out_sea_status]<>9)	Source document(s) <i>Make a pdf from the source document(s) and upload here. If multiple documents create a .zip file and upload the zipped directory.</i>	file, Required								
40	closed_border_url Show the field ONLY if: ([closed_border_specific(1)]=1 AND [closed_border_in_air_status]<>9) OR ([closed_border_specific(2)]=1 AND [closed_border_in_land_status]<>9) OR ([closed_border_specific(3)]=1 AND [closed_border_in_sea_status]<>9) OR ([closed_border_specific(4)]=1 AND [closed_border_out_air_status]<>9) OR ([closed_border_specific(5)]=1 AND [closed_border_out_land_status]<>9) OR ([closed_border_specific(6)]=1 AND [closed_border_out_sea_status]<>9)	Link to source online	notes								
41	border_closures_complete	Section Header: <i>Form Status</i> Complete?	dropdown <table border="1"> <tr><td>0</td><td>Incomplete</td></tr> <tr><td>1</td><td>Unverified</td></tr> <tr><td>2</td><td>Complete</td></tr> </table>	0	Incomplete	1	Unverified	2	Complete		
0	Incomplete										
1	Unverified										
2	Complete										
Instrument: Limiting Movement within Administrative Unit Borders (limiting_movement_within_administrative_unit_borde) Enabled as survey ^ Collapse											
42	limited_mvt_status	Section Header: <i>Limiting Movement within Administrative Unit Borders Note:- This section captures closures of sub-areas (towns, cities, counties) and closures of roads between them- This section does NOT include household confinement orders (including curfews), quarantine, self-isolation or border closures.</i> What is the updated status on restricting movement for individuals within the borders of the administrative unit?	dropdown, Required <table border="1"> <tr><td>1</td><td>fully restricted</td></tr> <tr><td>2</td><td>partially restricted</td></tr> <tr><td>3</td><td>unrestricted</td></tr> <tr><td>9</td><td>unknown</td></tr> </table> Field Annotation: @HIDECHOICE='9'	1	fully restricted	2	partially restricted	3	unrestricted	9	unknown
1	fully restricted										
2	partially restricted										
3	unrestricted										
9	unknown										
43	limited_mvt_pop Show the field ONLY if: [limited_mvt_status]=2	For partially restricted movement, to which population does this policy apply?	dropdown, Required <table border="1"> <tr><td>1</td><td>entire population</td></tr> <tr><td>2</td><td>geographic subpopulation</td></tr> <tr><td>3</td><td>other subpopulation</td></tr> </table>	1	entire population	2	geographic subpopulation	3	other subpopulation		
1	entire population										
2	geographic subpopulation										
3	other subpopulation										
44	limited_mvt_t	When did this change occur?	text (date_dmy, Min: 2019-12-30), Required								
45	limited_mvt_details Show the field ONLY if: [limited_mvt_status] <> 9	Details	notes								
46	limited_mvt_source Show the field ONLY if: [limited_mvt_status] <> 9	Source document(s) <i>Make a pdf from the source document(s) and upload here. If multiple documents create a .zip file and upload the zipped directory.</i>	file, Required								
47	limited_mvt_url Show the field ONLY if: [limited_mvt_status] <> 9	url	notes								
48	limiting_movement_within_administrative_unit_borde_complete	Section Header: <i>Form Status</i> Complete?	dropdown <table border="1"> <tr><td>0</td><td>Incomplete</td></tr> <tr><td>1</td><td>Unverified</td></tr> <tr><td>2</td><td>Complete</td></tr> </table>	0	Incomplete	1	Unverified	2	Complete		
0	Incomplete										
1	Unverified										
2	Complete										
Instrument: Household Confinement (household_confinement) Enabled as survey ^ Collapse											

49	household_confined_status	<p>Section Header: <i>Household Confinement Note: mandates almost always include provisions for leaving home for essential reasons including groceries, medical emergencies and sometimes exercise. note expectations in details if possible.</i></p> <p>Are there policies restricting people to their households? Notes: - partial restriction refers to situations where there may be curfews or limited movement during specific periods. - this is different from home-isolation of cases and quarantine of potentially exposed groups (see home-isolation/quarantine sub-survey)</p>	<p>dropdown, Required</p> <table border="1"> <tr><td>1</td><td>fully restricted</td></tr> <tr><td>2</td><td>partially restricted</td></tr> <tr><td>3</td><td>unrestricted</td></tr> <tr><td>9</td><td>unknown</td></tr> </table> <p>Field Annotation: @HIDECHOICE='9'</p>	1	fully restricted	2	partially restricted	3	unrestricted	9	unknown				
1	fully restricted														
2	partially restricted														
3	unrestricted														
9	unknown														
50	household_confined_pop	To which population does this policy apply?	<p>dropdown, Required</p> <table border="1"> <tr><td>1</td><td>entire population</td></tr> <tr><td>2</td><td>geographic subpopulation</td></tr> <tr><td>3</td><td>other subpopulation</td></tr> </table>	1	entire population	2	geographic subpopulation	3	other subpopulation						
1	entire population														
2	geographic subpopulation														
3	other subpopulation														
51	household_confined_required	Is this required or only a recommendation?	<p>dropdown, Required</p> <table border="1"> <tr><td>1</td><td>recommended</td></tr> <tr><td>2</td><td>required</td></tr> <tr><td>9</td><td>unknown</td></tr> </table>	1	recommended	2	required	9	unknown						
1	recommended														
2	required														
9	unknown														
52	household_confined_enforcement	Is this confinement being enforced by police or military?	<p>yesno</p> <table border="1"> <tr><td>1</td><td>Yes</td></tr> <tr><td>0</td><td>No</td></tr> </table>	1	Yes	0	No								
1	Yes														
0	No														
53	household_confined_t	Date of policy change	text (date_dmy, Min: 2019-12-30), Required												
54	household_confined_desc	Details	notes												
55	household_confined_source	<p>Source document(s)</p> <p><i>Make a pdf from the source document(s) and upload here. If multiple documents create a .zip file and upload the zipped directory.</i></p>	file, Required												
56	household_confined_url	url	notes												
57	household_confinement_complete	<p>Section Header: <i>Form Status</i></p> <p>Complete?</p>	<p>dropdown</p> <table border="1"> <tr><td>0</td><td>Incomplete</td></tr> <tr><td>1</td><td>Unverified</td></tr> <tr><td>2</td><td>Complete</td></tr> </table>	0	Incomplete	1	Unverified	2	Complete						
0	Incomplete														
1	Unverified														
2	Complete														
<p>Instrument: Quarantine and Home-Isolation (quarantine_and_homeisolation)  Enabled as survey ⤴ Collapse</p>															
58	quar_iso_choice	<p>Section Header: <i>Quarantine specifically refers to separating and restricting the movement of individuals who may have been exposed, but have not shown symptoms nor have been confirmed to have been infected. Home-Isolation separates those who are symptomatic or have a confirmed infection. See the CDC website for clarification https://www.cdc.gov/quarantine/index.html</i></p> <p>Have policies surrounding both quarantine and home-isolation changed?</p>	<p>dropdown, Required</p> <table border="1"> <tr><td>1</td><td>quarantine only</td></tr> <tr><td>2</td><td>home-isolation only</td></tr> <tr><td>3</td><td>both</td></tr> </table>	1	quarantine only	2	home-isolation only	3	both						
1	quarantine only														
2	home-isolation only														
3	both														
59	quar_pop	For which populations have quarantine measures changed since the last update?	<p>checkbox, Required</p> <table border="1"> <tr><td>1</td><td>quar_pop__1</td><td>travelers</td></tr> <tr><td>2</td><td>quar_pop__2</td><td>contacts of confirmed cases</td></tr> <tr><td>3</td><td>quar_pop__3</td><td>contacts of suspected (symptomatic) cases</td></tr> <tr><td>4</td><td>quar_pop__4</td><td>other</td></tr> </table>	1	quar_pop__1	travelers	2	quar_pop__2	contacts of confirmed cases	3	quar_pop__3	contacts of suspected (symptomatic) cases	4	quar_pop__4	other
1	quar_pop__1	travelers													
2	quar_pop__2	contacts of confirmed cases													
3	quar_pop__3	contacts of suspected (symptomatic) cases													
4	quar_pop__4	other													
60	quar_travel_status	What is the current status of quarantine measures for travelers?	<p>dropdown, Required</p> <table border="1"> <tr><td>0</td><td>none</td></tr> <tr><td>1</td><td>recommended</td></tr> <tr><td>2</td><td>required</td></tr> </table>	0	none	1	recommended	2	required						
0	none														
1	recommended														
2	required														
61	quar_travel_duration	How long does the quarantine last for travelers? (i.e. this is typically days from arriving but please note if other)	text (number, Min: 0)												

	62	quar_travel_t Show the field ONLY if: [quar_pop(1)]=1	Date of policy change (travelers)	text (date_dmy, Min: 2019-12-30), Required									
	63	quar_confirm_status Show the field ONLY if: [quar_pop(2)]=1	What is the current status of quarantine measures for contacts of confirmed cases?	dropdown, Required <table><tr><td>0</td><td>none</td></tr><tr><td>1</td><td>recommended</td></tr><tr><td>2</td><td>required</td></tr></table>	0	none	1	recommended	2	required			
0	none												
1	recommended												
2	required												
	64	quar_confirm_duration Show the field ONLY if: [quar_pop(2)]=1	How long does the quarantine last for contacts of confirmed cases? (this is typically days since last exposure but please note if other)	text (number, Min: 0)									
	65	quar_confirm_t Show the field ONLY if: [quar_pop(2)]=1	Date of policy change (contacts of confirmed cases)	text (date_dmy, Min: 2019-12-30), Required									
	66	quar_suspect_status Show the field ONLY if: [quar_pop(3)]=1	What is the current status of quarantine measures for contacts of suspected cases?	dropdown, Required <table><tr><td>0</td><td>none</td></tr><tr><td>1</td><td>recommended</td></tr><tr><td>2</td><td>required</td></tr></table>	0	none	1	recommended	2	required			
0	none												
1	recommended												
2	required												
	67	quar_suspect_duration Show the field ONLY if: [quar_pop(3)]=1	How long (i.e. days since last exposure) does the quarantine last for contacts of suspected cases?	text (number, Min: 0)									
	68	quar_suspect_t Show the field ONLY if: [quar_pop(3)]=1	Date of policy change (contacts of suspected cases)	text (date_dmy, Min: 2019-12-30), Required									
	69	quar_other_status Show the field ONLY if: [quar_pop(4)]=1	What is the current status of quarantine measures for the "other" population?	dropdown, Required <table><tr><td>0</td><td>none</td></tr><tr><td>1</td><td>recommended</td></tr><tr><td>2</td><td>required</td></tr></table>	0	none	1	recommended	2	required			
0	none												
1	recommended												
2	required												
	70	quar_other_duration Show the field ONLY if: [quar_pop(4)]=1	How long (i.e. days since last exposure) does the quarantine last for the "other" population? Describe other population in description field below	text (number, Min: 0)									
	71	quar_other_t Show the field ONLY if: [quar_pop(4)]=1	Date of policy change (other)	text (date_dmy, Min: 2019-12-30), Required									
	72	quar_desc Show the field ONLY if: [quar_iso_choice] <> 2	Quarantine Details	notes									
	73	iso_pop Show the field ONLY if: [quar_iso_choice] <> 1	For which populations have home-isolation measures changed since the last update?	checkbox, Required <table><tr><td>1</td><td>iso_pop__1</td><td>suspected (symptomatic) cases</td></tr><tr><td>2</td><td>iso_pop__2</td><td>non-hospitalized confirmed cases</td></tr><tr><td>3</td><td>iso_pop__3</td><td>confirmed cases discharged from the hospital</td></tr></table>	1	iso_pop__1	suspected (symptomatic) cases	2	iso_pop__2	non-hospitalized confirmed cases	3	iso_pop__3	confirmed cases discharged from the hospital
1	iso_pop__1	suspected (symptomatic) cases											
2	iso_pop__2	non-hospitalized confirmed cases											
3	iso_pop__3	confirmed cases discharged from the hospital											
	74	iso_suspect_status Show the field ONLY if: [iso_pop(1)]=1	What is the current status of home-isolation measures for suspected cases?	dropdown, Required <table><tr><td>0</td><td>none</td></tr><tr><td>1</td><td>recommended</td></tr><tr><td>2</td><td>required</td></tr></table>	0	none	1	recommended	2	required			
0	none												
1	recommended												
2	required												
	75	iso_suspect_t Show the field ONLY if: [iso_pop(1)]=1	Date of policy change (suspected cases) <i>if rounding date, please make a note in details</i>	text (date_dmy), Required									
	76	iso_confirm_status Show the field ONLY if: [iso_pop(2)]=1	What is the current status of home-isolation measures for non-hospitalized confirmed cases?	dropdown, Required <table><tr><td>0</td><td>none</td></tr><tr><td>1</td><td>recommended</td></tr><tr><td>2</td><td>required</td></tr></table>	0	none	1	recommended	2	required			
0	none												
1	recommended												
2	required												
	77	iso_confirm_t Show the field ONLY if: [iso_pop(2)]=1	Date of policy change (non-hospitalized confirmed cases) <i>if rounding date, please make a note in details</i>	text (date_dmy), Required									


78	iso_discharged_status Show the field ONLY if: [iso_pop(3)]=1	What is the current status of home-isolation measures for discharged confirmed cases?	dropdown, Required 0 none 1 recommended 2 required
79	iso_discharged_t Show the field ONLY if: [iso_pop(3)]=1	Date of policy change (discharged confirmed cases) <i>if rounding date, please make a note in details</i>	text (date_dmy), Required, Identifier
80	isolation_desc Show the field ONLY if: [quar_iso_choice] <> 1	Home-Isolation Details	notes
81	quar_iso_source	Source document(s) <i>Make a pdf from the source document(s) and upload here. If multiple documents create a .zip file and upload the zipped directory.</i>	file, Required
82	quar_iso_url	Please provide links (urls) to source document(s). If multiple, separate with a semi-colon.	notes
83	quarantine_and_homeisolation_c complete	Section Header: <i>Form Status</i> Complete?	dropdown 0 Incomplete 1 Unverified 2 Complete

Instrument: **Symptom Screening** (symp_screening)  Enabled as survey[^ Collapse](#)

84	symp_screening_specific	Section Header: <i>Symptom Screening</i> What aspects of symptom screening policy have changed?	checkbox 1 symp_screening_specific__1 screening people coming in by air 2 symp_screening_specific__2 screening people coming in by land 3 symp_screening_specific__3 screening people coming in by sea 4 symp_screening_specific__4 screening at checkpoints within borders
85	symp_screening_air_status Show the field ONLY if: [symp_screening_specific(1)]=1	What is the updated status on symptom screening for those arriving by air? <i>no policy' is the same as lack of recommendation for each type of screening</i>	dropdown, Required 0 no policy 1 recommended 2 required 9 unknown Field Annotation: @HIDECHOICE='9'
86	symp_screening_air_pop Show the field ONLY if: [symp_screening_specific(1)]=1	To which population does this policy apply?	dropdown, Required 1 entire population 2 geographic subpopulation 3 other subpopulation
87	symp_screening_air_t Show the field ONLY if: [symp_screening_specific(1)]=1 A ND [symp_screening_air_status]< >9	Date of policy change	text (date_dmy, Min: 2019-12-30), Required
88	symp_screening_air_details Show the field ONLY if: [symp_screening_specific(1)]=1	Details	notes
89	symp_screening_land_status Show the field ONLY if: [symp_screening_specific(2)]=1	What is the updated status on symptom screening for those arriving by land?	dropdown, Required 0 no policy 1 recommended 2 required 9 unknown Field Annotation: @HIDECHOICE='9'
90	symp_screening_land_pop Show the field ONLY if: [symp_screening_specific(2)]=1	To which population does this policy apply?	dropdown, Required 1 entire population 2 geographic subpopulation 3 other subpopulation

91	symp_screening_land_t Show the field ONLY if: [symp_screening_specific(2)]=1 A ND [symp_screening_land_status] <>9	Date of policy change	text (date_dmy, Min: 2019-12-30), Required								
92	symp_screening_land_details Show the field ONLY if: [symp_screening_specific(2)]=1	Details	notes								
93	symp_screening_sea_status Show the field ONLY if: [symp_screening_specific(3)]=1	What is the updated status on symptom screening for those arriving by sea?	dropdown, Required <table><tr><td>0</td><td>no policy</td></tr><tr><td>1</td><td>recommended</td></tr><tr><td>2</td><td>required</td></tr><tr><td>9</td><td>unknown</td></tr></table> Field Annotation: @HIDECHOICE='9'	0	no policy	1	recommended	2	required	9	unknown
0	no policy										
1	recommended										
2	required										
9	unknown										
94	symp_screening_sea_pop Show the field ONLY if: [symp_screening_specific(3)]=1	To which population does this policy apply?	dropdown, Required <table><tr><td>1</td><td>entire population</td></tr><tr><td>2</td><td>geographic subpopulation</td></tr><tr><td>3</td><td>other subpopulation</td></tr></table>	1	entire population	2	geographic subpopulation	3	other subpopulation		
1	entire population										
2	geographic subpopulation										
3	other subpopulation										
95	symp_screening_sea_t Show the field ONLY if: [symp_screening_specific(3)]=1 A ND [symp_screening_sea_status]< >9	Date of policy change	text (date_dmy, Min: 2019-12-30), Required								
96	symp_screening_sea_details Show the field ONLY if: [symp_screening_specific(3)]=1	Details	notes								
97	symp_screening_within_status Show the field ONLY if: [symp_screening_specific(4)]=1	What is the updated status on symptom screening for those already within the borders? <i>you will be able to specify sub-groups in the next question</i>	dropdown, Required <table><tr><td>0</td><td>no policy</td></tr><tr><td>1</td><td>recommended</td></tr><tr><td>2</td><td>required</td></tr><tr><td>9</td><td>unknown</td></tr></table> Field Annotation: @HIDECHOICE='9'	0	no policy	1	recommended	2	required	9	unknown
0	no policy										
1	recommended										
2	required										
9	unknown										
98	symp_screening_within_pop Show the field ONLY if: [symp_screening_specific(4)]=1 A ND [symp_screening_within_statu s]<>9	To which population does this policy apply?	dropdown, Required <table><tr><td>1</td><td>random sample</td></tr><tr><td>2</td><td>geographic subpopulation</td></tr><tr><td>3</td><td>other subpopulation</td></tr></table>	1	random sample	2	geographic subpopulation	3	other subpopulation		
1	random sample										
2	geographic subpopulation										
3	other subpopulation										
99	symp_screening_within_t Show the field ONLY if: [symp_screening_specific(4)]=1 A ND [symp_screening_within_statu s]<>9	Date of policy change	text (date_dmy, Min: 2019-12-30), Required								
100	symp_screening_within_details Show the field ONLY if: [symp_screening_specific(4)]=1	Details	notes								
101	symp_screening_source Show the field ONLY if: ([symp_screening_specific(1)]=1 A ND [symp_screening_air_status]< >9) OR ([symp_screening_specifi c(2)]=1 AND [symp_screening_land _status]<>9) OR ([symp_screening _specific(3)]=1 AND [symp_scre ening_sea_status]<>9) OR ([symp_sc reening_specific(4)]=1 AND [symp _screening_within_status]<>9)	Source document(s) <i>Make a pdf from the source document(s) and upload here. If multiple documents create a .zip file and upload the zipped directory.</i>	file, Required								

102	symp_screening_url Show the field ONLY if: ([symp_screening_specific(1)]=1 AND [symp_screening_air_status]<>9) OR ([symp_screening_specific(2)]=1 AND [symp_screening_land_status]<>9) OR ([symp_screening_specific(3)]=1 AND [symp_screening_sea_status]<>9) OR ([symp_screening_specific(4)]=1 AND [symp_screening_within_status]<>9)	url <i>(put yes if this first data entry for this admin unit)</i>	notes						
103	symptom_screening_complete Section Header: <i>Form Status</i> Complete?	dropdown <table border="1"> <tr><td>0</td><td>Incomplete</td></tr> <tr><td>1</td><td>Unverified</td></tr> <tr><td>2</td><td>Complete</td></tr> </table>	0	Incomplete	1	Unverified	2	Complete	
0	Incomplete								
1	Unverified								
2	Complete								

Instrument: **School Closures** (school_closures)  Enabled as survey [^ Collapse](#)

104	school_closed_specific Section Header: <i>School Closures</i> What has changed in terms of school closure policy? Note: Age groups are only an approximation and may differ between regions.	checkbox, Required <table border="1"> <tr><td>1</td><td>school_closed_specific__1</td><td>nursery school closures (< 5 yrs)</td></tr> <tr><td>2</td><td>school_closed_specific__2</td><td>primary school closures (5 - 11 yrs)</td></tr> <tr><td>3</td><td>school_closed_specific__3</td><td>secondary school closures (12 - 18 yrs)</td></tr> <tr><td>4</td><td>school_closed_specific__4</td><td>post-secondary school closures (>18 yrs)</td></tr> <tr><td>9</td><td>school_closed_specific__9</td><td>unknown</td></tr> </table> Field Annotation: @HIDECHOICE='9'	1	school_closed_specific__1	nursery school closures (< 5 yrs)	2	school_closed_specific__2	primary school closures (5 - 11 yrs)	3	school_closed_specific__3	secondary school closures (12 - 18 yrs)	4	school_closed_specific__4	post-secondary school closures (>18 yrs)	9	school_closed_specific__9	unknown
1	school_closed_specific__1	nursery school closures (< 5 yrs)															
2	school_closed_specific__2	primary school closures (5 - 11 yrs)															
3	school_closed_specific__3	secondary school closures (12 - 18 yrs)															
4	school_closed_specific__4	post-secondary school closures (>18 yrs)															
9	school_closed_specific__9	unknown															
105	nursery_school_closed_status Show the field ONLY if: [school_closed_specific(1)]=1	What is the updated status related to the closure of nursery schools? dropdown, Required <table border="1"> <tr><td>0</td><td>closed</td></tr> <tr><td>1</td><td>partially closed</td></tr> <tr><td>2</td><td>open</td></tr> <tr><td>9</td><td>unknown</td></tr> </table> Field Annotation: @HIDECHOICE='9'	0	closed	1	partially closed	2	open	9	unknown							
0	closed																
1	partially closed																
2	open																
9	unknown																
106	nursery_school_closed_pop Show the field ONLY if: [school_closed_specific(1)]=1	To which population does this policy apply? dropdown, Required <table border="1"> <tr><td>1</td><td>entire population</td></tr> <tr><td>2</td><td>geographic subpopulation</td></tr> <tr><td>3</td><td>other subpopulation</td></tr> </table>	1	entire population	2	geographic subpopulation	3	other subpopulation									
1	entire population																
2	geographic subpopulation																
3	other subpopulation																
107	nursery_school_closed_req Show the field ONLY if: [school_closed_specific(1)]=1 AND [nursery_school_closed_status]<>2	Is any aspect of this policy mandatory (versus recommended)? dropdown, Required <table border="1"> <tr><td>0</td><td>no</td></tr> <tr><td>1</td><td>yes</td></tr> <tr><td>9</td><td>unknown</td></tr> </table>	0	no	1	yes	9	unknown									
0	no																
1	yes																
9	unknown																
108	nursery_school_closed_capacity Show the field ONLY if: [nursery_school_closed_status]=1	Are there policies in place reducing the classroom size or number of hours students are at school? dropdown, Required <table border="1"> <tr><td>1</td><td>Yes</td></tr> <tr><td>0</td><td>No</td></tr> <tr><td>9</td><td>Unknown</td></tr> </table>	1	Yes	0	No	9	Unknown									
1	Yes																
0	No																
9	Unknown																
109	nursery_school_closed_ss Show the field ONLY if: [nursery_school_closed_status]=1 OR [nursery_school_closed_status]=2	Are there policies in place requiring symptom screening of students and/or teachers? dropdown (autocomplete), Required <table border="1"> <tr><td>1</td><td>Yes</td></tr> <tr><td>0</td><td>No</td></tr> <tr><td>9</td><td>Unknown</td></tr> </table>	1	Yes	0	No	9	Unknown									
1	Yes																
0	No																
9	Unknown																
110	nursery_school_closed_t Show the field ONLY if: ([school_closed_specific(1)]=1 AND [nursery_school_closed_status]<>9)	Date of policy change text (date_dmy, Min: 2019-12-30), Required															
111	nursery_school_closed_desc Show the field ONLY if: [school_closed_specific(1)]=1	Details notes															

112	primary_school_closed_status Show the field ONLY if: [school_closed_specific(2)]=1	What is the updated status related to the closure of primary schools?	dropdown, Required <table><tr><td>0</td><td>closed</td></tr><tr><td>1</td><td>partially closed</td></tr><tr><td>2</td><td>open</td></tr><tr><td>9</td><td>unknown</td></tr></table> Field Annotation: @HIDECHOICE='9'	0	closed	1	partially closed	2	open	9	unknown
0	closed										
1	partially closed										
2	open										
9	unknown										
113	primary_school_closed_pop Show the field ONLY if: [school_closed_specific(2)]=1	To which population does this policy apply?	dropdown, Required <table><tr><td>1</td><td>entire population</td></tr><tr><td>2</td><td>geographic subpopulation</td></tr><tr><td>3</td><td>other subpopulation</td></tr></table>	1	entire population	2	geographic subpopulation	3	other subpopulation		
1	entire population										
2	geographic subpopulation										
3	other subpopulation										
114	primary_school_closed_req Show the field ONLY if: [school_closed_specific(2)]=1 AND [primary_school_closed_status]<>2	Is any aspect of this policy mandatory (versus recommended)?	dropdown, Required <table><tr><td>0</td><td>no</td></tr><tr><td>1</td><td>yes</td></tr><tr><td>9</td><td>unknown</td></tr></table>	0	no	1	yes	9	unknown		
0	no										
1	yes										
9	unknown										
115	primary_school_closed_capacity Show the field ONLY if: [primary_school_closed_status]=1	Are there policies in place reducing the classroom size or number of hours students are at school?	dropdown, Required <table><tr><td>1</td><td>Yes</td></tr><tr><td>0</td><td>No</td></tr><tr><td>9</td><td>Unknown</td></tr></table>	1	Yes	0	No	9	Unknown		
1	Yes										
0	No										
9	Unknown										
116	primary_school_closed_ss Show the field ONLY if: [primary_school_closed_status]=1 OR [primary_school_closed_status]=2	Are there policies in place requiring symptom screening of students and/or teachers?	dropdown (autocomplete), Required <table><tr><td>1</td><td>Yes</td></tr><tr><td>0</td><td>No</td></tr><tr><td>9</td><td>Unknown</td></tr></table>	1	Yes	0	No	9	Unknown		
1	Yes										
0	No										
9	Unknown										
117	primary_school_closed_t Show the field ONLY if: [school_closed_specific(2)]=1 AND [primary_school_closed_status] < > 9	Date of policy change	text (date_dmy, Min: 2019-12-30), Required								
118	primary_school_closed_desc Show the field ONLY if: [school_closed_specific(2)]=1	Details	notes								
119	sec_school_closed_status Show the field ONLY if: [school_closed_specific(3)]=1	What is the updated status related to the closure of secondary schools?	dropdown, Required <table><tr><td>0</td><td>closed</td></tr><tr><td>1</td><td>partially closed</td></tr><tr><td>2</td><td>open</td></tr><tr><td>9</td><td>unknown</td></tr></table> Field Annotation: @HIDECHOICE='9'	0	closed	1	partially closed	2	open	9	unknown
0	closed										
1	partially closed										
2	open										
9	unknown										
120	sec_school_closed_pop Show the field ONLY if: [school_closed_specific(3)]=1	To which population does this policy apply?	dropdown, Required <table><tr><td>1</td><td>entire population</td></tr><tr><td>2</td><td>geographic subpopulation</td></tr><tr><td>3</td><td>other subpopulation</td></tr></table>	1	entire population	2	geographic subpopulation	3	other subpopulation		
1	entire population										
2	geographic subpopulation										
3	other subpopulation										
121	sec_school_closed_req Show the field ONLY if: [school_closed_specific(3)]=1 AND [sec_school_closed_status]<>2	Is any aspect of this policy mandatory (versus recommended)?	dropdown, Required <table><tr><td>0</td><td>no</td></tr><tr><td>1</td><td>yes</td></tr><tr><td>9</td><td>unknown</td></tr></table>	0	no	1	yes	9	unknown		
0	no										
1	yes										
9	unknown										
122	sec_school_closed_capacity Show the field ONLY if: [sec_school_closed_status]=1	Are there policies in place reducing the classroom size or number of hours students are at school?	dropdown, Required <table><tr><td>1</td><td>Yes</td></tr><tr><td>0</td><td>No</td></tr><tr><td>9</td><td>Unknown</td></tr></table>	1	Yes	0	No	9	Unknown		
1	Yes										
0	No										
9	Unknown										
123	sec_school_closed_ss Show the field ONLY if: [sec_school_closed_status]=1 OR [sec_school_closed_status]=2	Are there policies in place requiring symptom screening of students and/or teachers?	dropdown (autocomplete), Required <table><tr><td>1</td><td>Yes</td></tr><tr><td>0</td><td>No</td></tr><tr><td>9</td><td>Unknown</td></tr></table>	1	Yes	0	No	9	Unknown		
1	Yes										
0	No										
9	Unknown										

124	sec_school_closed_t Show the field ONLY if: [school_closed_specific(3)]=1 AND [sec_school_closed_status] <> 9	Date of policy change	text (date_dmy, Min: 2019-12-30), Required								
125	sec_school_closed_desc Show the field ONLY if: [school_closed_specific(3)]=1	Details	notes								
126	postsec_school_closed_status Show the field ONLY if: [school_closed_specific(4)]=1	What is the updated status related to the closure of post-secondary schools?	dropdown, Required <table><tr><td>0</td><td>closed</td></tr><tr><td>1</td><td>partially closed</td></tr><tr><td>2</td><td>open</td></tr><tr><td>9</td><td>unknown</td></tr></table> Field Annotation: @HIDECHOICE='9'	0	closed	1	partially closed	2	open	9	unknown
0	closed										
1	partially closed										
2	open										
9	unknown										
127	postsec_school_closed_pop Show the field ONLY if: [school_closed_specific(4)]=1	To which population does this policy apply?	dropdown, Required <table><tr><td>1</td><td>entire population</td></tr><tr><td>2</td><td>geographic subpopulation</td></tr><tr><td>3</td><td>other subpopulation</td></tr></table>	1	entire population	2	geographic subpopulation	3	other subpopulation		
1	entire population										
2	geographic subpopulation										
3	other subpopulation										
128	postsec_school_closed_req Show the field ONLY if: [school_closed_specific(4)]=1 AND [postsec_school_closed_status]<> 2	Is any aspect of this policy mandatory (versus recommended)?	dropdown, Required <table><tr><td>0</td><td>no</td></tr><tr><td>1</td><td>yes</td></tr><tr><td>9</td><td>unknown</td></tr></table>	0	no	1	yes	9	unknown		
0	no										
1	yes										
9	unknown										
129	postsec_school_closed_capacity Show the field ONLY if: [postsec_school_closed_status]=1	Are there policies in place reducing the classroom size or number of hours students are at school?	dropdown, Required <table><tr><td>1</td><td>Yes</td></tr><tr><td>0</td><td>No</td></tr><tr><td>9</td><td>Unknown</td></tr></table>	1	Yes	0	No	9	Unknown		
1	Yes										
0	No										
9	Unknown										
130	postsec_school_closed_ss Show the field ONLY if: [postsec_school_closed_status]=1 OR [postsec_school_closed_status]=2	Are there policies in place requiring symptom screening of students and/or teachers?	dropdown (autocomplete), Required <table><tr><td>1</td><td>Yes</td></tr><tr><td>0</td><td>No</td></tr><tr><td>9</td><td>Unknown</td></tr></table>	1	Yes	0	No	9	Unknown		
1	Yes										
0	No										
9	Unknown										
131	postsec_school_closed_t Show the field ONLY if: [school_closed_specific(4)]=1 AND [postsec_school_closed_status] < > 9	Date of policy change	text (date_dmy, Min: 2019-12-30), Required								
132	postsec_school_closed_desc Show the field ONLY if: [school_closed_specific(4)]=1	Details	notes								
133	school_closed_source Show the field ONLY if: ([school_closed_specific(1)]=1 AND [nursery_school_closed_status] <> 9) OR ([school_closed_specific(2)]=1 AND [primary_school_closed_status] <> 9) OR ([school_closed_specific(3)]=1 AND [sec_school_closed_status] <> 9) OR ([school_closed_specific(4)]=1 AND [postsec_school_closed_status] <> 9)	Source document(s) <i>Make a pdf from the source document(s) and upload here. If multiple documents create a .zip file and upload the zipped directory.</i>	file, Required								
134	school_closed_url Show the field ONLY if: ([school_closed_specific(1)]=1 AND [nursery_school_closed_status] <> 9) OR ([school_closed_specific(2)]=1 AND [primary_school_closed_status] <> 9) OR ([school_closed_specific(3)]=1 AND [sec_school_closed_status] <> 9) OR ([school_closed_specific(4)]=1 AND [postsec_school_closed_status] <> 9)	url (please separate multiple urls with a semi-colon)	notes								

135	school_closures_complete	Section Header: <i>Form Status</i> Complete?	dropdown <table border="1"> <tr><td>0</td><td>Incomplete</td></tr> <tr><td>1</td><td>Unverified</td></tr> <tr><td>2</td><td>Complete</td></tr> </table>	0	Incomplete	1	Unverified	2	Complete		
0	Incomplete										
1	Unverified										
2	Complete										
Instrument: Nursing Home/Long-Term Care Closures (nursing_homelongterm_care_closures) Enabled as survey ^ Collapse											
136	nursing_home_closed_status	Section Header: <i>Nursing Home/Long-Term Care Closures</i> Nursing homes/long-term care facility closures to outside visitors?	dropdown, Required <table border="1"> <tr><td>0</td><td>closed</td></tr> <tr><td>1</td><td>partially closed</td></tr> <tr><td>2</td><td>open</td></tr> <tr><td>9</td><td>unknown</td></tr> </table> Field Annotation: @HIDECHOICE='9'	0	closed	1	partially closed	2	open	9	unknown
0	closed										
1	partially closed										
2	open										
9	unknown										
137	nursing_home_closed_req Show the field ONLY if: [nursery_school_closed_status]<>2	Is any aspect of this policy mandatory (versus recommended)?	dropdown, Required <table border="1"> <tr><td>0</td><td>no</td></tr> <tr><td>1</td><td>yes</td></tr> <tr><td>9</td><td>unknown</td></tr> </table>	0	no	1	yes	9	unknown		
0	no										
1	yes										
9	unknown										
138	nursing_home_closed_pop Show the field ONLY if: [nursing_home_closed_status] <>9	To which population does this policy apply?	dropdown, Required <table border="1"> <tr><td>1</td><td>entire population</td></tr> <tr><td>2</td><td>geographic subpopulation</td></tr> <tr><td>3</td><td>other subpopulation</td></tr> </table>	1	entire population	2	geographic subpopulation	3	other subpopulation		
1	entire population										
2	geographic subpopulation										
3	other subpopulation										
139	nursing_home_closed_capacity Show the field ONLY if: [nursing_home_closed_status]=1	Are there policies in place limiting the number of visitors or visitor hours?	dropdown (autocomplete) <table border="1"> <tr><td>1</td><td>Yes</td></tr> <tr><td>0</td><td>No</td></tr> <tr><td>9</td><td>Unknown</td></tr> </table>	1	Yes	0	No	9	Unknown		
1	Yes										
0	No										
9	Unknown										
140	nursing_home_closed_ss Show the field ONLY if: [nursing_home_closed_status]=1 OR [nursing_home_closed_status]=2	Are there policies in place requiring residents, visitors and/or staff at these facilities to do regular symptom screening?	dropdown (autocomplete), Required <table border="1"> <tr><td>1</td><td>Yes</td></tr> <tr><td>0</td><td>No</td></tr> <tr><td>9</td><td>Unknown</td></tr> </table>	1	Yes	0	No	9	Unknown		
1	Yes										
0	No										
9	Unknown										
141	nursing_home_closed_t Show the field ONLY if: [nursing_home_closed_status] <>9	Date of policy change	text (date_dmy, Min: 2019-12-30), Required								
142	nursing_home_closed_desc	Details	notes								
143	nursing_home_closed_source Show the field ONLY if: [nursing_home_closed_status] <>9	Source document(s) <i>Make a pdf from the source document(s) and upload here. If multiple documents create a .zip file and upload the zipped directory.</i>	file, Required								
144	nursing_home_closed_url Show the field ONLY if: [nursing_home_closed_status] <>9	url	notes								
145	nursing_homelongterm_care_closures_complete	Section Header: <i>Form Status</i> Complete?	dropdown <table border="1"> <tr><td>0</td><td>Incomplete</td></tr> <tr><td>1</td><td>Unverified</td></tr> <tr><td>2</td><td>Complete</td></tr> </table>	0	Incomplete	1	Unverified	2	Complete		
0	Incomplete										
1	Unverified										
2	Complete										
Instrument: Office Closures (office_closures) Enabled as survey ^ Collapse											
146	office_closed_status	Section Header: <i>Office Closures</i> Are there policies that have lead to the closure of (non-essential) offices and workplaces?	dropdown, Required <table border="1"> <tr><td>0</td><td>closed</td></tr> <tr><td>1</td><td>partially closed</td></tr> <tr><td>2</td><td>open</td></tr> <tr><td>9</td><td>unknown</td></tr> </table> Field Annotation: @HIDECHOICE='9'	0	closed	1	partially closed	2	open	9	unknown
0	closed										
1	partially closed										
2	open										
9	unknown										

147	office_closed_pop Show the field ONLY if: [office_closed_status]<>9	To which population does this policy apply? <i>this is referring to non-essential workplaces not counting medical workers, those involved with food services etc</i>	dropdown, Required 1 entire population 2 geographic subpopulation 3 other subpopulation
148	office_closed_req Show the field ONLY if: [office_closed_status]<>2	Is any aspect of this policy mandatory (versus recommended)?	dropdown, Required 0 no 1 yes 9 unknown
149	office_closed_capacity Show the field ONLY if: [office_closed_status]=1	Are there policies in place that limit the number of people at workplaces (including limited hours and rotating people)?	dropdown (autocomplete), Required 1 Yes 0 No 9 Unknown
150	office_closed_ss Show the field ONLY if: [office_closed_status]=1 OR [office_closed_status]=2	Are there policies in place requiring regular symptom screening at workplaces?	dropdown (autocomplete), Required 1 Yes 0 No 9 Unknown
151	office_closed_t Show the field ONLY if: [office_closed_status]<>9	Date of policy change	text (date_dmy, Min: 2019-12-30), Required
152	office_closed_desc	Details	notes
153	office_closed_source Show the field ONLY if: [office_closed_status]<>9	Source document(s) <i>Make a pdf from the source document(s) and upload here. If multiple documents create a .zip file and upload the zipped directory.</i>	file, Required
154	office_closed_url Show the field ONLY if: [office_closed_status]<>9	url (if multiple add semi-colon in between)	notes
155	office_closures_complete	Section Header: <i>Form Status</i> Complete?	dropdown 0 Incomplete 1 Unverified 2 Complete

Instrument: **Religious Venue Closures** (religious_venue_closures)  Enabled as survey[^ Collapse](#)

156	religion_closed_status	Section Header: <i>Closures of religious venues</i> Are there policies that have led to the closure of religious venues for services and other gatherings/events? Note: if these venues remain open for administrative staff etc. but not services/gatherings, we still consider this closed.	dropdown, Required 0 closed 1 partially closed 2 open 9 unknown Field Annotation: @HIDECHOICE='9'
157	religion_closed_pop Show the field ONLY if: [religion_closed_status]<>9	To which population does this policy apply?	dropdown, Required 1 entire population 2 geographic subpopulation 3 other subpopulation
158	religion_closed_req Show the field ONLY if: [religion_closed_status]<>2	Is any aspect of this policy mandatory (versus recommended)?	dropdown, Required 0 no 1 yes 9 unknown
159	religion_closed_capacity Show the field ONLY if: [religion_closed_status]=1	Are there policies in place that limit the number of people at religious venues (specific to religious venues, not simply implied under universal gathering limits)?	dropdown (autocomplete), Required 1 Yes 0 No 9 Unknown
160	religion_closed_ss Show the field ONLY if: [religion_closed_status]=1 OR [religion_closed_status]=2	Are there policies in place requiring symptom screening for participation in religious services and events?	dropdown (autocomplete), Required 1 Yes 0 No 9 Unknown

161	religion_closed_t Show the field ONLY if: [religion_closed_status]<>9	Date of policy change	text (date_dmy, Min: 2019-12-30), Required						
162	religion_closed_desc Show the field ONLY if: [religion_closed_status]<>9	Details	notes						
163	religion_closed_source Show the field ONLY if: [religion_closed_status]<>9	Source document(s) <i>Make a pdf from the source document(s) and upload here. If multiple documents create a .zip file and upload the zipped directory.</i>	file, Required						
164	religion_closed_url Show the field ONLY if: [religion_closed_status]<>9	url(s) <i>if multiple urls, please separate with semi-colon</i>	notes						
165	religious_venue_closures_complete	Section Header: <i>Form Status</i> Complete?	dropdown <table><tr><td>0</td><td>Incomplete</td></tr><tr><td>1</td><td>Unverified</td></tr><tr><td>2</td><td>Complete</td></tr></table>	0	Incomplete	1	Unverified	2	Complete
0	Incomplete								
1	Unverified								
2	Complete								

Instrument: **Leisure, Entertainment and Religious Venue Closures** (leisure_entertainment_and_religious_venue_closures)

Enabled as survey

[^ Collapse](#)

166	entertainment_closed_status	Section Header: <i>Closures of leisure and entertainment venues</i> Closing of leisure and entertainment (e.g., movie theaters, night clubs, gyms) venues. Note: there is a separate section about restaurants and a seperate section (as of 2-June-2020) for religious venues	dropdown, Required <table><tr><td>0</td><td>closed</td></tr><tr><td>1</td><td>partially closed</td></tr><tr><td>2</td><td>open</td></tr><tr><td>9</td><td>unknown</td></tr></table> Field Annotation: @HIDECHOICE='9'	0	closed	1	partially closed	2	open	9	unknown
0	closed										
1	partially closed										
2	open										
9	unknown										
167	entertainment_closed_pop Show the field ONLY if: [entertainment_closed_status]<>9	To which population does this policy apply?	dropdown, Required <table><tr><td>1</td><td>entire population</td></tr><tr><td>2</td><td>geographic subpopulation</td></tr><tr><td>3</td><td>other subpopulation</td></tr></table>	1	entire population	2	geographic subpopulation	3	other subpopulation		
1	entire population										
2	geographic subpopulation										
3	other subpopulation										
168	entertainment_closed_req Show the field ONLY if: [entertainment_closed_status]<>2	Is any aspect of this policy mandatory (versus recommended)?	dropdown, Required <table><tr><td>0</td><td>no</td></tr><tr><td>1</td><td>yes</td></tr><tr><td>9</td><td>unknown</td></tr></table>	0	no	1	yes	9	unknown		
0	no										
1	yes										
9	unknown										
169	entertainment_closed_capacity Show the field ONLY if: [entertainment_closed_status]=1	Are there policies in place reducing the occupancy or reducing the hours of operation for leisure and entertainment venues?	dropdown (autocomplete), Required <table><tr><td>1</td><td>Yes</td></tr><tr><td>0</td><td>No</td></tr><tr><td>9</td><td>Unknown</td></tr></table>	1	Yes	0	No	9	Unknown		
1	Yes										
0	No										
9	Unknown										
170	entertainment_closed_ss Show the field ONLY if: [entertainment_closed_status]=1 OR [entertainment_closed_status]=2	Are there policies in place requiring symptom screening for patrons of leisure and entertainment venues?	dropdown (autocomplete), Required <table><tr><td>1</td><td>Yes</td></tr><tr><td>0</td><td>No</td></tr><tr><td>9</td><td>Unknown</td></tr></table>	1	Yes	0	No	9	Unknown		
1	Yes										
0	No										
9	Unknown										
171	entertainment_closed_t Show the field ONLY if: [entertainment_closed_status]<>9	Date of policy change	text (date_dmy, Min: 2019-12-30), Required								
172	entertainment_closed_desc Show the field ONLY if: [entertainment_closed_status]<>9	Details	notes								
173	entertainment_closed_source Show the field ONLY if: [entertainment_closed_status]<>9	Source document(s) <i>Make a pdf from the source document(s) and upload here. If multiple documents create a .zip file and upload the zipped directory.</i>	file, Required								
174	entertainment_closed_url Show the field ONLY if: [entertainment_closed_status]<>9	url	notes								


175	leisure_entertainment_and_religious_venue_closures_complete	Section Header: <i>Form Status</i> Complete?	dropdown <table border="1"> <tr><td>0</td><td>Incomplete</td></tr> <tr><td>1</td><td>Unverified</td></tr> <tr><td>2</td><td>Complete</td></tr> </table>	0	Incomplete	1	Unverified	2	Complete		
0	Incomplete										
1	Unverified										
2	Complete										
Instrument: Restaurant Closures and Restrictions (restaurant_closures_and_restrictions) Enabled as survey ^ Collapse											
176	restaurant_closed_status	Section Header: <i>Restaurants Closures and Restrictions (in-person dining)</i> Closing of in-person restaurant and bars (does not count delivery or take away)	dropdown <table border="1"> <tr><td>0</td><td>closed</td></tr> <tr><td>1</td><td>partially closed</td></tr> <tr><td>2</td><td>open</td></tr> <tr><td>9</td><td>unknown</td></tr> </table> Field Annotation: @HIDECHOICE='9'	0	closed	1	partially closed	2	open	9	unknown
0	closed										
1	partially closed										
2	open										
9	unknown										
177	restaurant_closed_pop Show the field ONLY if: [restaurant_closed_status]<>9	To which population does this policy apply?	dropdown, Required <table border="1"> <tr><td>1</td><td>entire population</td></tr> <tr><td>2</td><td>geographic subpopulation</td></tr> <tr><td>3</td><td>other subpopulation</td></tr> </table>	1	entire population	2	geographic subpopulation	3	other subpopulation		
1	entire population										
2	geographic subpopulation										
3	other subpopulation										
178	restaurant_closed_req Show the field ONLY if: [restaurant_closed_status]<>2	Is any aspect of this policy mandatory (versus recommended)?	dropdown (autocomplete), Required <table border="1"> <tr><td>0</td><td>no</td></tr> <tr><td>1</td><td>yes</td></tr> <tr><td>9</td><td>unknown</td></tr> </table>	0	no	1	yes	9	unknown		
0	no										
1	yes										
9	unknown										
179	restaurant_closed_ss Show the field ONLY if: [restaurant_closed_status]=1 OR [restaurant_closed_status]=2	Are there policies requiring symptom screening of workers or restaurant patrons?	dropdown, Required <table border="1"> <tr><td>1</td><td>Yes</td></tr> <tr><td>0</td><td>No</td></tr> <tr><td>9</td><td>Unknown</td></tr> </table>	1	Yes	0	No	9	Unknown		
1	Yes										
0	No										
9	Unknown										
180	restaurant_closed_t Show the field ONLY if: [restaurant_closed_status]<>9	Date of policy change	text (date_dmy, Min: 2019-12-30), Required								
181	restaurant_closed_desc	Details	notes								
182	restaurant_closed_source Show the field ONLY if: [restaurant_closed_status]<>9	Source document(s) <i>Make a pdf from the source document(s) and upload here. If multiple documents create a .zip file and upload the zipped directory.</i>	file, Required								
183	restaurant_closed_url Show the field ONLY if: [restaurant_closed_status]<>9	url	notes								
184	restaurant_reduced_up	Have there been changes to policy related to the maximum number of people allowed in a restaurant?	dropdown, Required <table border="1"> <tr><td>0</td><td>no</td></tr> <tr><td>1</td><td>yes</td></tr> </table>	0	no	1	yes				
0	no										
1	yes										
185	restaurant_reduced_status Show the field ONLY if: [restaurant_reduced_up]=1	Are there policies in place that limit the number of patrons at a dining establishment (including spacing of tables, occupancy limits)?	dropdown, Required <table border="1"> <tr><td>0</td><td>no</td></tr> <tr><td>1</td><td>recommended</td></tr> <tr><td>2</td><td>required</td></tr> <tr><td>9</td><td>unknown</td></tr> </table>	0	no	1	recommended	2	required	9	unknown
0	no										
1	recommended										
2	required										
9	unknown										
186	restaurant_reduced_max Show the field ONLY if: [restaurant_reduced_status]=1 OR [restaurant_reduced_status]=2	Maximum number of people, density or % reduction mandated (specific units should be noted in details):	text (number)								
187	restaurant_reduced_pop Show the field ONLY if: [restaurant_reduced_up]=1 AND [restaurant_reduced_status]<>9	To which population does this policy apply?	dropdown, Required <table border="1"> <tr><td>1</td><td>entire population</td></tr> <tr><td>2</td><td>geographic subpopulation</td></tr> <tr><td>3</td><td>other subpopulation</td></tr> </table>	1	entire population	2	geographic subpopulation	3	other subpopulation		
1	entire population										
2	geographic subpopulation										
3	other subpopulation										
188	restaurant_reduced_t Show the field ONLY if: [restaurant_reduced_up]=1 AND [restaurant_reduced_status]<>9	Date of policy change	text (date_dmy, Min: 2019-12-30), Required								

	189	restaurant_reduced_desc Show the field ONLY if: [restaurant_reduced_up]=1 AND [restaurant_reduced_status] <> 9	Details	notes						
	190	restaurant_reduced_source Show the field ONLY if: [restaurant_reduced_up]=1 AND [restaurant_reduced_status] <> 9	Source document(s) <i>Make a pdf from the source document(s) and upload here. If multiple documents create a .zip file and upload the zipped directory.</i>	file, Required						
	191	restaurant_reduced_url Show the field ONLY if: [restaurant_reduced_up]=1 AND [restaurant_reduced_status] <> 9	url	notes						
	192	restaurant_closures_and_restrictions_complete	Section Header: <i>Form Status</i> Complete?	dropdown <table><tr><td>0</td><td>Incomplete</td></tr><tr><td>1</td><td>Unverified</td></tr><tr><td>2</td><td>Complete</td></tr></table>	0	Incomplete	1	Unverified	2	Complete
0	Incomplete									
1	Unverified									
2	Complete									


Instrument: **Retail Store Closures** (retail_store_closures)  Enabled as survey[^ Collapse](#)

193	store_closed_status	Section Header: <i>Retail Store Closures</i> Closing of non-essential stores? (Essential stores typically include grocery stores, pharmacies, etc.)	dropdown, Required <table><tr><td>0</td><td>closed</td></tr><tr><td>1</td><td>partially closed</td></tr><tr><td>2</td><td>open</td></tr><tr><td>9</td><td>unknown</td></tr></table> Field Annotation: @HIDECHOICE='9'	0	closed	1	partially closed	2	open	9	unknown
0	closed										
1	partially closed										
2	open										
9	unknown										
194	store_closed_pop Show the field ONLY if: [store_closed_status]<>9	To which population does this policy apply?	dropdown, Required <table><tr><td>1</td><td>entire population</td></tr><tr><td>2</td><td>geographic subpopulation</td></tr><tr><td>3</td><td>other subpopulation</td></tr></table>	1	entire population	2	geographic subpopulation	3	other subpopulation		
1	entire population										
2	geographic subpopulation										
3	other subpopulation										
195	store_closed_req Show the field ONLY if: [store_closed_status]<>2	Is any aspect of this policy mandatory (versus recommended)?	dropdown, Required <table><tr><td>0</td><td>no</td></tr><tr><td>1</td><td>yes</td></tr><tr><td>9</td><td>unknown</td></tr></table>	0	no	1	yes	9	unknown		
0	no										
1	yes										
9	unknown										
196	store_closed_capacity Show the field ONLY if: [store_closed_status]=1	Are there policies in place that limit the number of people at retail stores (including limited hours)?	dropdown (autocomplete), Required <table><tr><td>1</td><td>Yes</td></tr><tr><td>0</td><td>No</td></tr><tr><td>9</td><td>Unknown</td></tr></table>	1	Yes	0	No	9	Unknown		
1	Yes										
0	No										
9	Unknown										
197	store_closed_ss Show the field ONLY if: [store_closed_status]=1 OR [store_closed_status]=2	Are there policies in place requiring symptom screening at retail stores?	dropdown (autocomplete), Required <table><tr><td>1</td><td>Yes</td></tr><tr><td>0</td><td>No</td></tr><tr><td>9</td><td>Unknown</td></tr></table>	1	Yes	0	No	9	Unknown		
1	Yes										
0	No										
9	Unknown										
198	store_closed_t Show the field ONLY if: [store_closed_status]<>9	Date of policy change	text (date_dmy, Min: 2019-12-30), Required								
199	store_closed_desc Show the field ONLY if: [store_closed_status]<>9	Details	notes								
200	store_closed_source Show the field ONLY if: [store_closed_status]<>9	Source document(s) <i>Make a pdf from the source document(s) and upload here. If multiple documents create a .zip file and upload the zipped directory.</i>	file, Required								
201	store_closed_url Show the field ONLY if: [store_closed_status]<>9	url	notes								
202	retail_store_closures_complete	Section Header: <i>Form Status</i> Complete?	dropdown <table><tr><td>0</td><td>Incomplete</td></tr><tr><td>1</td><td>Unverified</td></tr><tr><td>2</td><td>Complete</td></tr></table>	0	Incomplete	1	Unverified	2	Complete		
0	Incomplete										
1	Unverified										
2	Complete										

Instrument: **Public Transportation Closures** (public_transportation_closures)  Enabled as survey[^ Collapse](#)

203	public_transport_closed_status	<p>Section Header: <i>Public Transportation Closures</i></p> <p>Public transportation closures?</p>	<p>dropdown, Required</p> <table border="1"> <tr><td>0</td><td>closed</td></tr> <tr><td>1</td><td>partially closed</td></tr> <tr><td>2</td><td>open</td></tr> <tr><td>9</td><td>unknown</td></tr> </table> <p>Field Annotation: @HIDECHOICE='9'</p>	0	closed	1	partially closed	2	open	9	unknown
0	closed										
1	partially closed										
2	open										
9	unknown										
204	<p>public_transport_closed_pop</p> <p>Show the field ONLY if: [public_transport_closed_status]=1</p>	To which population does this policy apply?	<p>dropdown, Required</p> <table border="1"> <tr><td>1</td><td>entire population</td></tr> <tr><td>2</td><td>geographic subpopulation</td></tr> <tr><td>3</td><td>other subpopulation</td></tr> </table>	1	entire population	2	geographic subpopulation	3	other subpopulation		
1	entire population										
2	geographic subpopulation										
3	other subpopulation										
205	<p>public_transport_closed_req</p> <p>Show the field ONLY if: [public_transport_closed_status]<>2</p>	Is any aspect of this policy mandatory (versus recommended)?	<p>dropdown, Required</p> <table border="1"> <tr><td>0</td><td>no</td></tr> <tr><td>1</td><td>yes</td></tr> <tr><td>9</td><td>unknown</td></tr> </table>	0	no	1	yes	9	unknown		
0	no										
1	yes										
9	unknown										
206	<p>public_transport_closed_capacity</p> <p>Show the field ONLY if: [public_transport_closed_status]=1</p>	Are there policies in place that effectively limit the number of people using public transportation (this can include reduced hours, limits on number of people per vehicle, reductions in transport subsidies or increases in fares)?	<p>dropdown (autocomplete), Required</p> <table border="1"> <tr><td>1</td><td>Yes</td></tr> <tr><td>0</td><td>No</td></tr> <tr><td>9</td><td>Unknown</td></tr> </table>	1	Yes	0	No	9	Unknown		
1	Yes										
0	No										
9	Unknown										
207	<p>public_transport_closed_ss</p> <p>Show the field ONLY if: [public_transport_closed_status]=1 OR [public_transport_closed_status]=2</p>	Are there policies in place requiring symptom screening of passengers before/while using public transport?	<p>dropdown, Required</p> <table border="1"> <tr><td>1</td><td>Yes</td></tr> <tr><td>0</td><td>No</td></tr> <tr><td>9</td><td>Unknown</td></tr> </table>	1	Yes	0	No	9	Unknown		
1	Yes										
0	No										
9	Unknown										
208	<p>public_transport_closed_t</p> <p>Show the field ONLY if: [public_transport_closed_status]<>9</p>	Date of policy change	text (date_dmy, Min: 2019-12-30), Required								
209	<p>public_transport_closed_desc</p> <p>Show the field ONLY if: [public_transport_closed_status]<>9</p>	Details	notes								
210	<p>public_transport_closed_source</p> <p>Show the field ONLY if: [public_transport_closed_status]<>9</p>	<p>Source document(s)</p> <p><i>Make a pdf from the source document(s) and upload here. If multiple documents create a .zip file and upload the zipped directory.</i></p>	file, Required								
211	<p>public_transport_closed_url</p> <p>Show the field ONLY if: [public_transport_closed_status]<>9</p>	url	notes								
212	<p>public_transportation_closures_complete</p>	<p>Section Header: <i>Form Status</i></p> <p>Complete?</p>	<p>dropdown</p> <table border="1"> <tr><td>0</td><td>Incomplete</td></tr> <tr><td>1</td><td>Unverified</td></tr> <tr><td>2</td><td>Complete</td></tr> </table>	0	Incomplete	1	Unverified	2	Complete		
0	Incomplete										
1	Unverified										
2	Complete										
<p>Instrument: Public Space Closures (public_space_closures)  Enabled as survey ^ Collapse</p>											
213	public_space_closed_status	<p>Section Header: <i>Public Space Closures</i></p> <p>Public space closures</p>	<p>dropdown, Required</p> <table border="1"> <tr><td>0</td><td>closed</td></tr> <tr><td>1</td><td>partially closed</td></tr> <tr><td>2</td><td>open</td></tr> <tr><td>9</td><td>unknown</td></tr> </table> <p>Field Annotation: @HIDECHOICE='9'</p>	0	closed	1	partially closed	2	open	9	unknown
0	closed										
1	partially closed										
2	open										
9	unknown										
214	<p>public_space_closed_pop</p> <p>Show the field ONLY if: [public_transport_closed_status]<>9</p>	To which population does this policy apply?	<p>dropdown, Required</p> <table border="1"> <tr><td>1</td><td>entire population</td></tr> <tr><td>2</td><td>geographic subpopulation</td></tr> <tr><td>3</td><td>other subpopulation</td></tr> </table>	1	entire population	2	geographic subpopulation	3	other subpopulation		
1	entire population										
2	geographic subpopulation										
3	other subpopulation										

215	public_space_closed_req	Is any aspect of this policy mandatory (versus recommended)?	dropdown, Required 0 no 1 yes 9 unknown
216	public_space_closed_capacity Show the field ONLY if: [public_space_closed_status]=1	Are there policies in place that limit the number of people in public spaces (this can include limited hours, restrictions on number of people)?	dropdown (autocomplete), Required 1 Yes 0 No 9 Unknown
217	public_space_closed_t Show the field ONLY if: [public_transport_closed_status]<>9	Date of policy change	text (date_dmy, Min: 2019-12-30), Required
218	public_space_closed_desc	Details	notes
219	public_space_closed_source Show the field ONLY if: [public_transport_closed_status]<>9	Source document(s) <i>Make a pdf from the source document(s) and upload here. If multiple documents create a .zip file and upload the zipped directory.</i>	file, Required
220	public_space_closed_url Show the field ONLY if: [public_transport_closed_status]<>9	url	notes
221	public_space_closures_complete	Section Header: <i>Form Status</i> Complete?	dropdown 0 Incomplete 1 Unverified 2 Complete

Instrument: **Limiting Gatherings** (limiting_gatherings)  Enabled as survey[^ Collapse](#)

222	social_group_limits_status	Section Header: <i>Limiting Gatherings</i> Limits on size of social gatherings	dropdown, Required 0 no 1 recommended 2 required 9 unknown Field Annotation: @HIDECHOICE='9'
223	social_group_limits_pop Show the field ONLY if: [social_group_limits_status]<>9	To which population does this policy apply?	dropdown, Required 1 entire population 2 geographic subpopulation 3 other subpopulation
224	social_group_limits_size Show the field ONLY if: ([social_group_limits_status]<>9 OR [social_group_limits_status]<>0)	Gathering size limit (number)	text (integer)
225	social_group_limits_t Show the field ONLY if: [social_group_limits_status]<>9	Date of policy change	text (date_dmy, Min: 2019-12-30), Required
226	social_group_limits_desc	Details	notes
227	social_group_limits_source Show the field ONLY if: [social_group_limits_status]<>9	Source document(s) <i>Make a pdf from the source document(s) and upload here. If multiple documents create a .zip file and upload the zipped directory.</i>	file, Required
228	social_group_limits_url Show the field ONLY if: [social_group_limits_status]<>9	url	notes
229	limiting_gatherings_complete	Section Header: <i>Form Status</i> Complete?	dropdown 0 Incomplete 1 Unverified 2 Complete

Instrument: **Contact Tracing** (contact_tracing)  Enabled as survey[^ Collapse](#)

230	contact_tracing_status	<div>Section Header: <i>Contact Tracing</i></div> <div>What is the policy on contact tracing the contacts of confirmed cases?</div>	<div>dropdown, Required</div> <table><tr><td>0</td><td>no contact tracing</td></tr><tr><td>1</td><td>complete contact tracing</td></tr><tr><td>2</td><td>partial contact tracing</td></tr><tr><td>9</td><td>unknown</td></tr></table> <div>Field Annotation: @HIDECHOICE='9'</div>	0	no contact tracing	1	complete contact tracing	2	partial contact tracing	9	unknown
0	no contact tracing										
1	complete contact tracing										
2	partial contact tracing										
9	unknown										
231	contact_tracing_t <div>Show the field ONLY if: [contact_tracing_status] <> 9</div>	Date of policy change	text (date_dmy, Min: 2019-12-30), Required								
232	contact_tracing_desc <div>Show the field ONLY if: [contact_tracing_status] <> 9</div>	Details	notes								
233	contact_tracing_source <div>Show the field ONLY if: [contact_tracing_status] <> 9</div>	<div>Source document(s)</div> <div><i>Make a pdf from the source document(s) and upload here. If multiple documents create a .zip file and upload the zipped directory.</i></div>	file, Required								
234	contact_tracing_url <div>Show the field ONLY if: [contact_tracing_status] <> 9</div>	url	notes								
235	contact_tracing_complete	<div>Section Header: <i>Form Status</i></div> <div>Complete?</div>	<div>dropdown</div> <table><tr><td>0</td><td>Incomplete</td></tr><tr><td>1</td><td>Unverified</td></tr><tr><td>2</td><td>Complete</td></tr></table>	0	Incomplete	1	Unverified	2	Complete		
0	Incomplete										
1	Unverified										
2	Complete										

Instrument: **Testing Symptomatic Individuals** (testing_symptomatic_individuals)

Enabled as survey

[^ Collapse](#)


236	testing_symp_status	Section Header: <i>Testing Symptomatic Individuals</i> Which symptomatic individuals are eligible for testing?	dropdown, Required <table><tr><td>1</td><td>none</td></tr><tr><td>2</td><td>some</td></tr><tr><td>3</td><td>all</td></tr><tr><td>9</td><td>unknown</td></tr></table> Field Annotation: @HIDECHOICE='9'	1	none	2	some	3	all	9	unknown																
1	none																										
2	some																										
3	all																										
9	unknown																										
237	testing_symp_elg Show the field ONLY if: [testing_symp_status]=2	Check current eligibilty criteria for testing <i>please provide exact criteria in details section below</i>	checkbox, Required <table><tr><td>1</td><td>testing_symp_elg__1</td><td>age</td></tr><tr><td>2</td><td>testing_symp_elg__2</td><td>symptom severity</td></tr><tr><td>3</td><td>testing_symp_elg__3</td><td>comorbidity</td></tr><tr><td>4</td><td>testing_symp_elg__4</td><td>hospitalization</td></tr><tr><td>5</td><td>testing_symp_elg__5</td><td>travel history</td></tr><tr><td>6</td><td>testing_symp_elg__6</td><td>contact with case</td></tr><tr><td>7</td><td>testing_symp_elg__7</td><td>other potential exposure</td></tr><tr><td>8</td><td>testing_symp_elg__8</td><td>other</td></tr></table>	1	testing_symp_elg__1	age	2	testing_symp_elg__2	symptom severity	3	testing_symp_elg__3	comorbidity	4	testing_symp_elg__4	hospitalization	5	testing_symp_elg__5	travel history	6	testing_symp_elg__6	contact with case	7	testing_symp_elg__7	other potential exposure	8	testing_symp_elg__8	other
1	testing_symp_elg__1	age																									
2	testing_symp_elg__2	symptom severity																									
3	testing_symp_elg__3	comorbidity																									
4	testing_symp_elg__4	hospitalization																									
5	testing_symp_elg__5	travel history																									
6	testing_symp_elg__6	contact with case																									
7	testing_symp_elg__7	other potential exposure																									
8	testing_symp_elg__8	other																									
238	testing_symp_t Show the field ONLY if: [testing_symp_status]<>9	Date of policy change	text (date_dmy, Min: 2019-12-30), Required																								
239	testing_symp_desc Show the field ONLY if: [testing_symp_status]<>9	Details	notes																								
240	testing_symp_source Show the field ONLY if: [testing_symp_status]<>9	Source document(s) <i>Make a pdf from the source document(s) and upload here. If multiple documents create a .zip file and upload the zipped directory.</i>	file, Required																								
241	testing_symp_url Show the field ONLY if: [testing_symp_status]<>9	url	notes																								
242	testing_symptomatic_individuals_complete	Section Header: <i>Form Status</i> Complete?	dropdown <table><tr><td>0</td><td>Incomplete</td></tr><tr><td>1</td><td>Unverified</td></tr><tr><td>2</td><td>Complete</td></tr></table>	0	Incomplete	1	Unverified	2	Complete																		
0	Incomplete																										
1	Unverified																										
2	Complete																										

Instrument: **Testing Asymptomatic Individuals** (testing_asymptomatic_individuals)




Enabled as survey


[^ Collapse](#)

	243	testing_asymp_status	Section Header: <i>Testing Asymptomatic Individuals</i> Which asymptomatic individuals are eligible for testing?	dropdown, Required <table><tr><td>1</td><td>none</td></tr><tr><td>2</td><td>some</td></tr><tr><td>3</td><td>all</td></tr><tr><td>9</td><td>unknown</td></tr></table> Field Annotation: @HIDECHOICE='9'	1	none	2	some	3	all	9	unknown										
1	none																					
2	some																					
3	all																					
9	unknown																					
	244	testing_asymp_elg Show the field ONLY if: [testing_asymp_status]=2	Check current eligibilty critieria for testing <i>please provide exact criteria in details section below</i>	checkbox, Required <table><tr><td>1</td><td>testing_asymp_elg__1</td><td>age</td></tr><tr><td>2</td><td>testing_asymp_elg__2</td><td>travel history</td></tr><tr><td>3</td><td>testing_asymp_elg__3</td><td>comorbidities</td></tr><tr><td>4</td><td>testing_asymp_elg__4</td><td>contact with case</td></tr><tr><td>5</td><td>testing_asymp_elg__5</td><td>other potential exposure</td></tr><tr><td>6</td><td>testing_asymp_elg__6</td><td>other</td></tr></table>	1	testing_asymp_elg__1	age	2	testing_asymp_elg__2	travel history	3	testing_asymp_elg__3	comorbidities	4	testing_asymp_elg__4	contact with case	5	testing_asymp_elg__5	other potential exposure	6	testing_asymp_elg__6	other
1	testing_asymp_elg__1	age																				
2	testing_asymp_elg__2	travel history																				
3	testing_asymp_elg__3	comorbidities																				
4	testing_asymp_elg__4	contact with case																				
5	testing_asymp_elg__5	other potential exposure																				
6	testing_asymp_elg__6	other																				
	245	testing_asymp_t Show the field ONLY if: [testing_asymp_status]<>9	Date of policy change	text (date_dmy, Min: 2019-12-30), Required																		
	246	testing_asymp_desc Show the field ONLY if: [testing_asymp_status]<>9	Details	notes																		
	247	testing_asymp_source Show the field ONLY if: [testing_asymp_status]<>9	Source document(s) <i>Make a pdf from the source document(s) and upload here. If multiple documents create a .zip file and upload the zipped directory.</i>	file, Required																		
	248	testing_asymp_url Show the field ONLY if: [testing_asymp_status]<>9	url	notes																		
	249	testing_asymptomatic_individuals_complete	Section Header: <i>Form Status</i> Complete?	dropdown <table><tr><td>0</td><td>Incomplete</td></tr><tr><td>1</td><td>Unverified</td></tr><tr><td>2</td><td>Complete</td></tr></table>	0	Incomplete	1	Unverified	2	Complete												
0	Incomplete																					
1	Unverified																					
2	Complete																					

Instrument: **Universal Face Mask Policies** (universal_face_mask_policies)  Enabled as survey[^ Collapse](#)

250	mask_status	Section Header: <i>Mandated Mask Use</i> What is the current policy recommending or requiring the use of face masks in non-symptomatic individuals?	dropdown, Required <table><tr><td>1</td><td>none</td></tr><tr><td>2</td><td>recommended</td></tr><tr><td>3</td><td>required</td></tr><tr><td>9</td><td>unknown</td></tr></table> Field Annotation: @HIDECHOICE='9'	1	none	2	recommended	3	required	9	unknown
1	none										
2	recommended										
3	required										
9	unknown										
251	mask_pop Show the field ONLY if: [mask_status]=2 OR [mask_status]=3	To which population does this policy apply?	dropdown, Required <table><tr><td>1</td><td>entire population</td></tr><tr><td>2</td><td>geographic subpopulation</td></tr><tr><td>3</td><td>demographic subpopulation</td></tr><tr><td>4</td><td>other subpopulation</td></tr></table>	1	entire population	2	geographic subpopulation	3	demographic subpopulation	4	other subpopulation
1	entire population										
2	geographic subpopulation										
3	demographic subpopulation										
4	other subpopulation										
252	mask_t Show the field ONLY if: [mask_status]<>9	Date of policy change	text (date_dmy, Min: 2019-12-30), Required								
253	mask_desc	Details	notes								
254	mask_source Show the field ONLY if: [mask_status]<>9	Source document(s) <i>Make a pdf from the source document(s) and upload here. If multiple documents create a .zip file and upload the zipped directory.</i>	file, Required								
255	mask_url Show the field ONLY if: [mask_status]<>9	url	notes								
256	universal_face_mask_policies_complete	Section Header: <i>Form Status</i> Complete?	dropdown <table><tr><td>0</td><td>Incomplete</td></tr><tr><td>1</td><td>Unverified</td></tr><tr><td>2</td><td>Complete</td></tr></table>	0	Incomplete	1	Unverified	2	Complete		
0	Incomplete										
1	Unverified										
2	Complete										

Instrument: Military and Police Deployment (military_and_police_deployment) 				^ Collapse						
257	enforcement_deployed_status	Section Header: <i>Military and Police Deployment</i> Deployment of military and/or police to enforce COVID-19 related rules/restrictions	dropdown, Required <table border="1"> <tr><td>0</td><td>no</td></tr> <tr><td>1</td><td>yes</td></tr> <tr><td>9</td><td>unknown</td></tr> </table> Field Annotation: @HIDECHOICE='9'	0	no	1	yes	9	unknown	
0	no									
1	yes									
9	unknown									
258	enforcement_deployed_t Show the field ONLY if: [enforcement_deployed_status]<>9	Date of policy change	text (date_dmy, Min: 2019-12-30), Required							
259	enforcement_deployed_desc	Details	notes							
260	enforcement_deployed_source Show the field ONLY if: [enforcement_deployed_status]<>9	Source document(s) <i>Make a pdf from the source document(s) and upload here. If multiple documents create a .zip file and upload the zipped directory.</i>	file, Required							
261	enforcement_deployed_url Show the field ONLY if: [enforcement_deployed_status]<>9	url	notes							
262	military_and_police_deployment_complete Show the field ONLY if: [enforcement_deployed_status]<>9	Section Header: <i>Form Status</i> Complete?	dropdown <table border="1"> <tr><td>0</td><td>Incomplete</td></tr> <tr><td>1</td><td>Unverified</td></tr> <tr><td>2</td><td>Complete</td></tr> </table>	0	Incomplete	1	Unverified	2	Complete	
0	Incomplete									
1	Unverified									
2	Complete									
Instrument: State of Emergency (state_of_emergency) 				^ Collapse						
263	state_of_emergency_status	Section Header: <i>State of Emergency</i> State of emergency declared by authorities? <i>a legal definition with additional legal powers granted to governments</i>	dropdown, Required <table border="1"> <tr><td>0</td><td>no</td></tr> <tr><td>1</td><td>yes</td></tr> <tr><td>9</td><td>unknown</td></tr> </table> Field Annotation: @HIDECHOICE='9'	0	no	1	yes	9	unknown	
0	no									
1	yes									
9	unknown									
264	state_of_emergency_t Show the field ONLY if: [state_of_emergency_status] <>9	Date of policy change	text (date_dmy, Min: 2019-12-30), Required							
265	state_of_emergency_desc	Details	notes							
266	state_of_emergency_source Show the field ONLY if: [state_of_emergency_status] <>9	Source document(s) <i>Make a pdf from the source document(s) and upload here. If multiple documents create a .zip file and upload the zipped directory.</i>	file, Required							
267	state_of_emergency_url Show the field ONLY if: [state_of_emergency_status] <>9	url	notes							
268	state_of_emergency_complete	Section Header: <i>Form Status</i> Complete?	dropdown <table border="1"> <tr><td>0</td><td>Incomplete</td></tr> <tr><td>1</td><td>Unverified</td></tr> <tr><td>2</td><td>Complete</td></tr> </table>	0	Incomplete	1	Unverified	2	Complete	
0	Incomplete									
1	Unverified									
2	Complete									
Instrument: Other Interventions (other_interventions) 				^ Collapse						
269	other_intervention_desc	Add a description of this 'other' intervention:	notes							
270	other_intervention_event	How has this policy intervention changed?	dropdown <table border="1"> <tr><td>1</td><td>intervention started</td></tr> <tr><td>2</td><td>intervention changed</td></tr> <tr><td>3</td><td>intervention stopped</td></tr> </table>	1	intervention started	2	intervention changed	3	intervention stopped	
1	intervention started									
2	intervention changed									
3	intervention stopped									
271	other_intervention_t	When did this change occur?	text (date_ymd)							
272	other_intervention_source	Source document	file							
273	other_intervention_url	url for source(s)	notes							
274	other_intervention_add	Would you like to update for another 'other' intervention?	yesno <table border="1"> <tr><td>1</td><td>Yes</td></tr> <tr><td>0</td><td>No</td></tr> </table>	1	Yes	0	No			
1	Yes									
0	No									

275	other_intervention_2_desc Show the field ONLY if: [other_intervention_add]=1	Add a description of this 'other' intervention:	notes									
276	other_intervention_2_event Show the field ONLY if: [other_intervention_add]=1	How has this policy intervention changed?	dropdown <table border="1"> <tr><td>1</td><td>intervention started</td></tr> <tr><td>2</td><td>intervention changed</td></tr> <tr><td>3</td><td>intervention stopped</td></tr> </table>	1	intervention started	2	intervention changed	3	intervention stopped			
1	intervention started											
2	intervention changed											
3	intervention stopped											
277	other_intervention_2_t Show the field ONLY if: [other_intervention_add]=1	When did this change occur?	text (date_ymd)									
278	other_intervention_2_source Show the field ONLY if: [other_intervention_add]=1	Source document	file									
279	other_intervention_2_url Show the field ONLY if: [other_intervention_add]=1	url for source(s)	notes									
280	other_intervention_add_2 Show the field ONLY if: [other_intervention_add]=1	Would you like to update for another 'other' intervention?	yesno <table border="1"> <tr><td>1</td><td>Yes</td></tr> <tr><td>0</td><td>No</td></tr> </table>	1	Yes	0	No					
1	Yes											
0	No											
281	other_intervention_3_desc Show the field ONLY if: [other_intervention_add_2]=1	Add a description of this 'other' intervention:	notes									
282	other_intervention_3_event Show the field ONLY if: [other_intervention_add_2]=1	How has this policy intervention changed?	dropdown <table border="1"> <tr><td>1</td><td>intervention started</td></tr> <tr><td>2</td><td>intervention changed</td></tr> <tr><td>3</td><td>intervention stopped</td></tr> </table>	1	intervention started	2	intervention changed	3	intervention stopped			
1	intervention started											
2	intervention changed											
3	intervention stopped											
283	other_intervention_3_t Show the field ONLY if: [other_intervention_add_2]=1	When did this change occur?	text (date_ymd)									
284	other_intervention_3_source Show the field ONLY if: [other_intervention_add_2]=1	Source document	file									
285	other_intervention_3_url Show the field ONLY if: [other_intervention_add_2]=1	url for source(s)	notes									
286	other_interventions_complete	Section Header: <i>Form Status</i> Complete?	dropdown <table border="1"> <tr><td>0</td><td>Incomplete</td></tr> <tr><td>1</td><td>Unverified</td></tr> <tr><td>2</td><td>Complete</td></tr> </table>	0	Incomplete	1	Unverified	2	Complete			
0	Incomplete											
1	Unverified											
2	Complete											
Instrument: OPTIONAL Mobile Phone Interventions (optional_mobile_phone_interventions)  Enabled as survey ^ Collapse												
287	mobile_phone_law_status	Have privacy or telecommunication laws (related to COVID-19) been changed since the last update?	yesno <table border="1"> <tr><td>1</td><td>Yes</td></tr> <tr><td>0</td><td>No</td></tr> </table>	1	Yes	0	No					
1	Yes											
0	No											
288	mobile_phone_law_t Show the field ONLY if: [mobile_phone_law_status]=1	Date of policy change (privacy and telecommunications law)	text (date_dmy, Min: 2019-12-30)									
289	mobile_phone_use_status	Were any of the following policies surrounding phones changed?	checkbox <table border="1"> <tr> <td>1</td> <td>mobile_phone_use_status__1</td> <td>use of mobile phones to disseminate information/recommendati</td> </tr> <tr> <td>2</td> <td>mobile_phone_use_status__2</td> <td>use of mobile device geolocation data to identify contacts</td> </tr> <tr> <td>3</td> <td>mobile_phone_use_status__3</td> <td>use of mobile device geolocation data to enforce isolation/quarantine</td> </tr> </table>	1	mobile_phone_use_status__1	use of mobile phones to disseminate information/recommendati	2	mobile_phone_use_status__2	use of mobile device geolocation data to identify contacts	3	mobile_phone_use_status__3	use of mobile device geolocation data to enforce isolation/quarantine
1	mobile_phone_use_status__1	use of mobile phones to disseminate information/recommendati										
2	mobile_phone_use_status__2	use of mobile device geolocation data to identify contacts										
3	mobile_phone_use_status__3	use of mobile device geolocation data to enforce isolation/quarantine										

	290	mobile_phone_dissem_t Show the field ONLY if: [mobile_phone_use_status(1)]=1	Date of policy change (disseminate information)	text (date_dmy, Min: 2019-12-30)						
	291	mobile_dissem_pop Show the field ONLY if: [mobile_phone_use_status(1)]=1	To which population does this apply (disseminate information)?	dropdown <table><tr><td>1</td><td>entire population</td></tr><tr><td>2</td><td>geographic subpopulation</td></tr><tr><td>3</td><td>other subpopulation</td></tr></table>	1	entire population	2	geographic subpopulation	3	other subpopulation
1	entire population									
2	geographic subpopulation									
3	other subpopulation									
	292	mobile_phone_contact_t Show the field ONLY if: [mobile_phone_use_status(2)]=1	Date of policy change (geolocate contacts)	text (date_dmy, Min: 2019-12-30)						
	293	mobile_dissem_contact Show the field ONLY if: [mobile_phone_use_status(2)]=1	To which population does this apply (geolocate contacts)?	dropdown <table><tr><td>1</td><td>entire population</td></tr><tr><td>2</td><td>geographic subpopulation</td></tr><tr><td>3</td><td>other subpopulation</td></tr></table>	1	entire population	2	geographic subpopulation	3	other subpopulation
1	entire population									
2	geographic subpopulation									
3	other subpopulation									
	294	mobile_phone_iso_t Show the field ONLY if: [mobile_phone_use_status(3)]=1	Date of policy change (enforce isolation)	text (date_dmy, Min: 2019-12-30)						
	295	mobile_dissem_iso Show the field ONLY if: [mobile_phone_use_status(3)]=1	To which population does this apply (enforce isolation)?	dropdown <table><tr><td>1</td><td>entire population</td></tr><tr><td>2</td><td>geographic subpopulation</td></tr><tr><td>3</td><td>other subpopulation</td></tr></table>	1	entire population	2	geographic subpopulation	3	other subpopulation
1	entire population									
2	geographic subpopulation									
3	other subpopulation									
	296	mobile_phone_desc	Details	notes						
	297	mobile_phone_source	Source document(s) <i>Make a pdf from the source document(s) and upload here. If multiple documents create a .zip file and upload the zipped directory.</i>	file						
	298	mobile_phone_url	url	notes						
	299	optional_mobile_phone_interventions_complete	Section Header: <i>Form Status</i> Complete?	dropdown <table><tr><td>0</td><td>Incomplete</td></tr><tr><td>1</td><td>Unverified</td></tr><tr><td>2</td><td>Complete</td></tr></table>	0	Incomplete	1	Unverified	2	Complete
0	Incomplete									
1	Unverified									
2	Complete									

Instrument: **OPTIONAL Behavior Change Interventions** (optional_behavior_change_interventions)

Enabled as survey

[^ Collapse](#)

	300	behave_change_type_status	Were any of the following policies surrounding behavior change campaigns changed?	<table><tr><td colspan="3">checkbox</td></tr><tr><td>1</td><td>behave_change_type_status__1</td><td>General public awareness campaigns</td></tr><tr><td>2</td><td>behave_change_type_status__2</td><td>Handwashing communications</td></tr><tr><td>3</td><td>behave_change_type_status__3</td><td>Social distancing communications</td></tr></table>	checkbox			1	behave_change_type_status__1	General public awareness campaigns	2	behave_change_type_status__2	Handwashing communications	3	behave_change_type_status__3	Social distancing communications
checkbox																
1	behave_change_type_status__1	General public awareness campaigns														
2	behave_change_type_status__2	Handwashing communications														
3	behave_change_type_status__3	Social distancing communications														
	301	behave_change_general_t Show the field ONLY if: [behave_change_type_status(1)]=1	Date of policy change (general campaign)	text (date_dmy, Min: 2019-12-30)												
	302	behave_change_handw_t Show the field ONLY if: [behave_change_type_status(2)]=1	Date of policy change (handwashing communications)	text (date_dmy, Min: 2019-12-30)												
	303	behave_change_sociald_t Show the field ONLY if: [behave_change_type_status(3)]=1	Date of policy change (social distancing)	text (date_dmy, Min: 2019-12-30)												
	304	behavior_change_desc	Details	notes												
	305	behavior_change_source	Source document(s) <i>Make a pdf from the source document(s) and upload here. If multiple documents create a .zip file and upload the zipped directory.</i>	file												
	306	behavior_change_url	url	notes												

307	optional_behavior_change_interventions_complete	Section Header: <i>Form Status</i> Complete?	dropdown <table border="1"> <tr><td>0</td><td>Incomplete</td></tr> <tr><td>1</td><td>Unverified</td></tr> <tr><td>2</td><td>Complete</td></tr> </table>	0	Incomplete	1	Unverified	2	Complete															
0	Incomplete																							
1	Unverified																							
2	Complete																							
Instrument: OPTIONAL Public Funding of Research (optional_public_funding_of_research) Enabled as survey ^ Collapse																								
308	fund_research_type_status	Have there been any changes in investment of public funds for these particular research areas ?	checkbox <table border="1"> <tr><td>1</td><td>fund_research_type_status__1</td><td>Treatment development</td></tr> <tr><td>2</td><td>fund_research_type_status__2</td><td>Vaccine development</td></tr> <tr><td>3</td><td>fund_research_type_status__3</td><td>Public health strategies research</td></tr> <tr><td>4</td><td>fund_research_type_status__4</td><td>Clinical studies</td></tr> <tr><td>5</td><td>fund_research_type_status__5</td><td>Economic and social studies research</td></tr> <tr><td>6</td><td>fund_research_type_status__6</td><td>Natural history studies</td></tr> <tr><td>7</td><td>fund_research_type_status__7</td><td>Serological surveys</td></tr> </table>	1	fund_research_type_status__1	Treatment development	2	fund_research_type_status__2	Vaccine development	3	fund_research_type_status__3	Public health strategies research	4	fund_research_type_status__4	Clinical studies	5	fund_research_type_status__5	Economic and social studies research	6	fund_research_type_status__6	Natural history studies	7	fund_research_type_status__7	Serological surveys
1	fund_research_type_status__1	Treatment development																						
2	fund_research_type_status__2	Vaccine development																						
3	fund_research_type_status__3	Public health strategies research																						
4	fund_research_type_status__4	Clinical studies																						
5	fund_research_type_status__5	Economic and social studies research																						
6	fund_research_type_status__6	Natural history studies																						
7	fund_research_type_status__7	Serological surveys																						
309	fund_research_trt_t Show the field ONLY if: [fund_research_type_status(1)]=1	Date of policy change (Treatment development)	text (date_dmy, Min: 2019-12-30)																					
310	fund_research_vaccine_t Show the field ONLY if: [fund_research_type_status(2)]=1	Date of policy change (Vaccine development)	text (date_dmy, Min: 2019-12-30)																					
311	fund_research_pubhlth_t Show the field ONLY if: [fund_research_type_status(3)]=1	Date of policy change (Public health strategies)	text (date_dmy, Min: 2019-12-30)																					
312	fund_research_clinical_t Show the field ONLY if: [fund_research_type_status(4)]=1	Date of policy change (Clinical studies)	text (date_dmy, Min: 2019-12-30)																					
313	fund_research_econ_t Show the field ONLY if: [fund_research_type_status(5)]=1	Date of policy change (Economic and social studies)	text (date_dmy, Min: 2019-12-30)																					
314	fund_research_natural_t Show the field ONLY if: [fund_research_type_status(6)]=1	Date of policy change (Natural history studies)	text (date_dmy, Min: 2019-12-30)																					
315	fund_research_econ_t_3 Show the field ONLY if: [fund_research_type_status(7)]=1	Date of policy change (Serological surveys)	text (date_dmy, Min: 2019-12-30)																					
316	fund_research_desc	Details	notes																					
317	fund_research_source	Source document(s) <i>Make a pdf from the source document(s) and upload here. If multiple documents create a .zip file and upload the zipped directory.</i>	file																					
318	fund_research_url	url	notes																					
319	optional_public_funding_of_research_complete	Section Header: <i>Form Status</i> Complete?	dropdown <table border="1"> <tr><td>0</td><td>Incomplete</td></tr> <tr><td>1</td><td>Unverified</td></tr> <tr><td>2</td><td>Complete</td></tr> </table>	0	Incomplete	1	Unverified	2	Complete															
0	Incomplete																							
1	Unverified																							
2	Complete																							
Instrument: OPTIONAL Economic & Social Safety Net Measures (optional_economic_social_safety_net_measures) Enabled as survey ^ Collapse																								

320	econ_social_type_status	Have there be any changes to policy surrounding the following measures?	checkbox <table border="1"> <tr> <td>1</td> <td>econ_social_type_status__1</td> <td>Monetary policy (interest rate reductions)</td> </tr> <tr> <td>2</td> <td>econ_social_type_status__2</td> <td>Trade restrictions or controls</td> </tr> <tr> <td>3</td> <td>econ_social_type_status__3</td> <td>Economic stimulus (new loans, subsidies, business bailout)</td> </tr> <tr> <td>4</td> <td>econ_social_type_status__4</td> <td>Economic safety net (cash payments, food supplies, housing)</td> </tr> <tr> <td>5</td> <td>econ_social_type_status__5</td> <td>Appropriation of public property for the response</td> </tr> <tr> <td>6</td> <td>econ_social_type_status__6</td> <td>Appropriation of private property for the response</td> </tr> <tr> <td>7</td> <td>econ_social_type_status__7</td> <td>Redeployment of public assets for manufacturing or logistics</td> </tr> <tr> <td>8</td> <td>econ_social_type_status__8</td> <td>Redeployment of private assets for manufacturing or logistics</td> </tr> </table>	1	econ_social_type_status__1	Monetary policy (interest rate reductions)	2	econ_social_type_status__2	Trade restrictions or controls	3	econ_social_type_status__3	Economic stimulus (new loans, subsidies, business bailout)	4	econ_social_type_status__4	Economic safety net (cash payments, food supplies, housing)	5	econ_social_type_status__5	Appropriation of public property for the response	6	econ_social_type_status__6	Appropriation of private property for the response	7	econ_social_type_status__7	Redeployment of public assets for manufacturing or logistics	8	econ_social_type_status__8	Redeployment of private assets for manufacturing or logistics
1	econ_social_type_status__1	Monetary policy (interest rate reductions)																									
2	econ_social_type_status__2	Trade restrictions or controls																									
3	econ_social_type_status__3	Economic stimulus (new loans, subsidies, business bailout)																									
4	econ_social_type_status__4	Economic safety net (cash payments, food supplies, housing)																									
5	econ_social_type_status__5	Appropriation of public property for the response																									
6	econ_social_type_status__6	Appropriation of private property for the response																									
7	econ_social_type_status__7	Redeployment of public assets for manufacturing or logistics																									
8	econ_social_type_status__8	Redeployment of private assets for manufacturing or logistics																									
321	econ_social_monetary_t Show the field ONLY if: [econ_social_type_status(1)]=1	Date of policy change (Monetary Policy)	text (date_dmy, Min: 2019-12-30)																								
322	econ_social_trade_t Show the field ONLY if: [econ_social_type_status(2)]=1	Date of policy change (Trade restrictions)	text (date_dmy, Min: 2019-12-30)																								
323	econ_social_stimulus_t Show the field ONLY if: [econ_social_type_status(3)]=1	Date of policy change (Economic stimulus)	text (date_dmy, Min: 2019-12-30)																								
324	econ_social_safetynet_t Show the field ONLY if: [econ_social_type_status(4)]=1	Date of policy change (Economic safety net)	text (date_dmy, Min: 2019-12-30)																								
325	econ_social_pubprop_t Show the field ONLY if: [econ_social_type_status(5)]=1	Date of policy change (Appropriate public property)	text (date_dmy, Min: 2019-12-30)																								
326	econ_social_privprop_t Show the field ONLY if: [econ_social_type_status(6)]=1	Date of policy change (Appropriate private property)	text (date_dmy, Min: 2019-12-30)																								
327	econ_social_pubasset_t Show the field ONLY if: [econ_social_type_status(7)]=1	Date of policy change (Redeploy public assets)	text (date_dmy, Min: 2019-12-30)																								
328	econ_social_privasset_t Show the field ONLY if: [econ_social_type_status(8)]=1	Date of policy change (Redeploy private assets)	text (date_dmy, Min: 2019-12-30)																								
329	econ_social_desc	Details	notes																								
330	econ_social_source	Source document(s) <i>Make a pdf from the source document(s) and upload here. If multiple documents create a .zip file and upload the zipped directory.</i>	file																								
331	econ_social_url	url	notes																								
332	optional_economic_social_safety_net_measures_complete	Section Header: <i>Form Status</i> Complete?	dropdown <table border="1"> <tr> <td>0</td> <td>Incomplete</td> </tr> <tr> <td>1</td> <td>Unverified</td> </tr> <tr> <td>2</td> <td>Complete</td> </tr> </table>	0	Incomplete	1	Unverified	2	Complete																		
0	Incomplete																										
1	Unverified																										
2	Complete																										