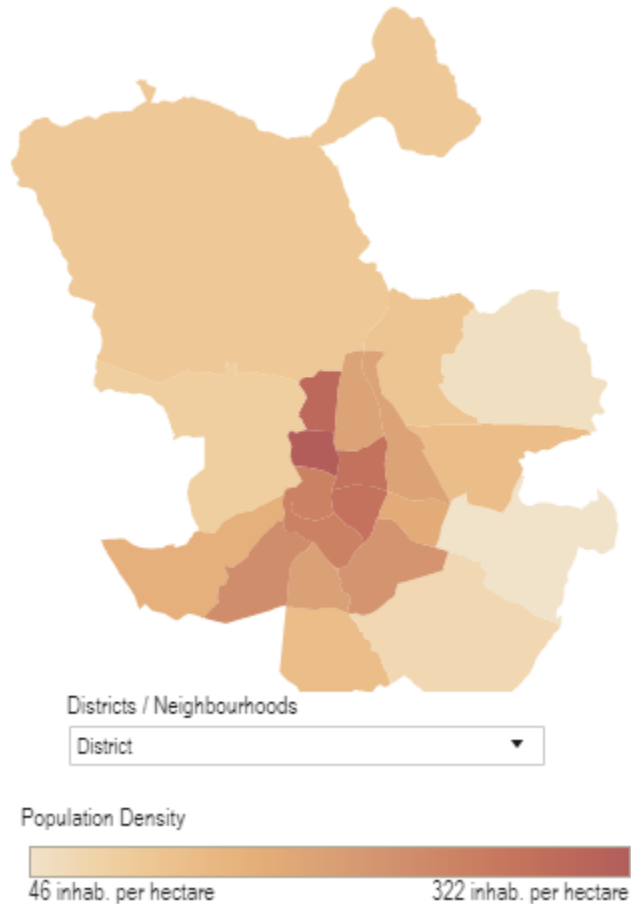



City Map

Districts of Madrid, coloured by population density.



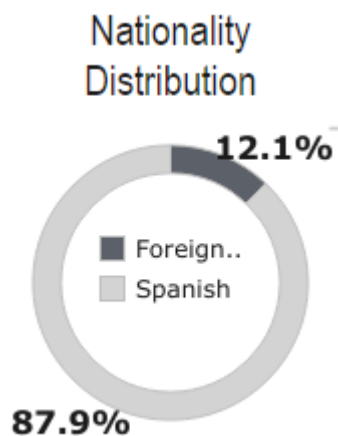
District of Chamberi has the highest population density. It has 322 inhab. Per hectare. This is acceptable for me because according to the map above, it is located in the center of Madrid or, it is located in the center areas of Madrid. Usually, the center areas in such a famous city has highest population density because of public and private facilities available there. Also, it has the mostly same distance to reach other locations within the city.

I found its density population information by choosing district option to navigate within the map. Then I clicked on each district to find the highest because of the colorful line bellow the map.



More than the quarter of foreign population in Madrid are of Latin American origins. 40% of the foreign population by origin is for Latin American origins.

I found this explanation by take a look for right graph which is about the foreign population by origin. 40% simply it is over the quarter of 100%.



Foreign nationalities in Madrid is less than a quarter of the total of the nationalities there. It is only 12.1%. So, Spanish have the highest present in Madrid according to the above information.

I found this information by looking to the distribution above.