












| | | |
|--------------------------|---|-----------------------------|
| glas-fir Land Use Order |  | Park Provincial |
| nservancy |  | Park Recreation |
| C Conservation |  | Park Regional |
| PTEP |  | Park Submerged Federal |
| |  | Private |
| NORTH SALT SPRING ISLAND |  | Provincial Protected Area |
| eserve |  | Public |
| ve |  | Public-limited |
| T SPRING, COWICHAN |  | Rock Fish Conservation Area |
| nity |  | SOUTH SALT SPRING, COWICHAN |
| |  | Watershed Protection |