









Legend

- | | | | |
|---|--|--|---|
|  Ward boundary |  Small settlement inside targeted ward |  Hamlets inside targeted ward |  Health Facility |
|  Built-up area |  Small settlement outside targeted ward |  Hamlet outside targeted ward |  Hamlet area |

0 0.3 0.6 Kilometers
1 centimeter equals 130 meters



This special use-map was produced to support Nigerian Polio Immunization Programme field operation planning. It was designed specifically for vaccination team assignment planning and is not intended to be a topographic map. The content was compiled from commercial satellite sources and includes settlement names and points of interest from field data collection. Boundaries and Names are for reference purposes and should not be considered authoritative. Production date: 10/21/2013