















## Danger warning signs

### Schedule I 1. Danger Warning Signs








All dimensions are in millimetres

<i>Sign No.</i>	<i>Name of Sign</i>	<i>Sign</i>	<i>Description</i>
DWS-01	Left Bend Ahead		A place on a road ahead where there is a sharp bend to the left.
DWS-02	Right Bend Ahead		A place on a road ahead where there is a sharp bend to the right.
DWS-03	Double Bend to Left Ahead		A place ahead where two bends on a road are in close proximity to each other, the first being towards the left and the second to the right.
DWS-04	Double Bend to Right Ahead		A place ahead where two bends on a road are in close proximity to each other, the first being towards the right and the second to the left.
DWS-05	Hair Pin Bend to Right Ahead		A place on a road ahead where there is a hair-pin bend to the right.
DWS-06	Hair Pin Bend to Left Ahead		A place on a road ahead where there is a hair-pin bend to the left.
DWS-07	Dual Carriage-way Ends		End of a dual carriageway of a road ahead.








Schedule I (contd.)

<i>Sign No.</i>	<i>Name of Sign</i>	<i>Sign</i>	<i>Description</i>
DWS-08	Dual Carriage-way Starts Ahead		A place ahead where the dual carriageway of a road starts.
DWS-09	Road Narrows Ahead		A place ahead where the road narrows on both sides.
DWS-10	Road Narrows on the Left Side Ahead		A place ahead where the road narrows on the left hand side.
DWS-11	Road Narrows on the Right Side Ahead		A place ahead where the road narrows on the right hand side
DWS-12	Cross Roads Ahead		A junction ahead of two intersecting roads.
DWS-13	Staggered Junction Ahead with First Side Road to Left		A place on a major road with a staggered junction ahead where two side roads intersect the major road close to each other with the first side road towards the left and the second side road to the right.
DWS-14	Staggered Junction Ahead with First Side Road to Right		A place on a major road with a staggered junctions ahead where two side roads intersect the major road close to each other with the first side road towards the right and the second side road to the left.








Schedule I (contd.)

<i>Sign No.</i>	<i>Name of Sign</i>	<i>Sign</i>	<i>Description</i>
DWS-15	'T' Junction Ahead		A place ahead where one road meets another to form a "T" junction.
DWS-16	'Y' Junction Ahead		A "Y" junction of three roads ahead meeting at a common place.
DWS-17	Traffic From Left Merges Ahead		A junction ahead where a side road on the left merges with the major road.
DWS-18	Side Road From Left Intersects at Right Angle Ahead		A junction ahead where a side road on the left intersects the major road at right angles.
DWS-19	Traffic From Right Merges Ahead		A junction ahead where a side road on the right merges with the major road.
DWS-20	Side Road From Right Intersects at Right Angle Ahead		A junction ahead where a side road on the right intersects the major road at right angles.
DWS-21	Narrow Bridge or Culvert Ahead		A place ahead where there is a narrow bridge or culvert








Schedule I (contd.)

<i>Sign No.</i>	<i>Name of Sign</i>	<i>Sign</i>	<i>Description</i>
DWS-22	Two-way Traffic Ahead		A section of road, ahead temporarily or permanently carrying two-way traffic on the same carriageway.
DWS-23	Stop Ahead		A place on a minor road ahead where traffic has to stop and give priority to traffic on the major road it intersects or meets according to <b>Regulation 10</b> .
DWS-24	Give Way Ahead		A place on a road ahead where traffic has to give way to traffic on the major road it intersects or meets before entering the junction according to <b>Regulation 10</b> .
DWS-25	Roundabout Ahead		A place ahead where two or more roads intersect with a circular centre island in the middle and traffic has to move round the centre island in clockwise direction referred to as a roundabout.
DWS-26	Light Signals Ahead		An intersection ahead controlled by Traffic Light Signals.
DWS-27	Dangerous Descent Ahead		A section of a road ahead where there is a steep downward gradient.
DWS-28	Dangerous Ascent Ahead		A section of a road ahead where there is a steep upward gradient.








Schedule I (contd.)

<i>Sign No.</i>	<i>Name of Sign</i>	<i>Sign</i>	<i>Description</i>
DWS-29	Slippery Road Ahead		A place or a section of a road ahead which is slippery and liable for skidding.
DWS-30	Loose Aggregate/ Gravel Ahead		A road section ahead with loose aggregate / gravel on the carriageway.
DWS-31	Falling Rocks Ahead		A place or a section of a road ahead where there is a risk of rocks falling on to the carriageway or where fallen rocks may lie on the carriageway.
DWS-32	Pedestrian Crossing Ahead		A place on a road ahead where pedestrians cross the carriageway
DWS-33	Children present/ crossing Ahead		A place along a road ahead where a school or playground is located in the vicinity and where children stay on the road or cross frequently.
DWS-34	Blind people crossing Ahead		A place ahead where blind people frequently cross the carriageway, at a Pedestrian Crossing ahead.
DWS-35	Road Work Ahead		A place on a road ahead where men are working on the carriageway and roadwork is in progress.

Schedule I (contd.)

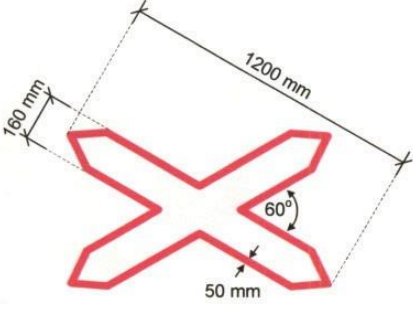

<i>Sign No.</i>	<i>Name of Sign</i>	<i>Sign</i>	<i>Description</i>
DWS-36	Level Crossing with Gates Ahead		A railway level crossing protected by gates ahead.
DWS-37	Unprotected Level Crossing Ahead		An unprotected railway level crossing ahead.
DWS-38	Bus Lane Ahead		A place on a road ahead where a bus lane is reserved for the use of buses.
DWS-39	Cycle Lane Ahead		A place on a road ahead where a bicycle lane is reserved for the use of bicycles.
DWS-40	Cyclist crossing Ahead		A place ahead where cyclists enter or cross the road.
DWS-41	Cattle Crossing Ahead		A place ahead where cattle and/or other animals may cross the road or may be found on the road.
DWS-42	Road Ahead on a Quay		A place ahead where the road is on a quay or a place where a side of the road drops steeply into a river, lake, water-course, waterway or sea.

Schedule I (contd.)




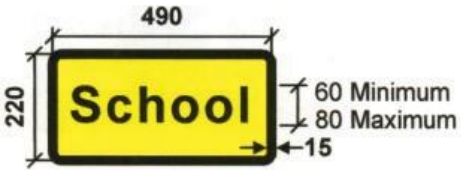
<i>Sign No.</i>	<i>Name of Sign</i>	<i>Sign</i>	<i>Description</i>
DWS-43	Dangerous Side Slopes Ahead		A narrow road section ahead where the side slopes are dangerously steep.
DWS-44	Road Hump Ahead		A place on a road ahead where humps have been formed to reduce vehicle speed.
DWS-45	Uneven Road Ahead		A place on a road ahead where the carriageway is dangerously uneven.
DWS-46	Dip or Causeway Ahead		A dip ahead on the road or causeway
DWS-47	Hump Bridge Ahead		A place on a road ahead where a hump bridge is located
DWS-48	Tunnel Ahead		A place on a road ahead where a tunnel is located
DWS-49	Low flying Air Crafts Ahead		An area ahead for low flying aircraft



**Schedule I (contd.)**

<i>Sign No.</i>	<i>Name of Sign</i>	<i>Sign</i>	<i>Description</i>
DWS-50	Railway Level Crossing Ahead		A place on a road ahead where there is a railway level crossing
DWS-51	Railway Level Crossing Comprising Two or More Tracks ahead		A place on a road ahead where there is a railway level crossing comprising two or more tracks

**(A) ADDITIONAL PANELS TO BE USED WITH DANGERS WARNING SIGNS**

<i>Sign No.</i>	<i>Name of Sign</i>	<i>Sign</i>	<i>Description</i>
APD-01	Distance to a Hazardous section of a road		A panel used to indicate the distance from the sign to the beginning of a dangerous section of a road
APD-02	Length of a Hazardous section of a road		A panel used to indicate the length of a hazardous section of a road
APD-03	Direction to a Hazard on an Intersecting Road		A panel used to indicate the direction to a hazard on an intersecting road where the distance from the intersection to the hazard is short
APD-04	School (supplementing a Warning Sign) to be affixed to Sign DWS-33		A panel fixed to the Danger Warning Sign DWS-33, children crossing ahead, when the warning applies to a road section at a school