

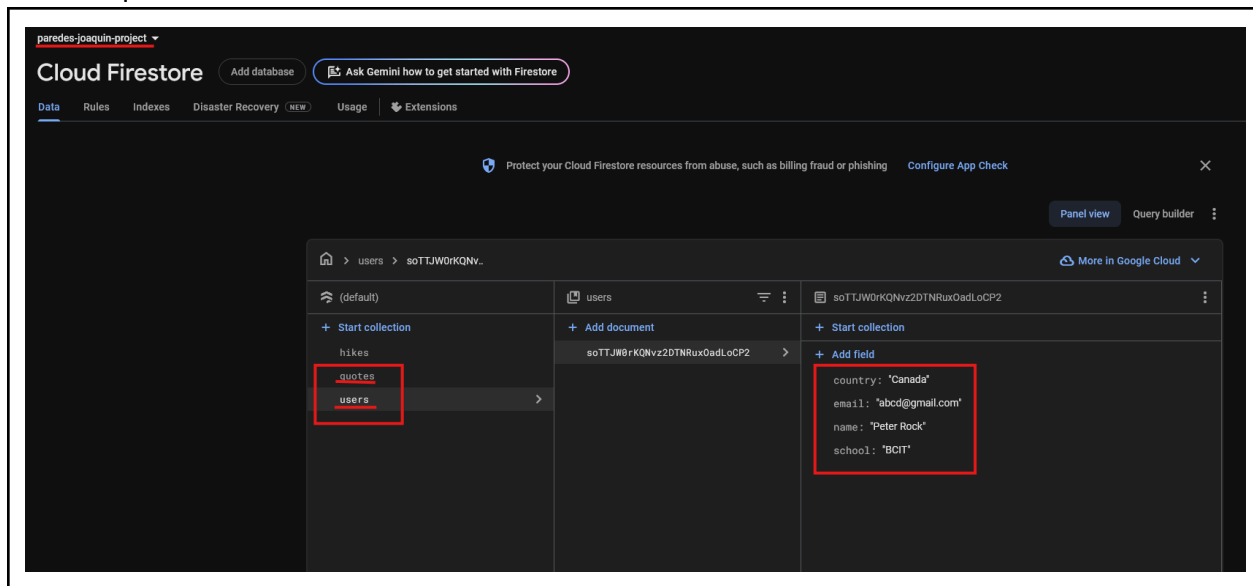
Demo #09 - Handin Template (Read and Write into Firestore)

-
- ☒ Please ~~“Make a copy” of this google doc file for yourself.~~
 - ☒ Please name the file: ~~lastname_firstname_demo09.pdf~~
-

Screen Capture #1:

Your Firestore console. Annotate:

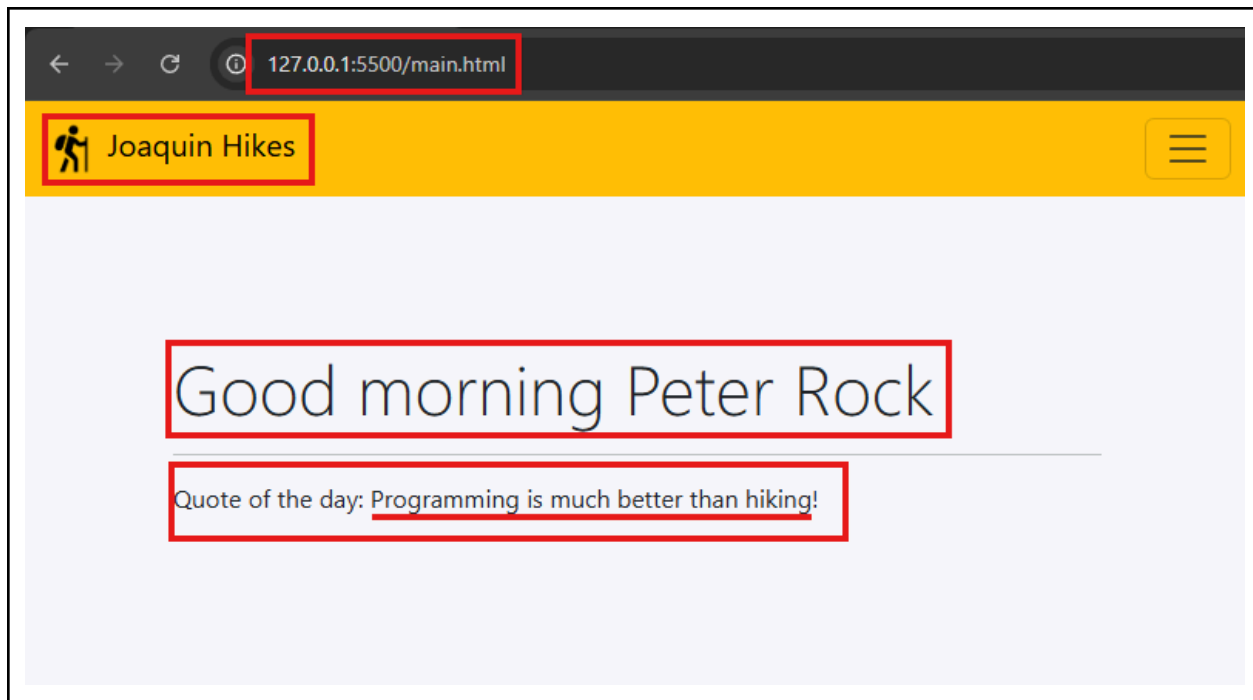
- Firebase project name.
- “users” collection with the newly created user who just signed up (same name as your name!)
- “quotes” collection



Screen Capture #2:

Render your main.html. Annotate:

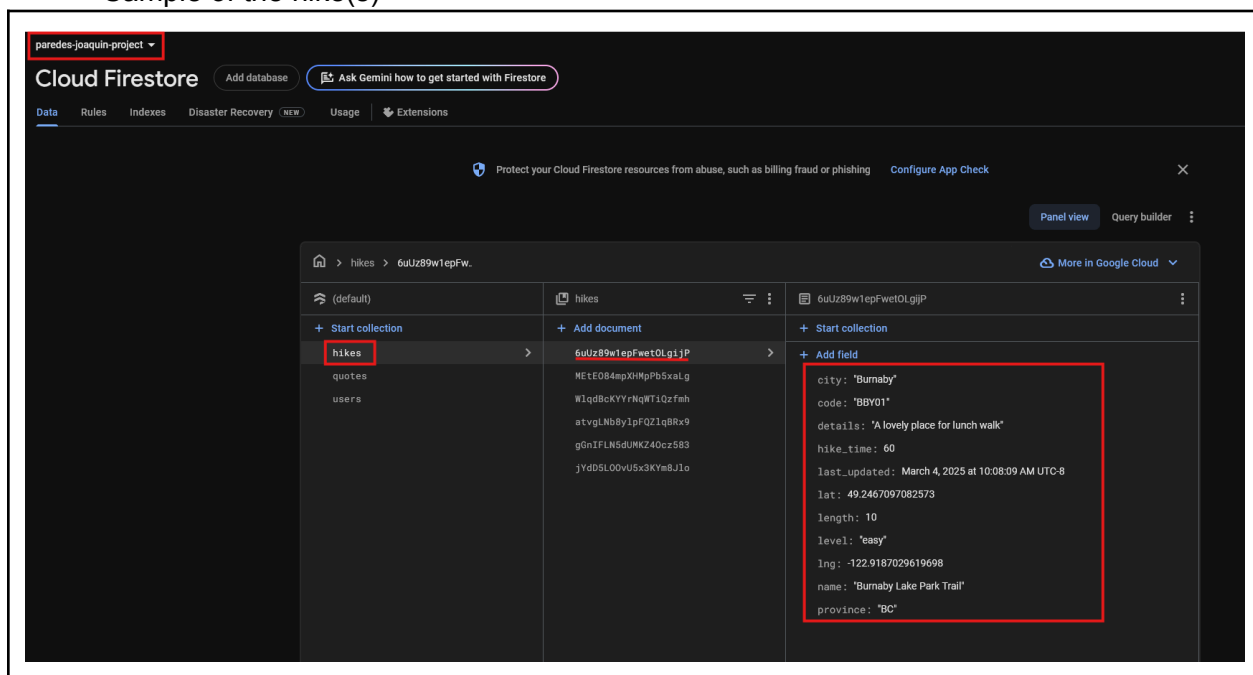
- URL of the page
- Greeting with Name of the logged-in user (your name)
- Hiking App Name (your customized name)
- Special quote of the day that was read from Firestore



Screen Capture #3:

Firestore showing hikes collection that you added. Annotate:

- Name of project
- Name of collection
- Sample of the hike(s)




Screen Capture #4:

Render browser of your main.html. Annotate:

- Name of URL
- Display of cards in a grid


127.0.0.1:5500/main.html

 [Joaquin Hikes](#) [Home](#) [Profile](#) [About Us](#) [Logout](#)

Good morning Peter Rock

Quote of the day: Programming is much better than hiking!


Some popular hikes



Burnaby Lake Park Trail
10km

A lovely place for lunch walk


[Read more ...](#)



Buntzen Lake Trail
10.5km

Close to town, and relaxing


[Read more ...](#)



Mount Seymour Trail
8.2km

Amazing ski slope views


[Read more ...](#)



Buntzen Lake Trail
10.5km

Close to town, and relaxing


[Read more ...](#)



Mount Seymour Trail
8.2km

Amazing ski slope views

[Read more ...](#)



Burnaby Lake Park Trail
10km

A lovely place for lunch walk

[Read more ...](#)

© 2025 BCIT COMP1800 Creations

127.0.0.1:5500/aboutus.html

Screen Capture #5:

Render your eachHike.html. Make sure to annotate:

- URL of your page showing the document id of the hike
- name and image of the Hike

--