



**Cal OES**  
GOVERNOR'S OFFICE  
OF EMERGENCY SERVICES

## DEBRIS REMOVAL FINAL SIGN OFF

### DRR 21048 WILDFIRE INCIDENT

SITE ADDRESS: 1720 RIVER VIEW LANE, COLFAX, CA APN: 100-180-023

COUNTY: PLACER

Debris Removal Complete ☒ Yes ☐ No  
Confirmation Sampling Approved ☒ Yes ☐ No  
Erosion Control Complete ☒ Yes ☐ Waived  
Erosion Control Level/BMP ☐ 1 ☒ 2 ☐ 3 (Please attach drawing for Level 3)  
Tree Removal Complete ☐ Yes ☐ No ☒ N/A – No Trees

FINAL APPROVAL DATE: 12/9/2021

#### Property Notes:

- Septic tank location not marked
- Propane tank location marked does appear to have fire damage
- Water well location is marked does appear to have fire damage
- Retaining wall left in place to prevent erosion of native soil. The property owner should consult a license civil or structural engineer to determine the proper course of action to rebuild any concrete structure left by the IMT
- Parcel appears to be free of debris. All cleanup goals achieved

Austin Bossetti

Print Name

Cal Recycle/Cal OES or State Designee

County/City Representative



Photo Comments

Driveway.



Photo Comments

Driveway 2.




Photo Comments

Driveway 3.





Photo Comments

Top of driveway.




Photo Comments

TR1 (SSF).



Photo Comments

NW corner of footprint.





Photo Comments

NE corner of footprint.







Photo Comments

M3 (SSF).



#### Photo Comments

Retaining wall and garden by the pool.



Photo Comments

SE corner of footprint.





Photo Comments

SW corner of footprint.



Photo Comments

Garden from south of footprint.




Photo Comments

Well left in place.





Photo Comments

Animal pen with misc. metal left in place.



#### Photo Comments

Shipping container left in place.




Photo Comments

Propane tank.






Photo Comments

Propane tank close up.