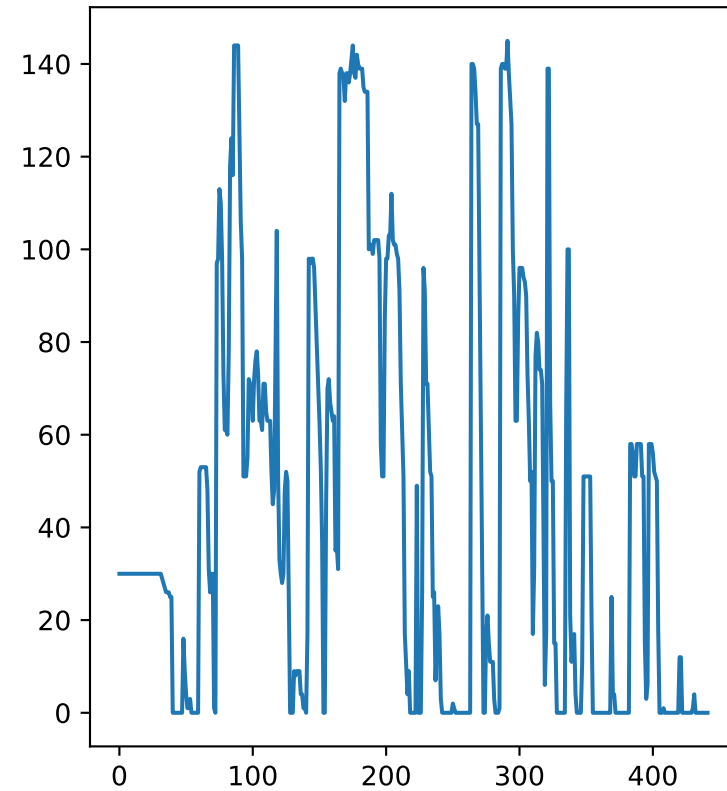
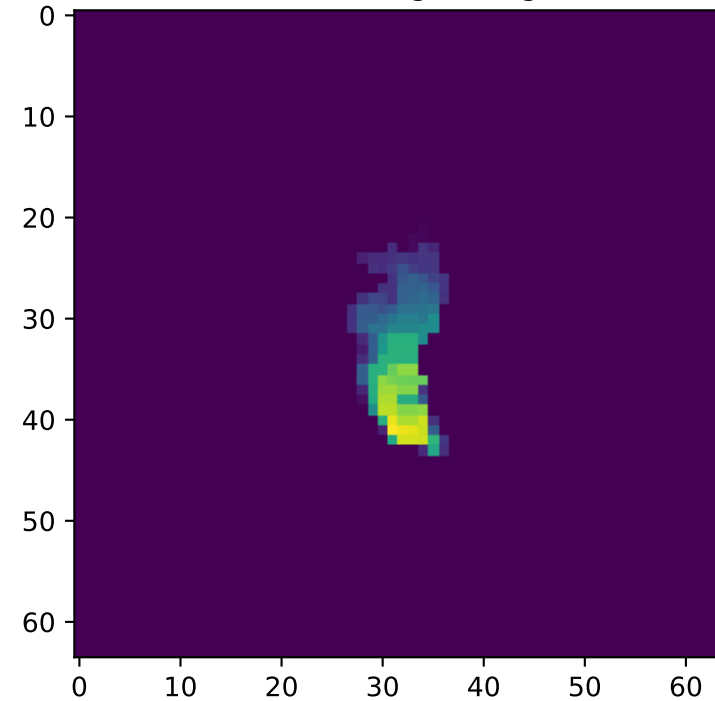


6083 water_count



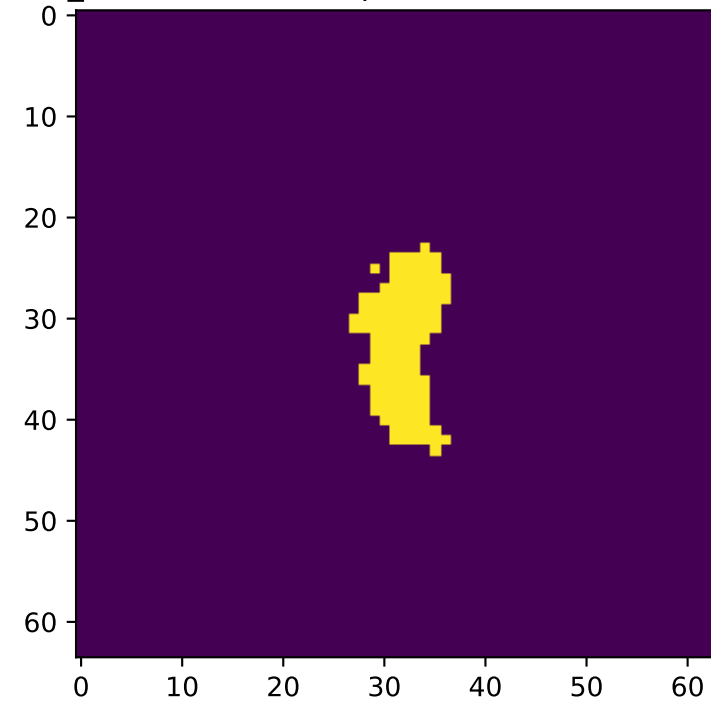
6083 Average Image

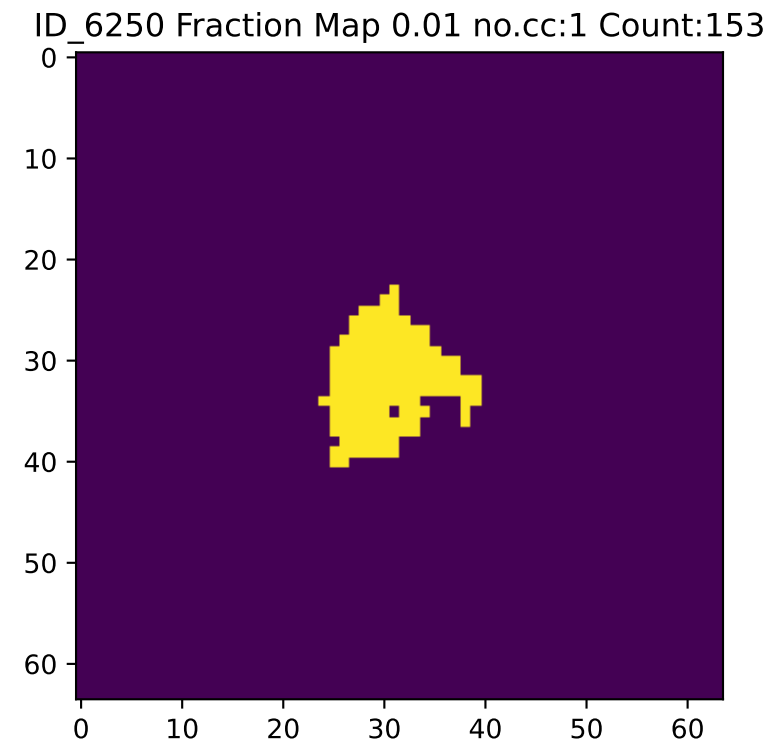
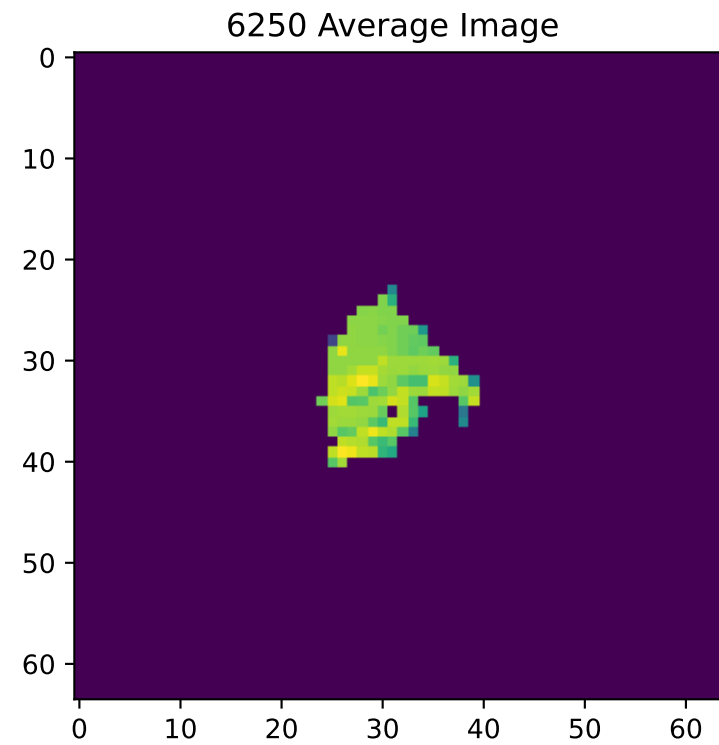
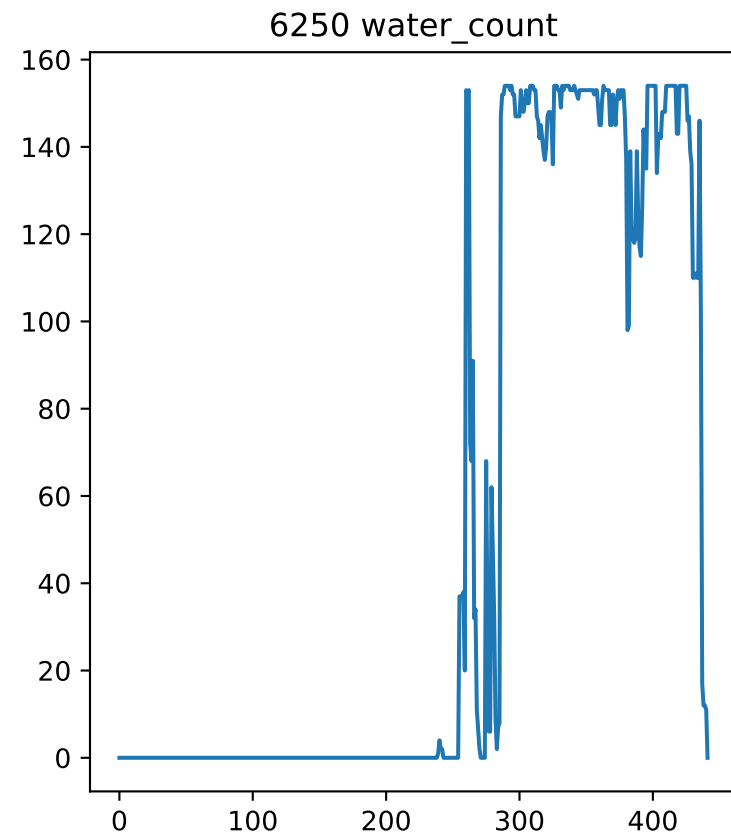


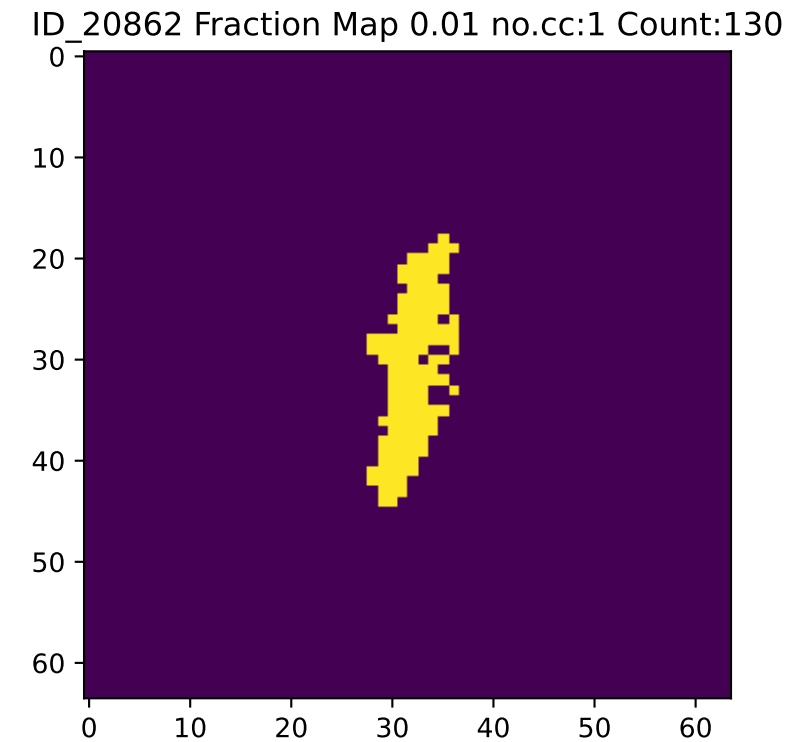

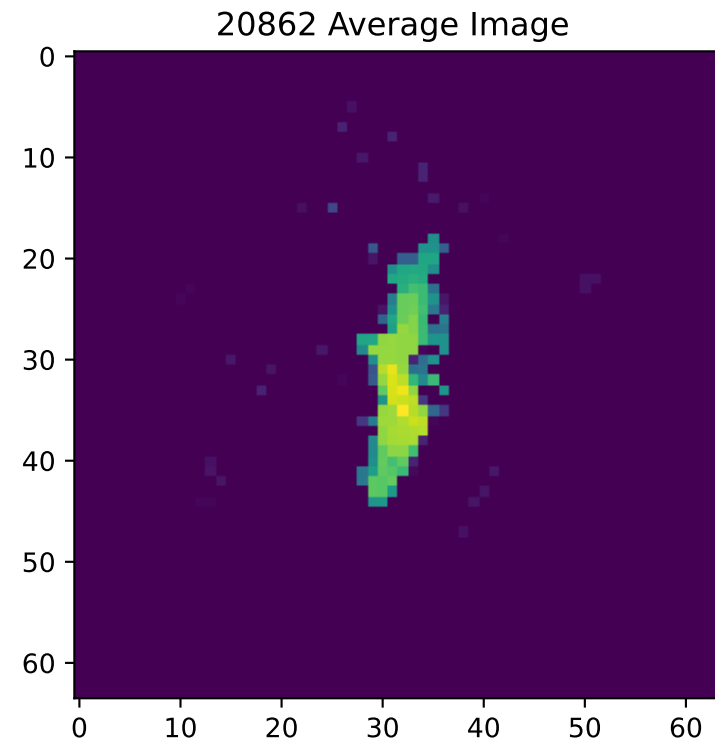
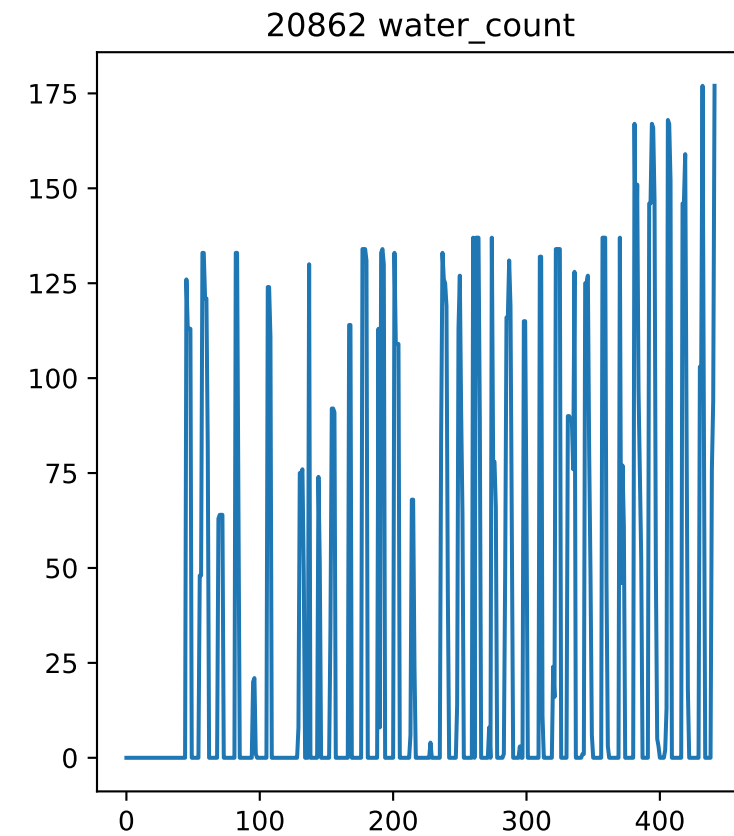
6083 GPS images

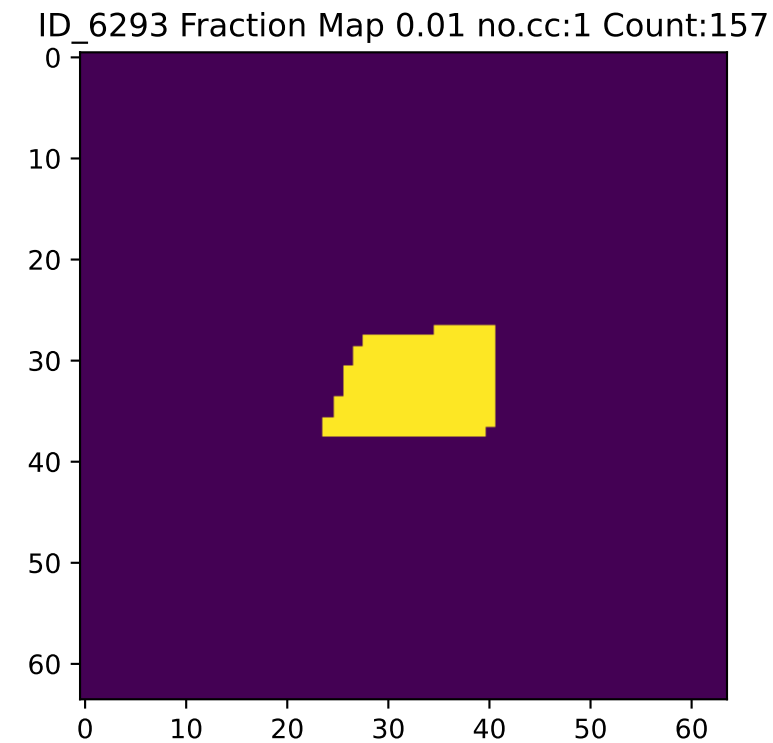

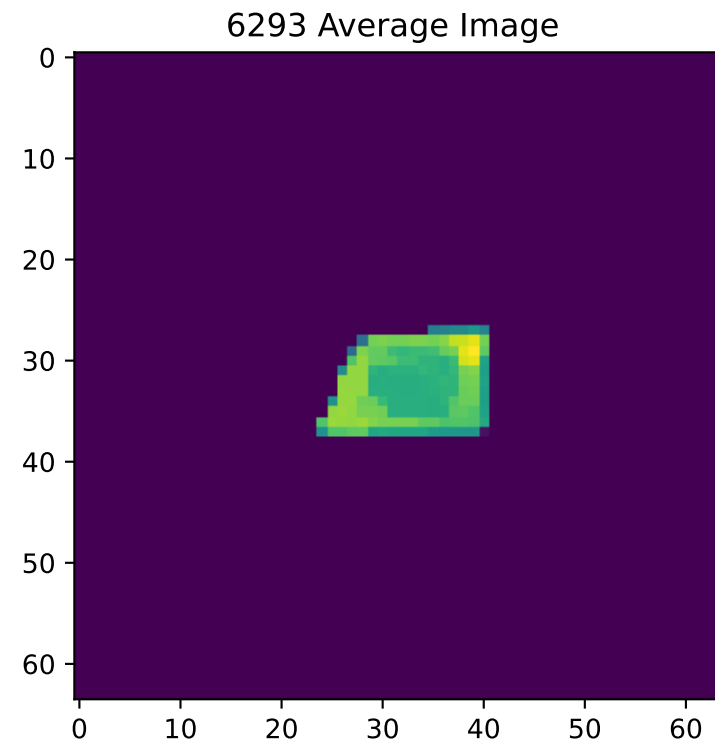
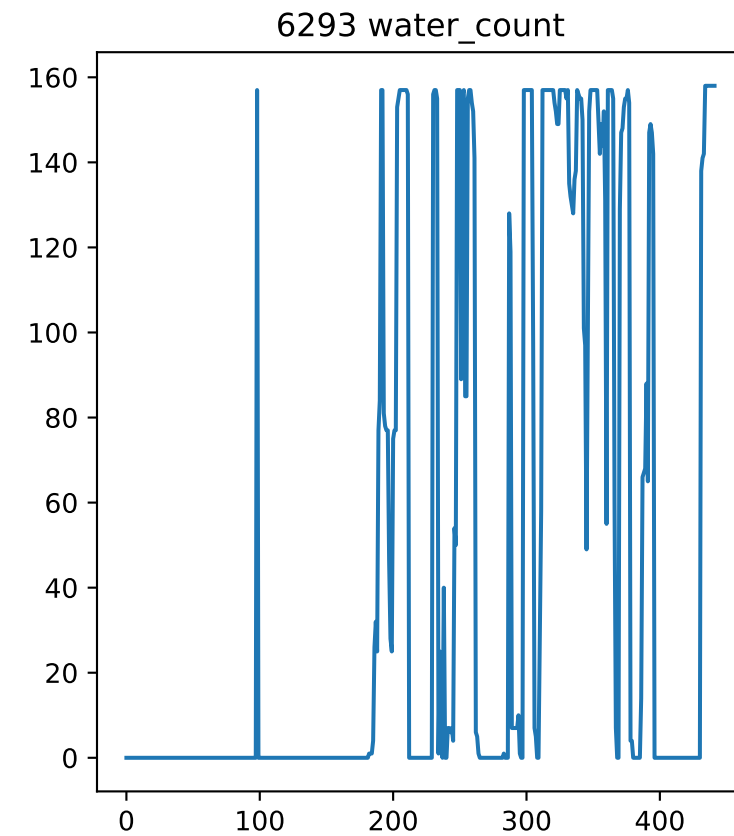


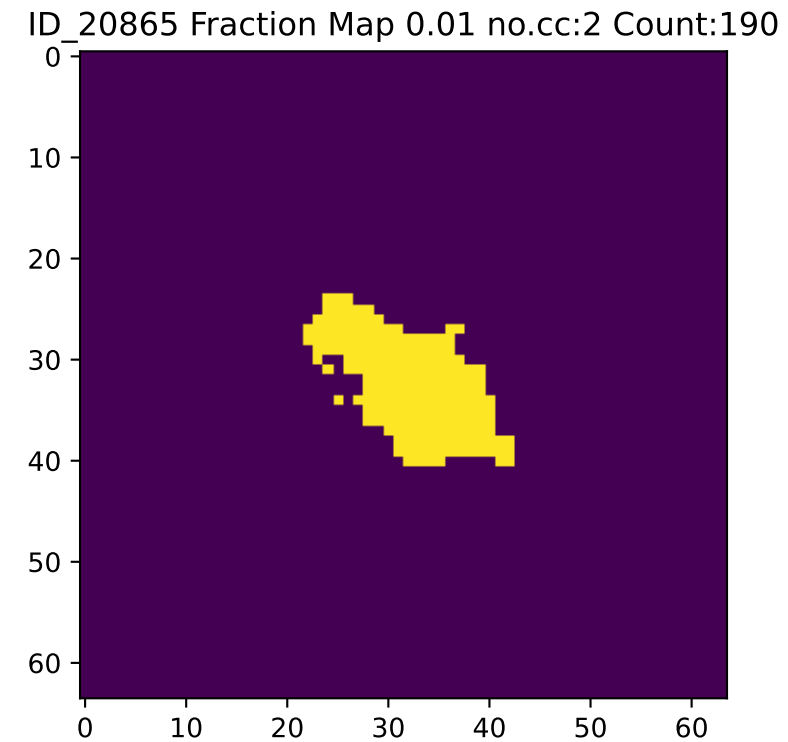
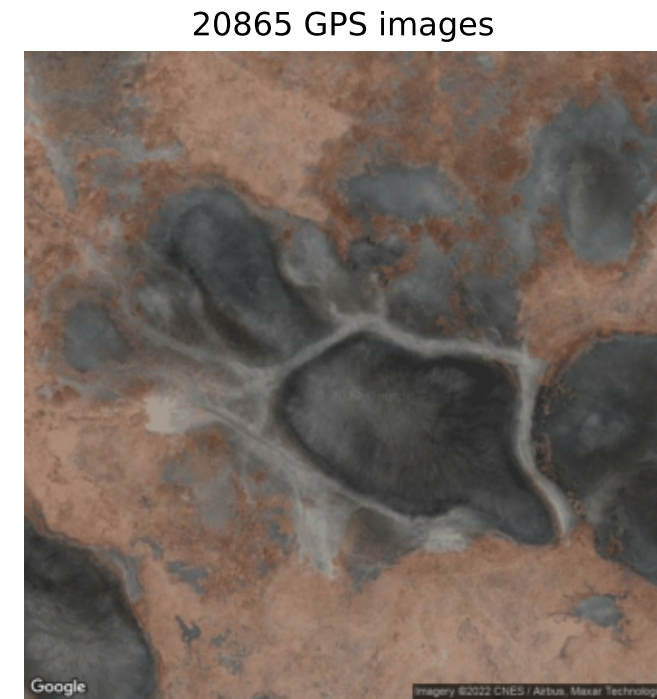
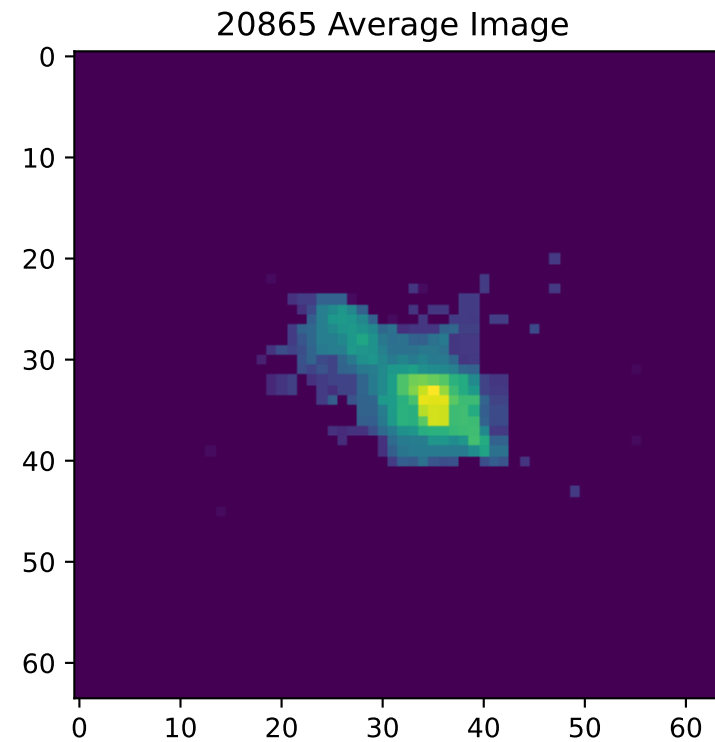
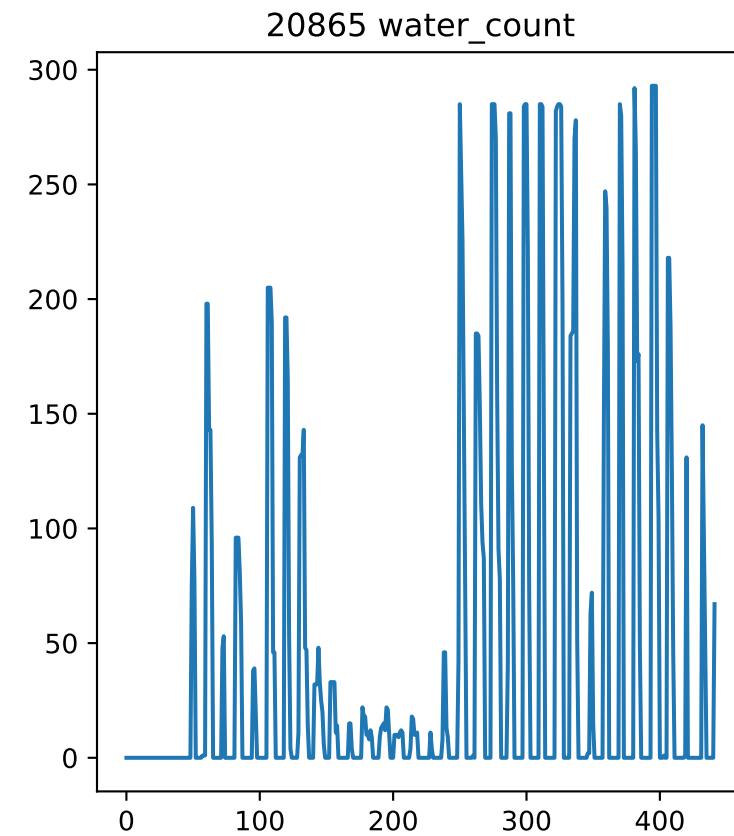
ID_6083 Fraction Map 0.01 no.cc:2 Count:124



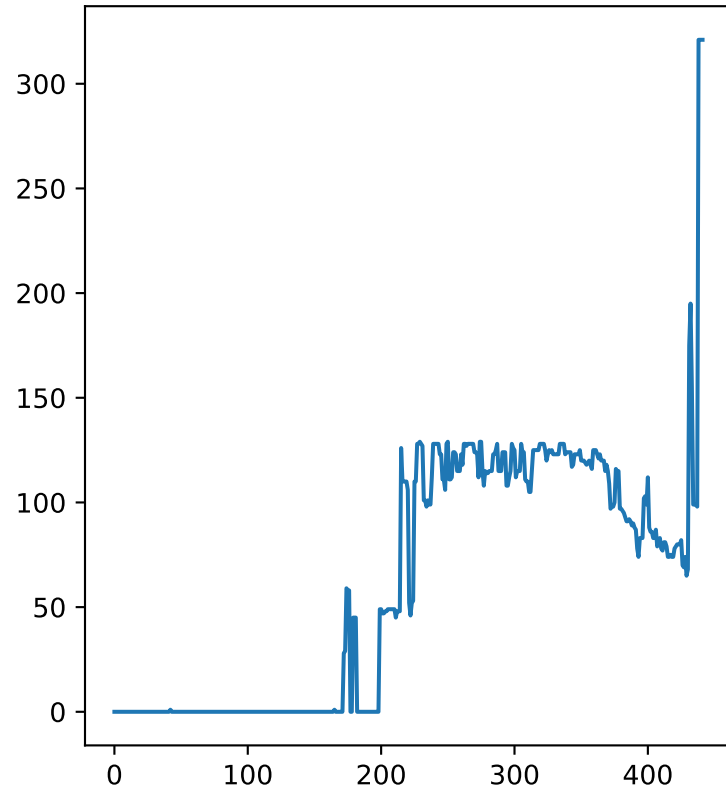




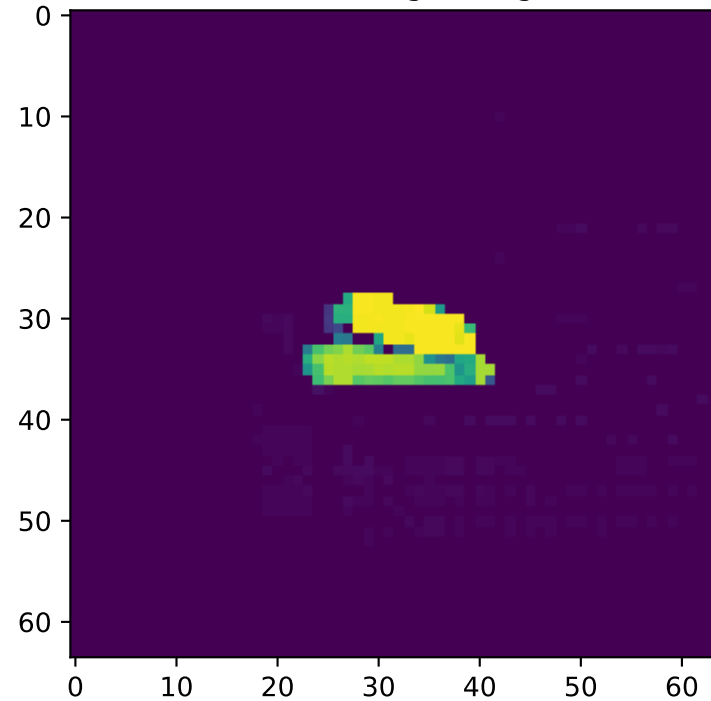




6317 water_count



6317 Average Image



6317 GPS images



ID_6317 Fraction Map 0.01 no.cc:1 Count:125

