



**RABIAMMAL AHAMED MAIDEEN COLLEGE
FOR WOMEN, THIRUVARUR**

TEAM ID: NM2023TMID13515

TEAM LEADER: M.HARI PRIYA

TEAM MEMBERS: P. JAYAVARSHINI

A.KANNIGA PARAMESHWARI

S.KEERTHANA

**PROJECT TITLE: GLOBAL AIR TRANSPORTATION
NETWORK**

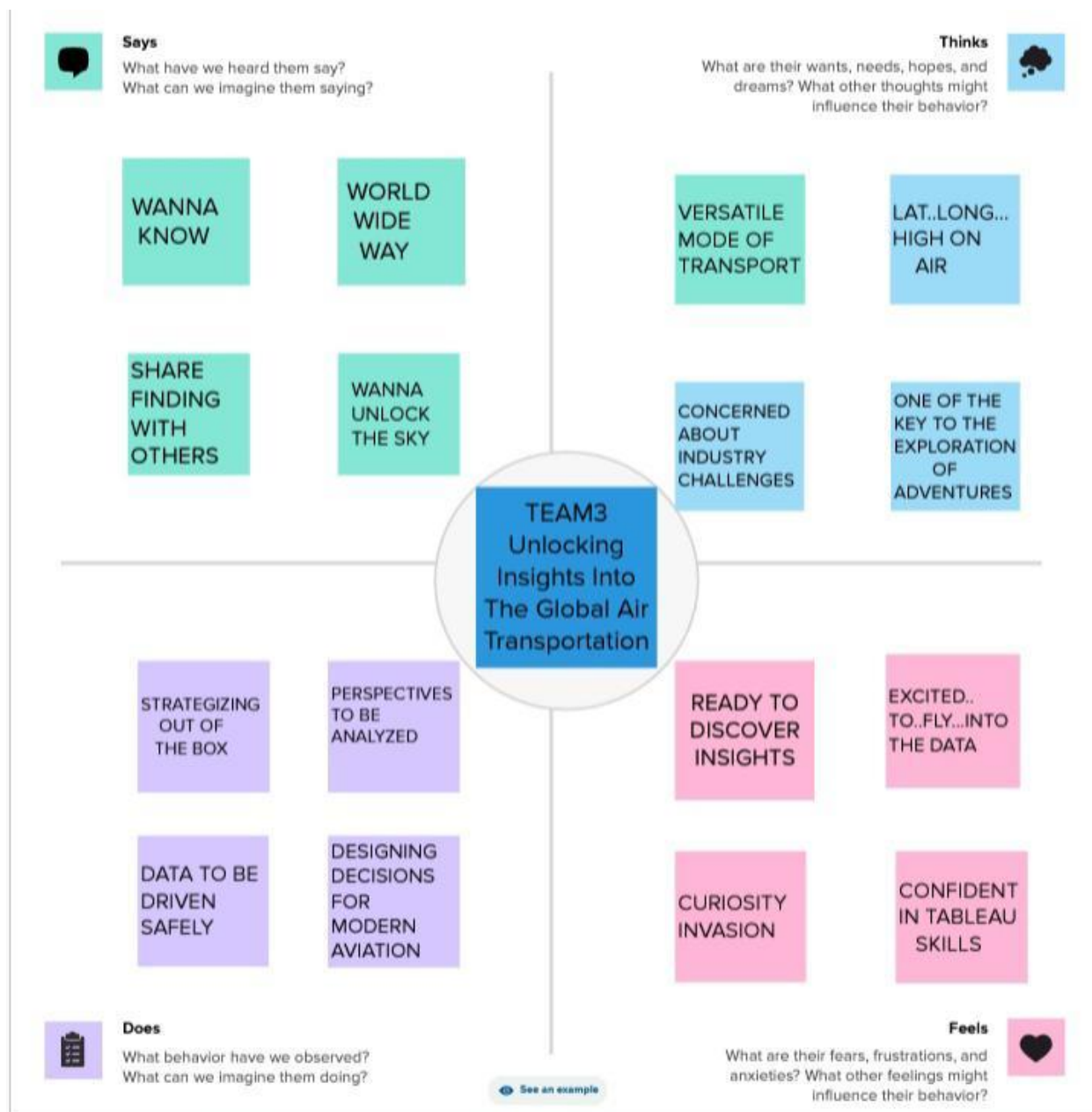
Global Air Transportation Network

Introduction

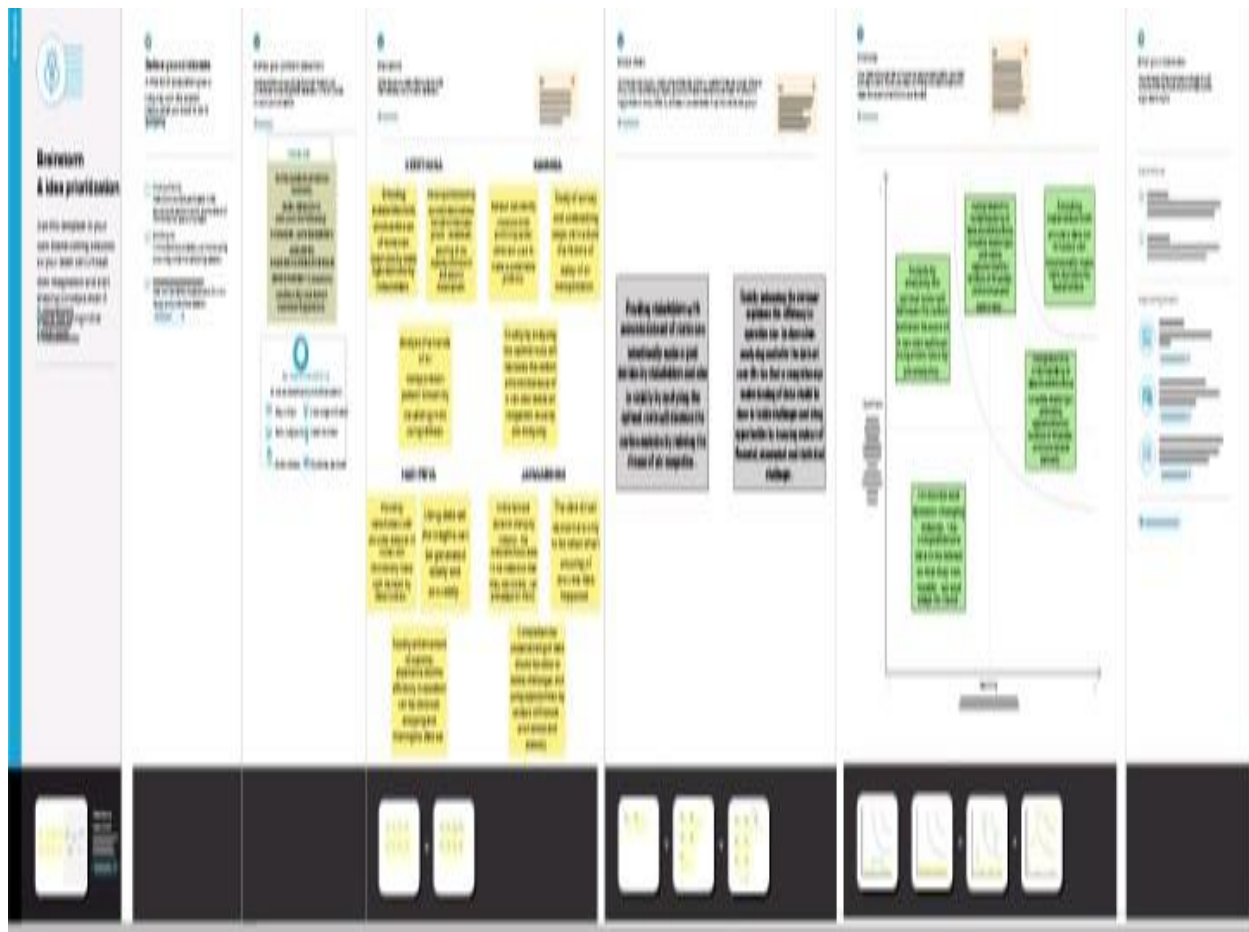
This Global Air Transportation Network dataset is a comprehensive collection of information on airports, airlines and their routes. It contains information such as names, cities, countries, codes (IATA and ICAO) longitudes, latitudes and altitudes of airports across the world with detailed time zone and daylight saving time data.

Additionally, this includes information about airlines including their IDs, name aliases, IATA and ICAO codes, call signs country of origin and active/inactive status. Similarly, it also covers route details such as airline sources to destination airports along with essential details like codeshare stakeholder if any stops required during this journey along with the type of aircraft being used for that particular journey. This dataset has been compiled through meticulous labor by researchers all over the world to give you a comprehensive detail into air transportation networks from around the globe.

Empathy Map

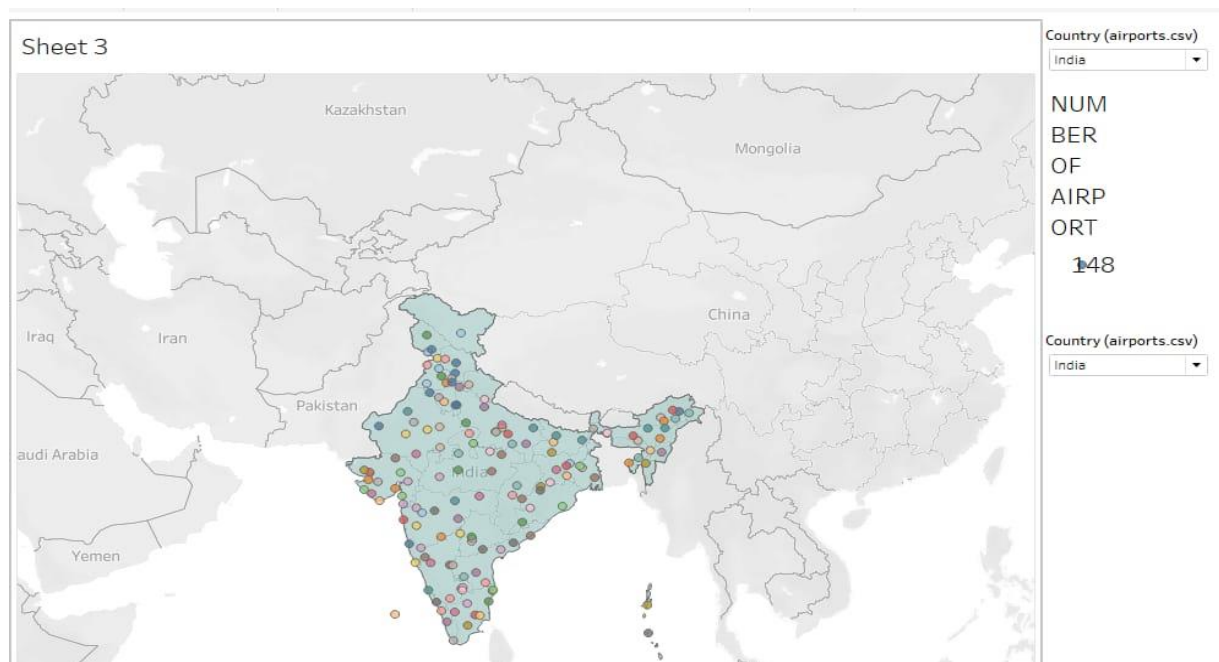


Ideation & Brainstorming Map



Result:

Dashboard 1



Dashboard 2

AIRLINES WITHIN A COUNTRY					Country	
					Belgium	
					Active	
					<input checked="" type="checkbox"/> N <input type="checkbox"/> Y	
					number of airports	
					index no.	City
					1	Adampur
					2	Agartala

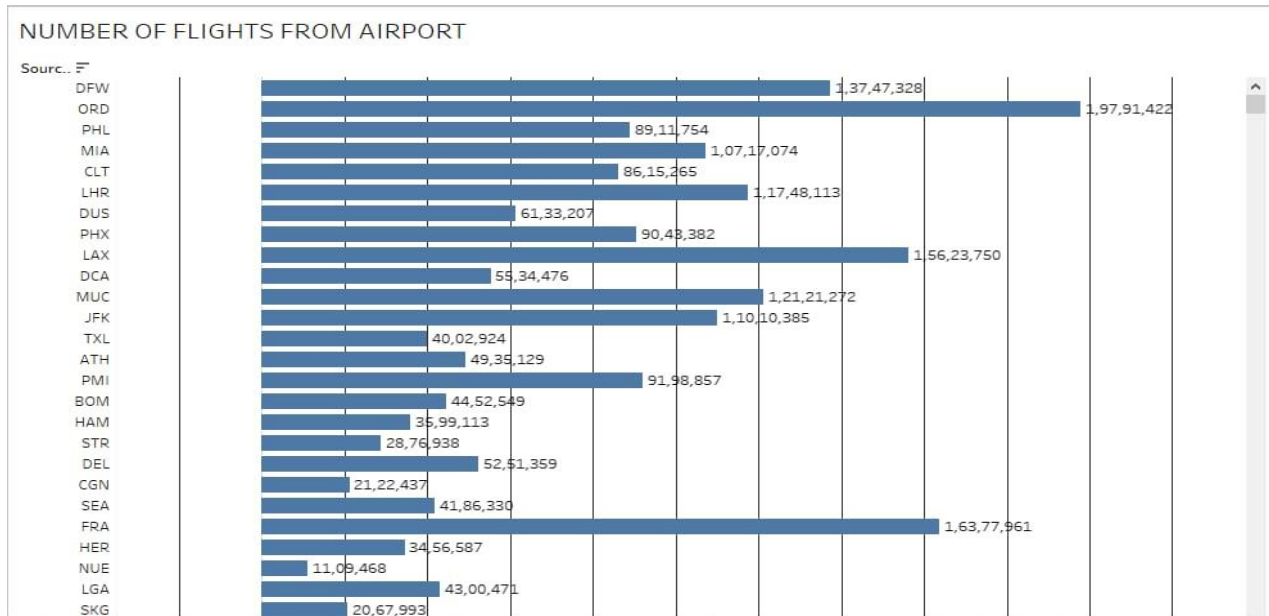
Dashboard 3

Airports at Highest Altitude in World

Name (airports.csv)	City
9 de Maio - Teixeira d..	Teixeira de Freitas
[Duplicate] Playa Sa..	Playa Samara
[Duplicate] Giebelsta..	Giebelstadt
[Duplicate] Illertisse..	Not Specified
A 511 Airport	Pyongtaek
A Coruña Airport	La Coruna
Aachen-Merzbrück Ai..	Aachen
Aalborg Airport	Aalborg
Aalen-Heidenheim/El..	Aalen-heidenheim
Aappilattoq (Kujalle..	Aappilattoq
Aappilattoq (Qaasuit..	Aappilattoq
Aarhus Airport	Aarhus
Aarhus Seaplane Term..	Aarhus
Aasiaat Airport	Aasiaat
Aba Tenna Dejazmac..	Dire Dawa
Abaco I Walker C Air..	Walker's Cay
Abadan Airport	Abadan
Abaiang Airport	Abaiang Atoll
Abakan Airport	Abakan
Abbeville	Abbeville
Abbotsford Airport	Abbotsford
Abdul Rachman Sale..	Malang
Abeche Airport	Abeche
Abeid Amani Karume...	Zanzibar
Abel Santamaria Air..	Santa Clara
Ahemama Atoll Airpo	Ahemama

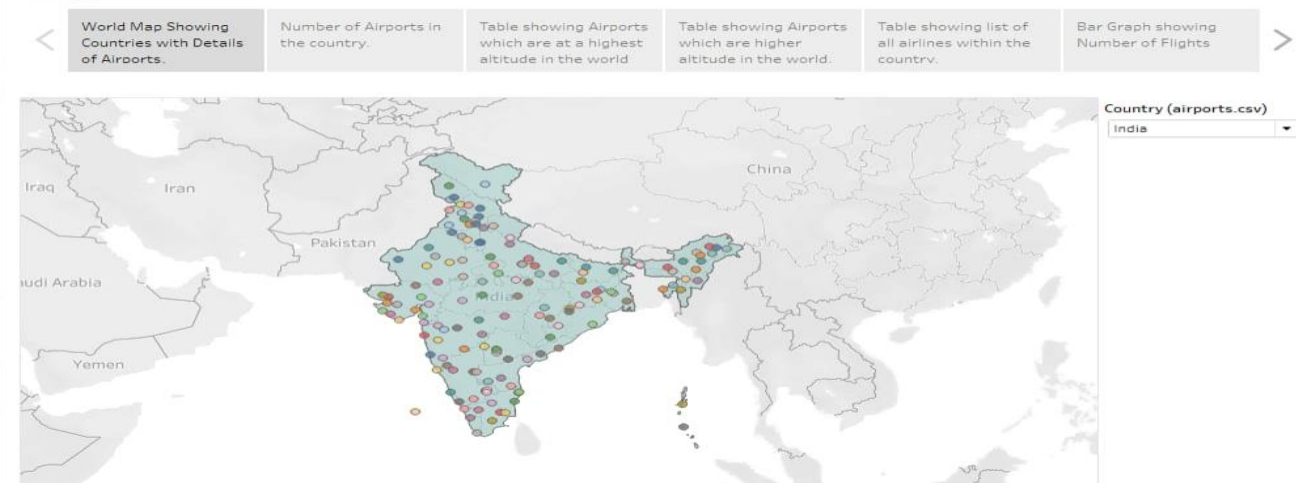
number of airports			Country (airports.csv)	
			India	
			index no.	City
			1	Adampur
			2	Agartala

Dashboard 4

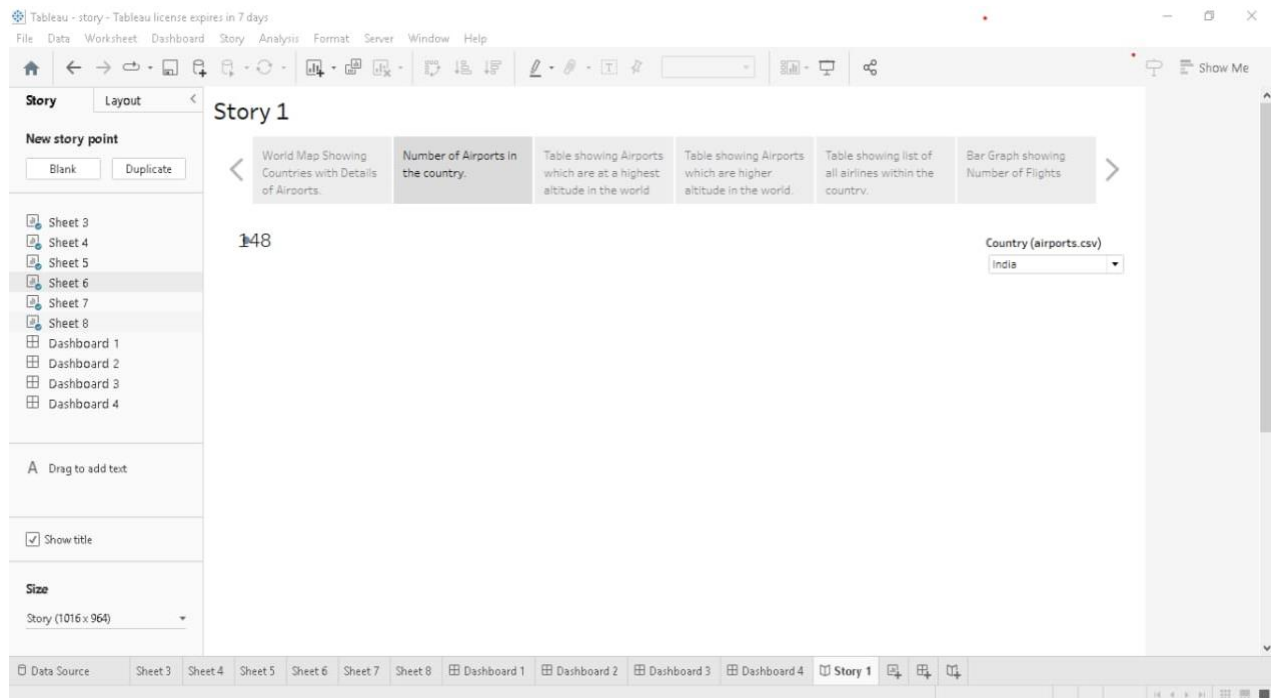


Story

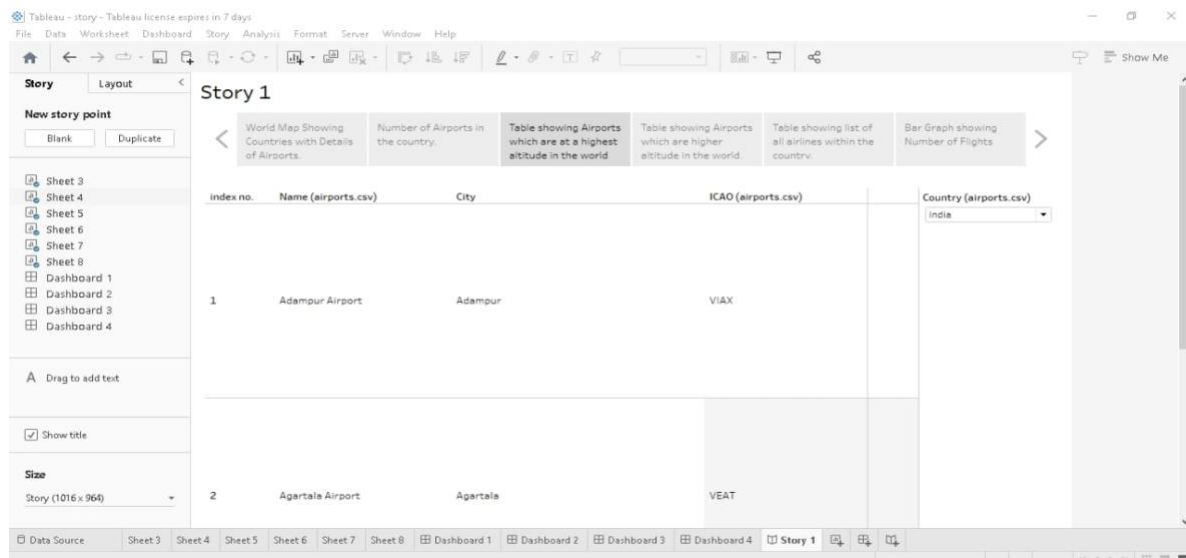
Story 1



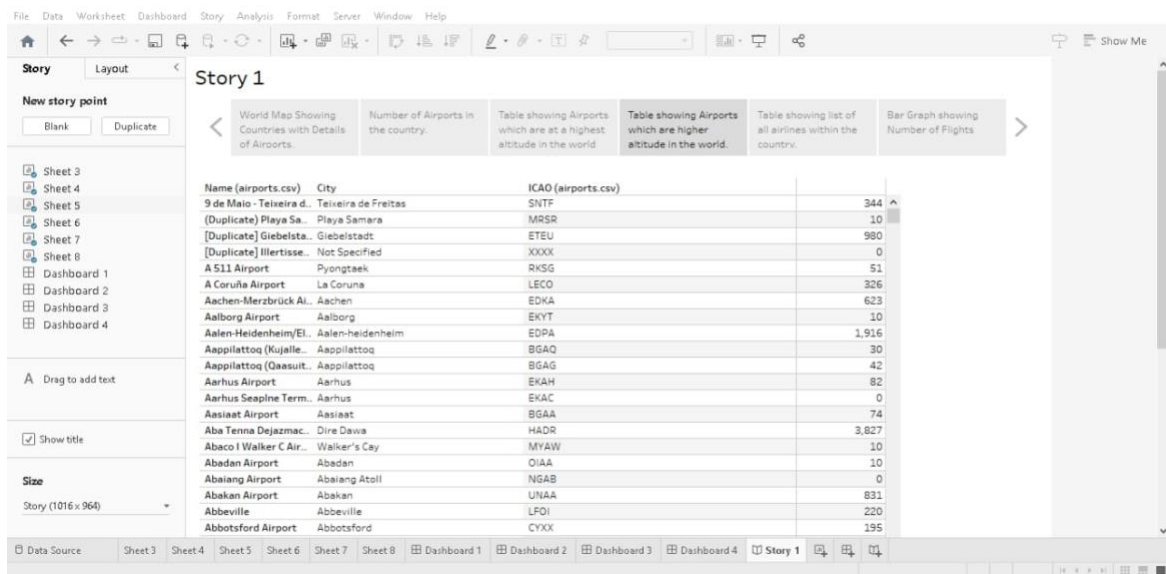
World Map Showing Details Of All Airports



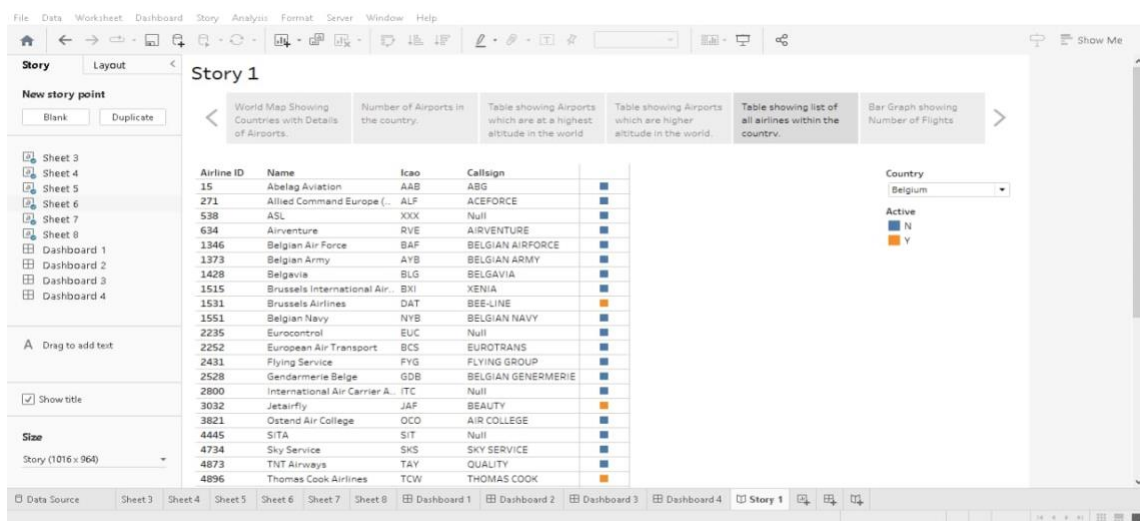
Airports Within A Country



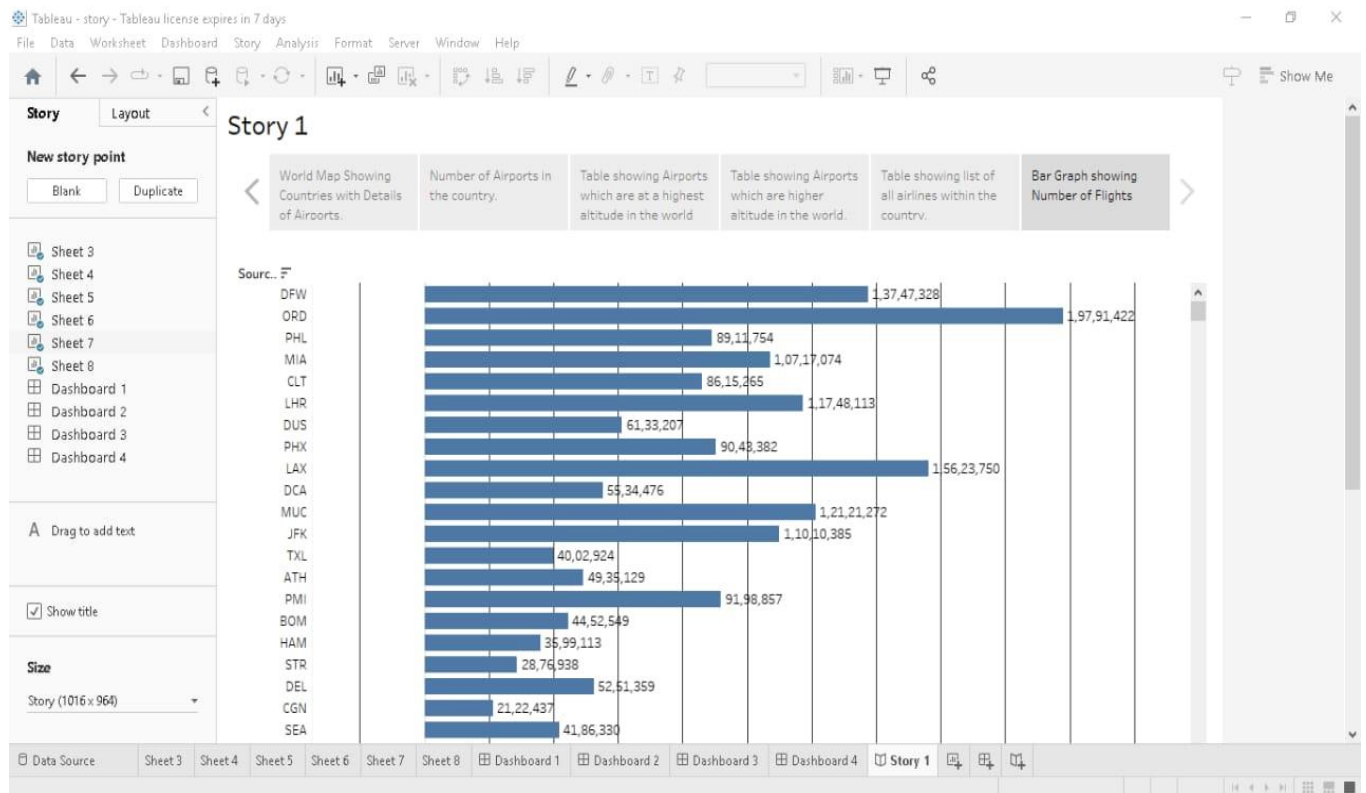
Number Of Airports Within A country A



Airports At Higher Altitude In The World



Airlines Within A Country



Number Of Flights From Airports

Tableau can offer several advantages and disadvantages, as outlined below Unlocking insights into the global air transportation network using:

Advantages:

1)Data visualization: Tableau is renowned for its powerful data visualization capabilities. It allows you to create interactive and information dashboards that make complex data relates to air transportation easy to understand visualization can include route maps, passenger trends, and more.

2) Real-time-Analysis: Tableau can connect to various data sources, enabling real-time or near-real-time analysis of air transportation data. This is valuable for tracking live flights, delays, or disruption.

3) Customization: Tableau offers a high degree of Customization, allowing you to tailor your visualization to specific needs. You can create custom calculations, filters and parameters to address unique questions about the air transportation network.

Disadvantages:

1) Complexity: While tableau is a Powerful tool, it can be complex for beginners of these without a background in data analysis learning the tool may require training and expertise.

2) Data Quality: The quality of the insights you obtain is highly dependent on the quality inaccurate, the insights generated may be unreliable.

Application

- *Flights Route Analysis

- *Passenger Trends

- *Flights Delays and disruption

- *Airport Performance

- *Capacity Planning
- *Demand Forecasting
- *Environmental Impact Analysis
- *Market Research and Competitive Analysis
- *Regulatory Compliance
- *Customer Experience
- *EMERGENCY Response and contingency Planning
- *Cost Management
- *Market Expansion
- *Economic Impact Assessment

CONCLUSION:

In conclusion the Global Transportation Network dataset offers a comprehensive and meticulously compiled resources for analyzing the worldwide aviation industry. It encompasses extensive data on airports, airlines, and routes, including location details, codes , time zones, and aircraft information. This dataset is a valuable tool for researches, analysis, and professionals to gain in sights in to global aviation trends, connectivity, and operational histories of airlines. It can aid in marketing informed decisions related to air transportation route planning, and understanding the impact of time zones and daylight saving time on travel. This dataset reflect the collaborative effort of research worldwide, making it an essential resources for these studying and working in the field of aviation and transportation.

Future Scope

- *Real-time Data Integration.
- *Expanded Aircraft Details
- *Environmental Impact Metrics
- *Historical Route Data

- *User-friendly Interface

- *Mobile App Integration

- *Crowdsourcing for Updates.