
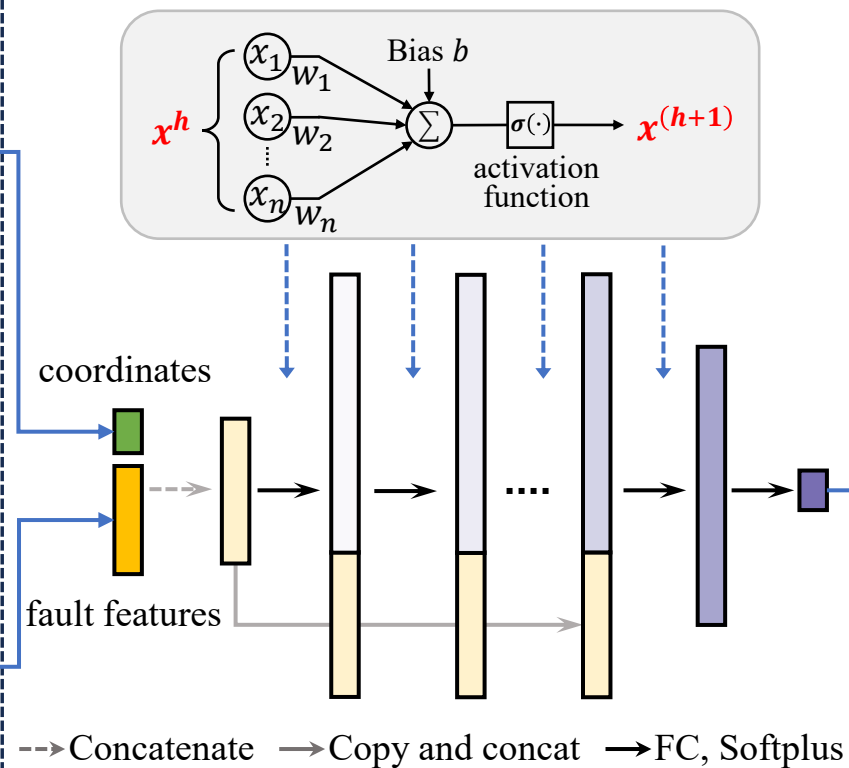


Horizontal scattered points and fault surfaces

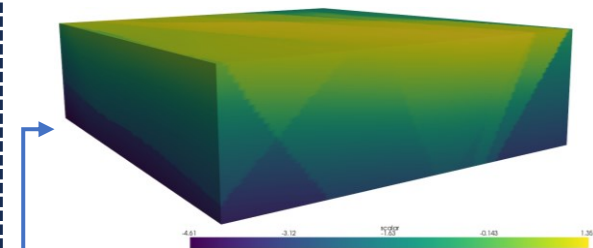


Additional features related to fault locations

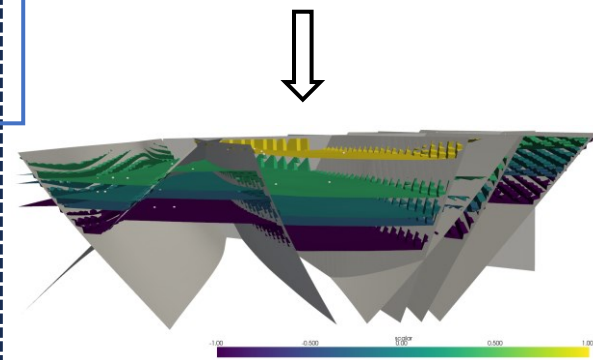
Part I: input data



Part II: scalar field prediction



Predictive scalar field



Geological structure (iso-surface)

Part III: visualization