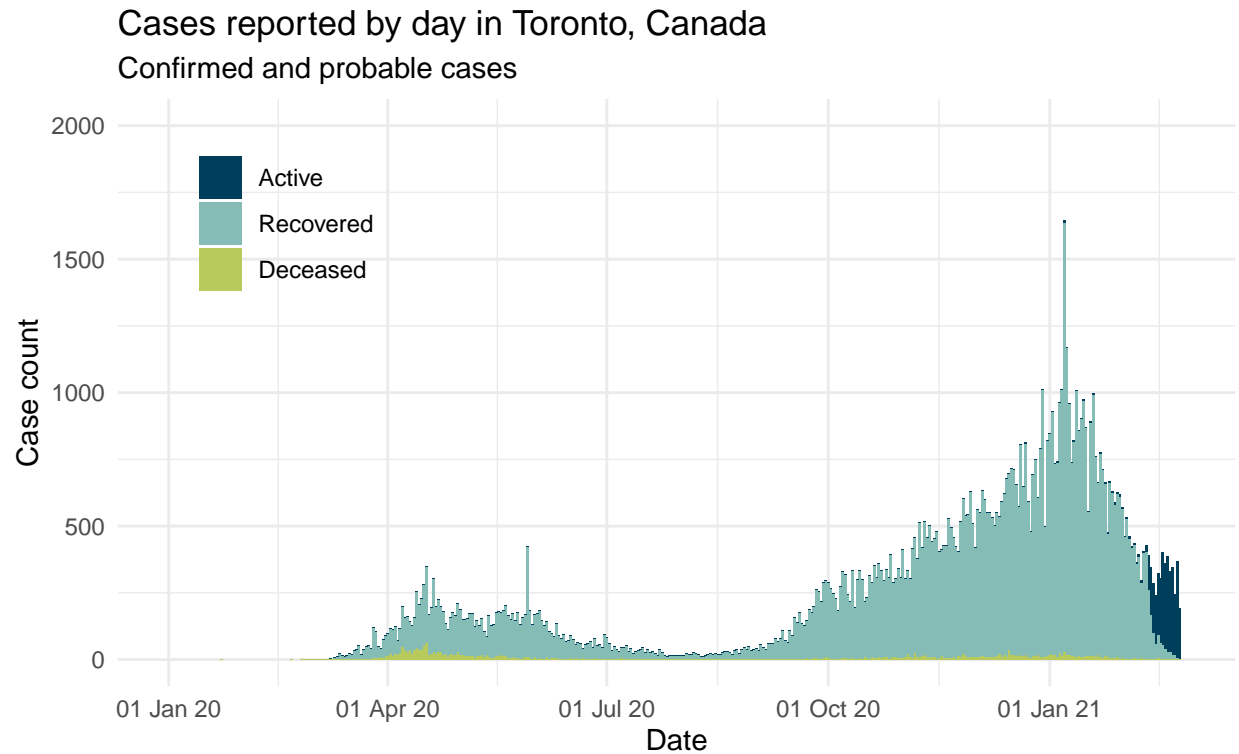


Daily cases

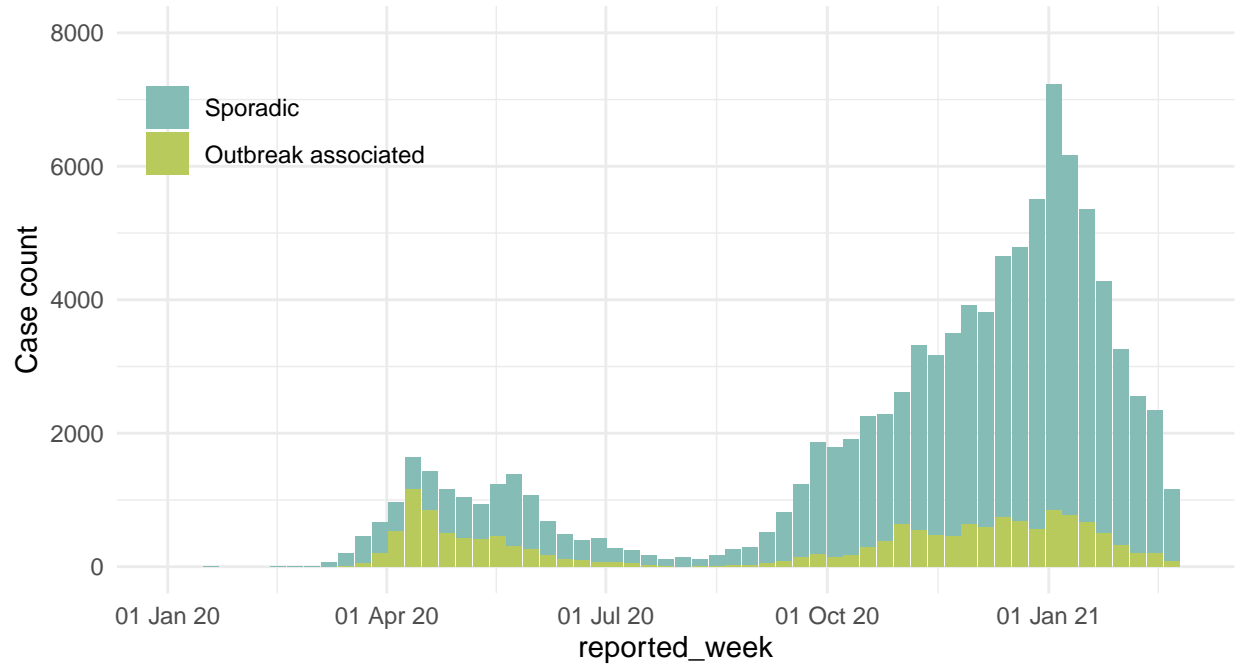


Created by: Kaiyue Wu for STA303/1002, U OF T
Source: Ontario Ministry of Health, Integrated Public Health Information System and CORES
Data as of February 24, 2021

Outbreak type

Cases by outbreak type and week in Toronto, Canada

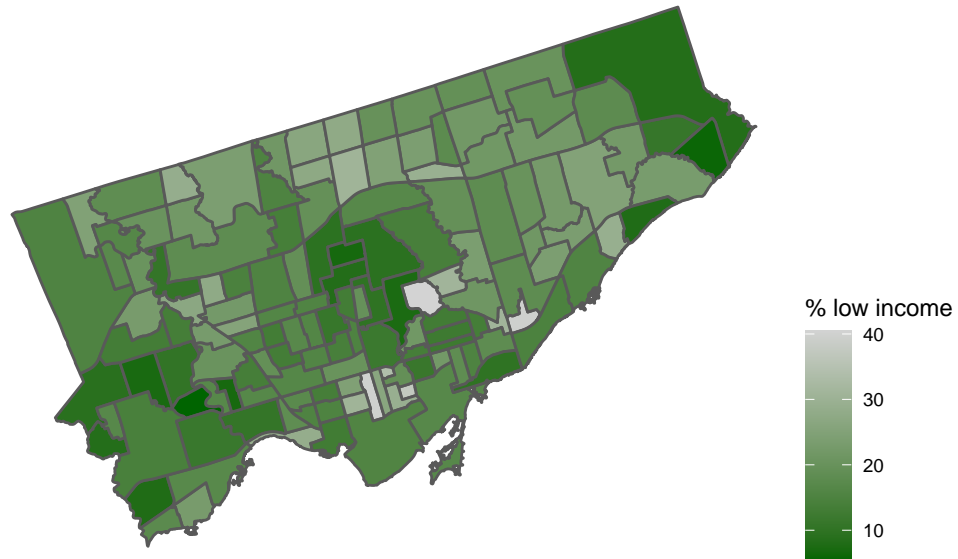
Confirmed and probable cases



Created by: Kaiyue Wu for STA303/1002, U OF T
Source: Ontario Ministry of Health, Integrated Public Health Information System and CORES
Data as of February 24, 2021

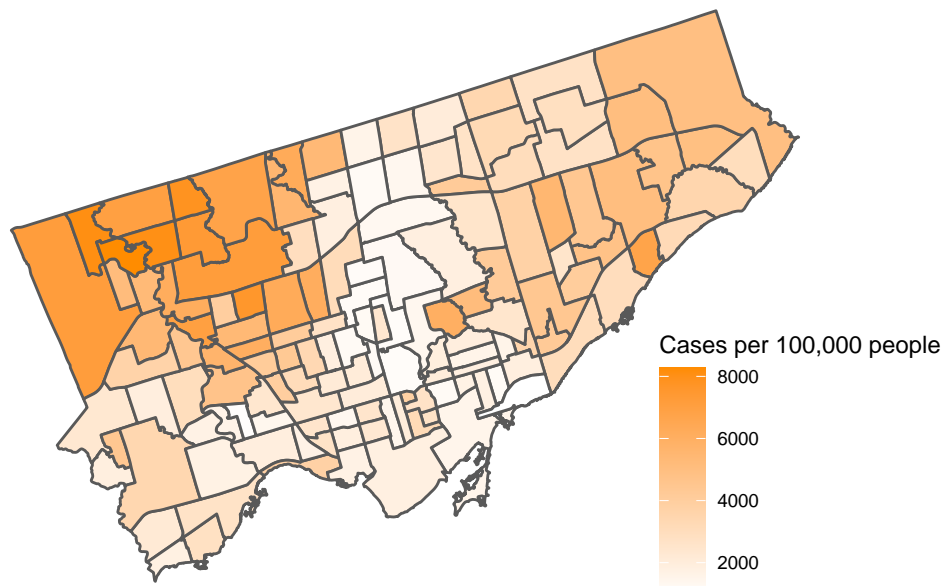
Neighbourhoods

Percentage of 18 to 64 year olds living in a low income family (2015)
Neighbourhoods of Toronto, Canada



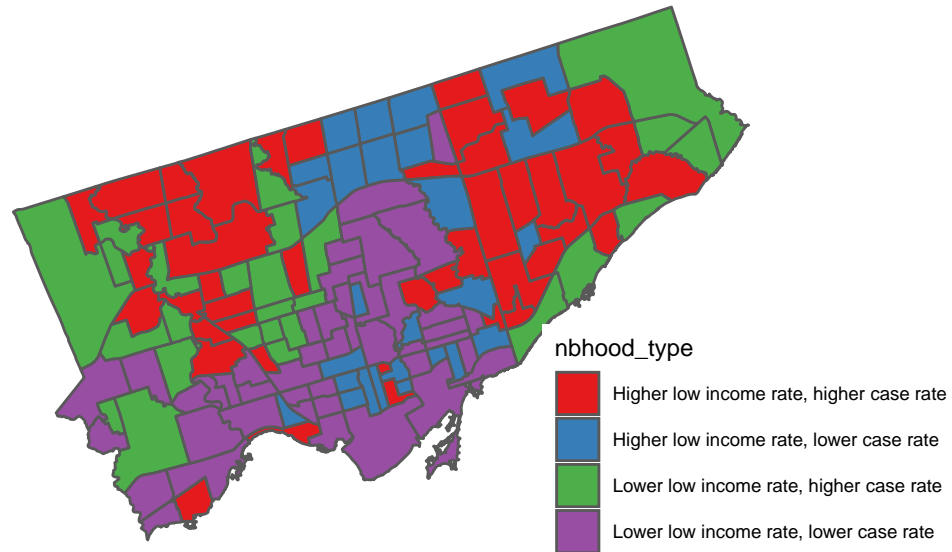
Created by: Kaiyue Wu for STA303/1002, U of T
Source: Census Profile 98-316-X2016001 via OpenData Toronto
Data as of February 24, 2021

COVID-19 CASES PER 100,000, by neighbourhood in Toronto, Canada



Created by: Kaiyue Wu for STA303/1002, U of T
Source: Ontario Ministry of Health, Integrated Public Health Information System and CORES
Data as of February 24, 2021

COVID-19 cases per 100,000, by neighbourhood in Toronto, Canada



Created by: Kaiyue Wu for STA303/1002, U of T
Income data source: Census Profile 98-316-X2016001 via OpenData Toronto
COVID data source: Ontario Ministry of Health, Integrated Public Health Information System and CORES
Data as of February 24, 2021

References

1. Toronto Public Health. COVID-19 Cases in Toronto. Retrieved from <https://open.toronto.ca/dataset/covid-19-cases-in-toronto/>
2. Liza Bolton. sta303_data_exploration_template. Retrieved from University of Toronto Quercus