









































**Table 1:**  
**2012 SCAG General Plan Land Use Codes - Legend**



Legend	Land Use Description
 Single Family Residential	1110 Single Family Residential
 Multi-Family Residential	1120 Multi-Family Residential
 Mobile Homes and Trailer Parks	1130 Mobile Homes and Trailer Parks
 Mixed Residential	1140 Mixed Residential 1100 Residential
 Rural Residential	1150 Rural Residential
 General Office	1210 General Office Use
 Commercial and Services	1200 General Commercial 1220 Retail and Commercial and Services 1221 Regional Shopping Center 1230 Other Commercial 1233 Hotels and Motels
 Facilities	1240 Public Facilities 1250 Special Use Facilities
 Education	1260 Education – K-12 1265 Education – College
 Military Installations	1270 Military Installations
 Industrial	1300 General Industrial 1310 Light Industrial 1311 Light Manufacturing, Assembly, and Industrial Services 1320 Heavy Industrial 1321 Heavy Manufacturing 1340 Wholesaling and Warehousing
 Transportation, Communications, and Utilities	1410 Transportation 1420 Communication Facilities 1430 Utility Facilities
 Mixed Commercial and Industrial	1500 Mixed Commercial and Industrial
 Mixed Residential and Commercial	1600 Mixed Residential and Commercial
 Open Space and Recreation	1810 Golf Courses 1820 Local Parks and Recreation 1830 State and National Parks and Recreation 1840 Cemeteries 1850 Wildlife Preserves and Sanctuaries 1860 Specimen Gardens and Arboreta 1870 Beach Parks 1880 Other Open Space and Recreation
 Vacant	1900 Urban Vacant 3000 Vacant
 Agriculture	2000 Agriculture
 Water	4000 Water

 Specific Plan	7777 Specific Plan
 Undevelopable or Protected Land	8888 Undevelopable or Protected Land
 Unknown	9999 Unknown

**Table 2:  
2012 SCAG Existing Land Use Codes - Legend**

Legend	Land Use Description
 Single Family Residential	1110 Single Family Residential 1111 High-Density Single Family Residential 1112 Low-Density Single Family Residential
 Multi-Family Residential	1120 Multi-Family Residential 1121 Mixed Multi-Family Residential 1122 Duplexes, Triplexes and 2- or 3-Unit Condominiums and Townhouses 1123 Low-Rise Apartments, Condominiums, and Townhouses 1124 Medium-Rise Apartments and Condominiums 1125 High-Rise Apartments and Condominiums
 Mobile Homes and Trailer Parks	1130 Mobile Homes and Trailer Parks 1131 Trailer Parks and Mobile Home Courts, High-Density 1132 Mobile Home Courts and Subdivisions, Low-Density
 Mixed Residential	1140 Mixed Residential 1100 Residential
 Rural Residential	1150 Rural Residential
 General Office	1210 General Office Use 1211 Low- and Medium-Rise Major Office Use 1212 High-Rise Major Office Use 1213 Skyscrapers
 Commercial and Services	1200 Commercial and Services 1220 Retail Stores and Commercial Services 1221 Regional Shopping Center 1222 Retail Centers (Non-Strip With Contiguous Interconnected Off-Street Parking) 1223 Retail Strip Development 1230 Other Commercial 1231 Commercial Storage 1232 Commercial Recreation 1233 Hotels and Motels
 Facilities	1240 Public Facilities 1241 Government Offices 1242 Police and Sheriff Stations 1243 Fire Stations 1244 Major Medical Health Care Facilities 1245 Religious Facilities 1246 Other Public Facilities 1247 Public Parking Facilities 1250 Special Use Facilities 1251 Correctional Facilities 1252 Special Care Facilities 1253 Other Special Use Facilities
 Education	1260 Educational Institutions 1261 Pre-Schools/Day Care Centers 1262 Elementary Schools 1263 Junior or Intermediate High Schools 1264 Senior High Schools 1265 Colleges and Universities 1266 Trade Schools and Professional Training Facilities
 Military Installations	1270 Military Installations 1271 Base (Built-up Area) 1272 Vacant Area 1273 Air Field 1274 Former Base (Built-up Area) 1275 Former Base Vacant Area 1276 Former Base Air Field
 Industrial	1300 Industrial 1310 Light Industrial 1311 Manufacturing, Assembly, and Industrial Services 1312 Motion Picture and Television Studio Lots 1313 Packing Houses and Grain Elevators 1314 Research and Development 1320 Heavy Industrial

	1321 Manufacturing 1322 Petroleum Refining and Processing 1323 Open Storage 1324 Major Metal Processing 1325 Chemical Processing 1330 Extraction 1331 Mineral Extraction - Other Than Oil and Gas 1332 Mineral Extraction - Oil and Gas 1340 Wholesaling and Warehousing
 Transportation, Communications, and Utilities	1400 Transportation, Communications, and Utilities 1410 Transportation 1411 Airports 1412 Railroads 1413 Freeways and Major Roads 1414 Park-and-Ride Lots 1415 Bus Terminals and Yards 1416 Truck Terminals 1417 Harbor Facilities 1418 Navigation Aids 1420 Communication Facilities 1430 Utility Facilities 1431 Electrical Power Facilities 1432 Solid Waste Disposal Facilities 1433 Liquid Waste Disposal Facilities 1434 Water Storage Facilities 1435 Natural Gas and Petroleum Facilities 1436 Water Transfer Facilities 1437 Improved Flood Waterways and Structures 1438 Mixed Utilities 1440 Maintenance Yards 1441 Bus Yards 1442 Rail Yards 1450 Mixed Transportation 1460 Mixed Transportation and Utility
 Mixed Commercial and Industrial	1500 Mixed Commercial and Industrial
 Mixed Residential and Commercial	1600 Mixed Residential and Commercial
 Open Space and Recreation	1800 Open Space and Recreation 1810 Golf Courses 1820 Local Parks and Recreation 1830 Regional Parks and Recreation 1840 Cemeteries 1850 Wildlife Preserves and Sanctuaries 1860 Specimen Gardens and Arboreta 1870 Beach Parks 1880 Other Open Space and Recreation
 Agriculture	2000 Agriculture 2100 Cropland and Improved Pasture Land 2110 Irrigated Cropland and Improved Pasture Land 2120 Non-Irrigated Cropland and Improved Pasture Land 2200 Orchards and Vineyards 2300 Nurseries 2400 Dairy, Intensive Livestock, and Associated Facilities 2500 Poultry Operations 2600 Other Agriculture 2700 Horse Ranches
 Vacant	3000 Vacant 3100 Vacant Undifferentiated 3200 Abandoned Orchards and Vineyards 3300 Vacant With Limited Improvements 3400 Beaches (Vacant) 1900 Urban Vacant
 Water	4000 Water 4100 Water, Undifferentiated 4200 Harbor Water Facilities 4300 Marina Water Facilities 4400 Water Within a Military Installation 4500 Area of Inundation (High Water)
 Under Construction	1700 Under Construction

 Undevelopable or Protected Land	8888 Undevelopable or Protected Land
 Unknown	9999 Unknown