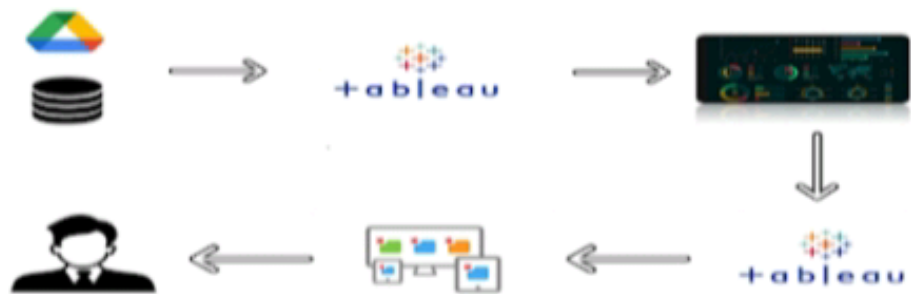
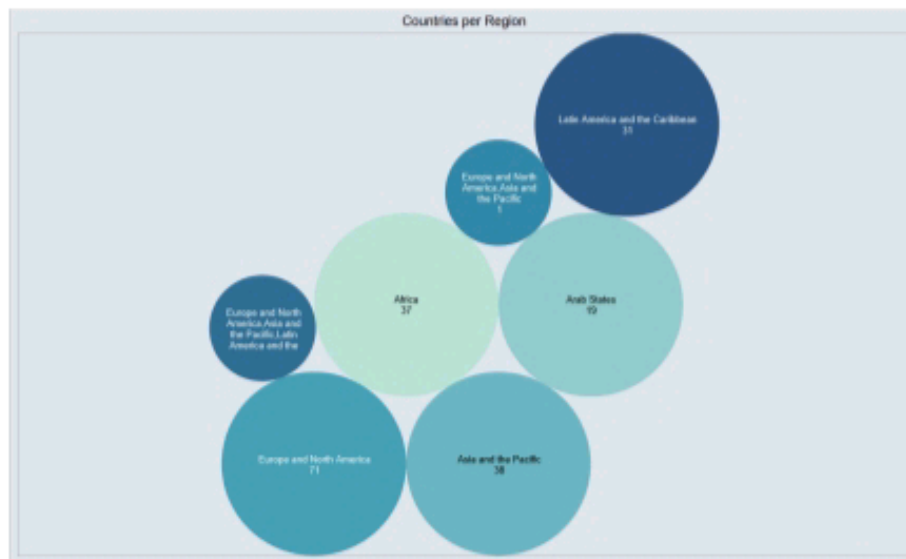


Technical Architecture:



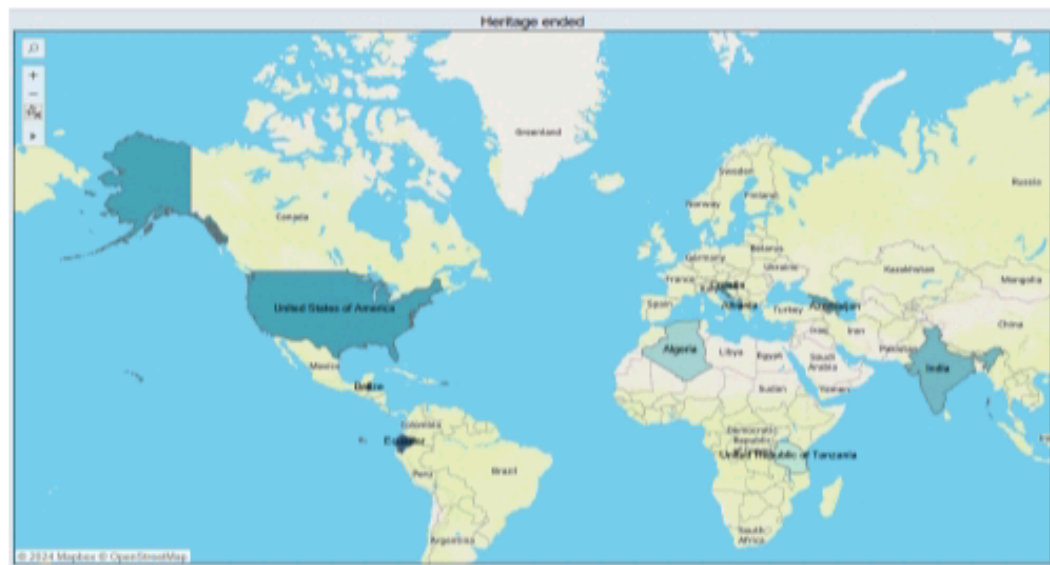
Activity 1.1: Countries per Region



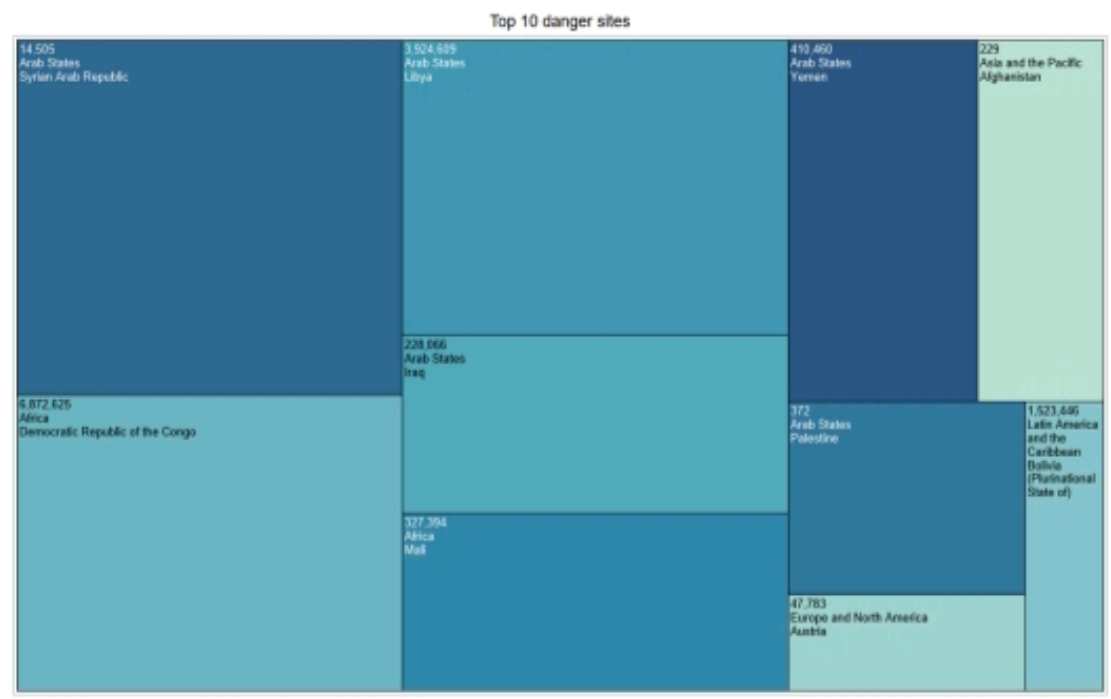
Activity 1.2: Top 10 regions by area



Activity 1.3: Regions by Heritage ended



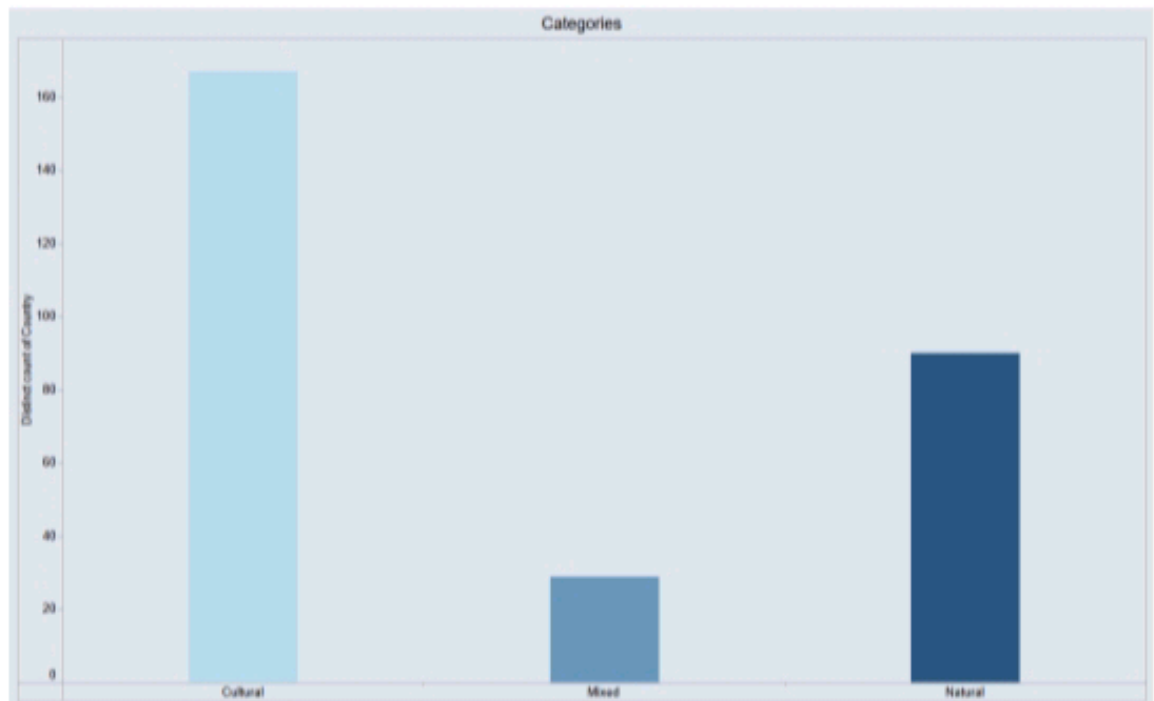
Activity 1.4 : Top 10 Danger Sites prone to Extinction



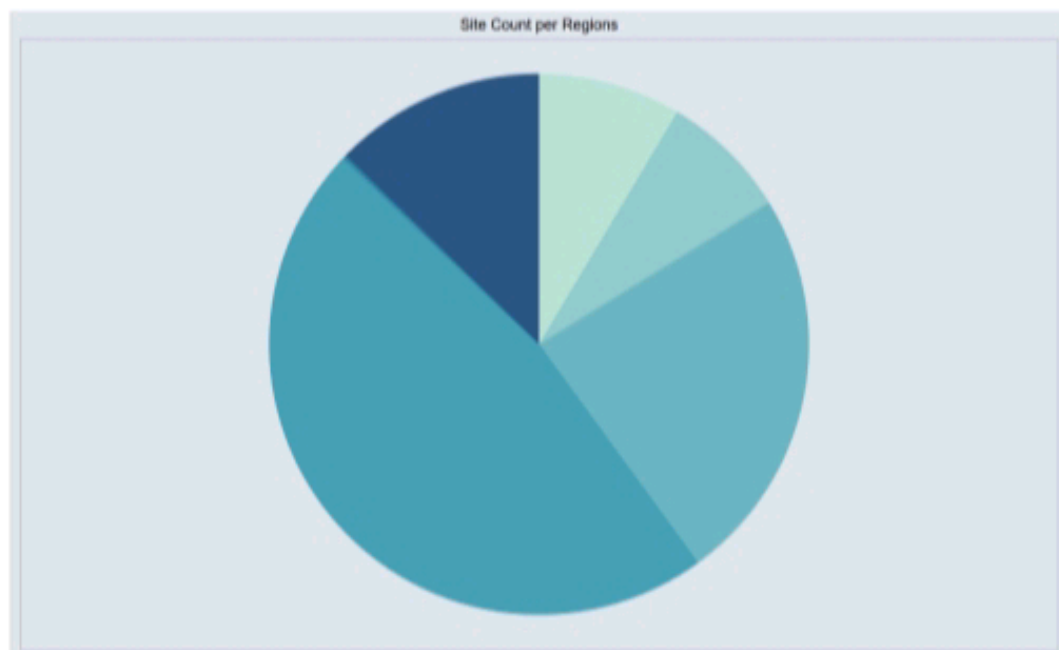
Activity 1.5 : Year Forecasting of Heritages



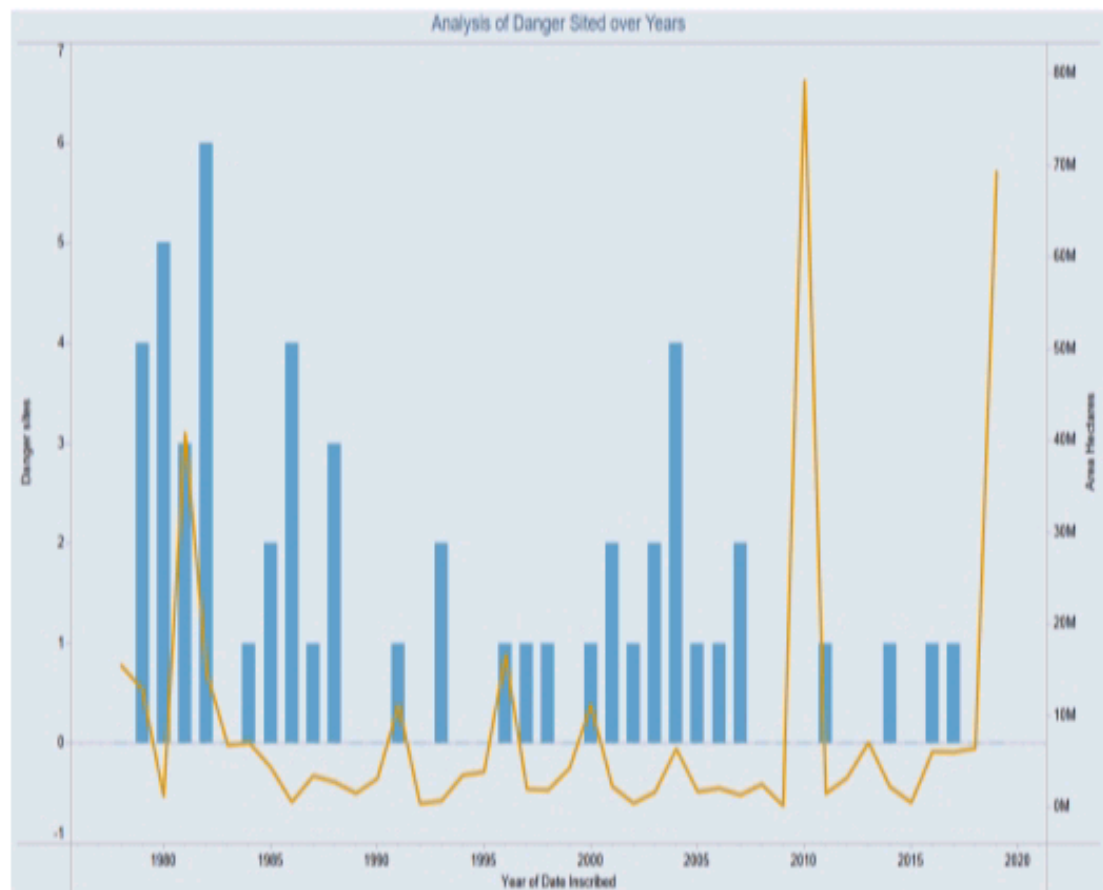
Activity 1.6 : Categories by sites count



Activity 1.7 : Site Count per Region



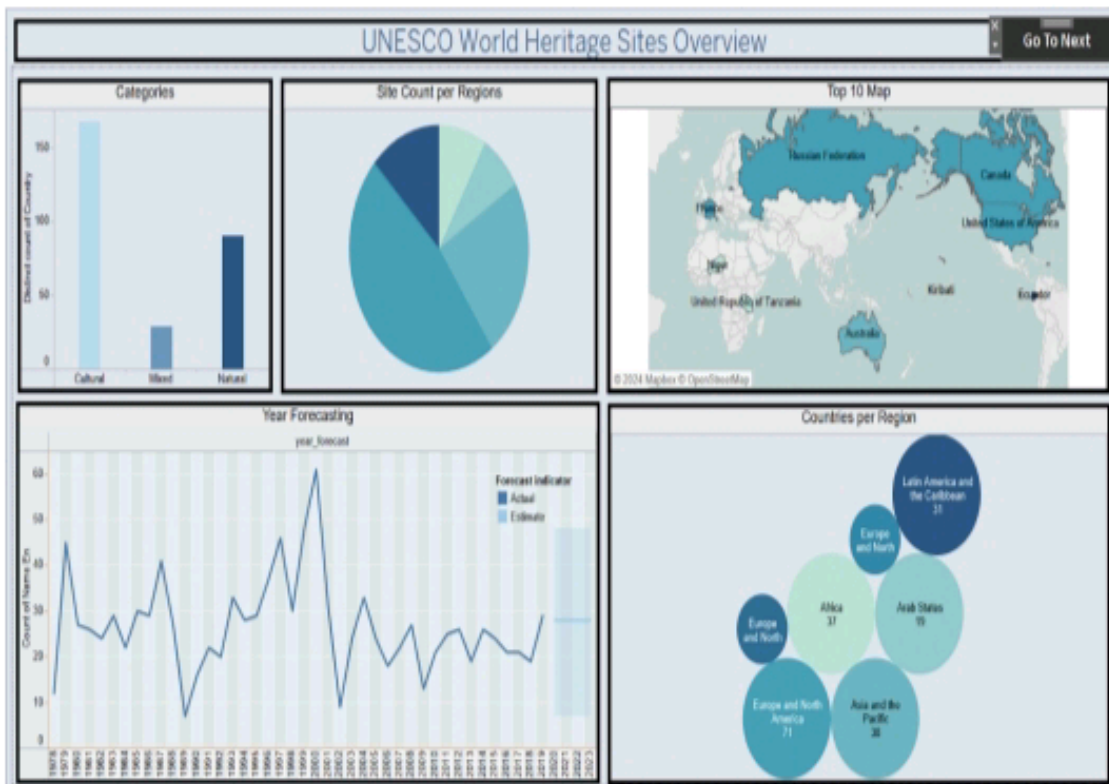
Activity 1.8 : Analysis of Danger sites and Area of heritages

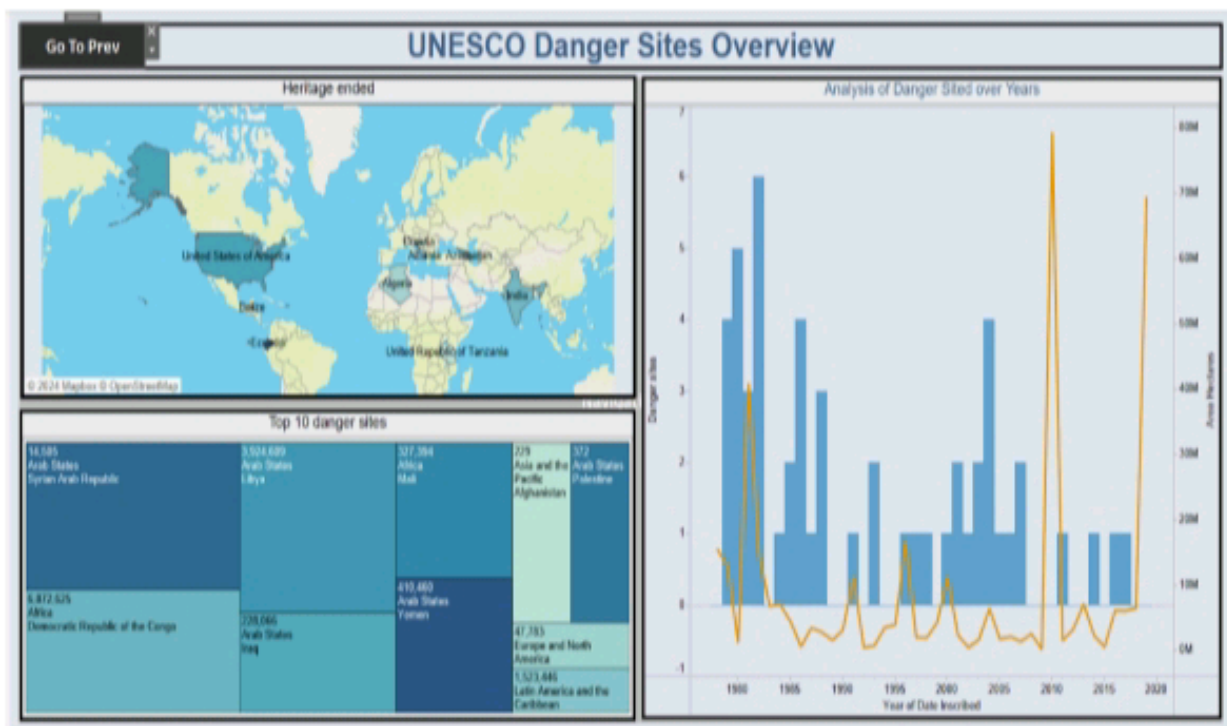


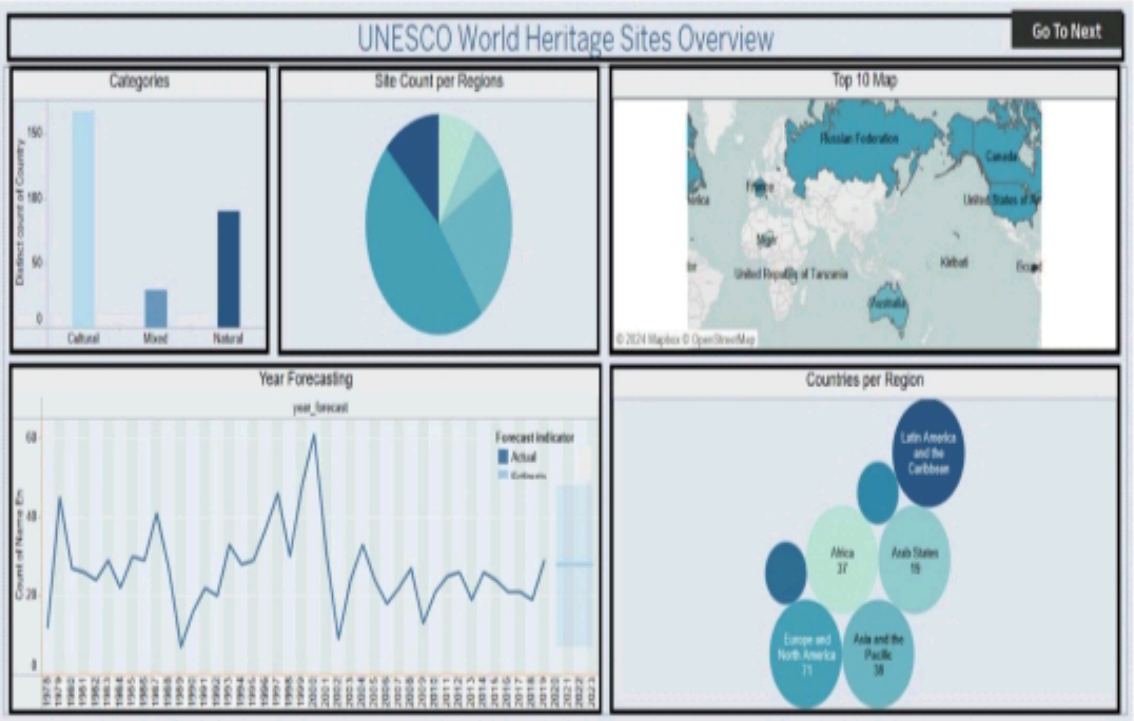
Note: All the above visualizations were explained in the link mentioned above.

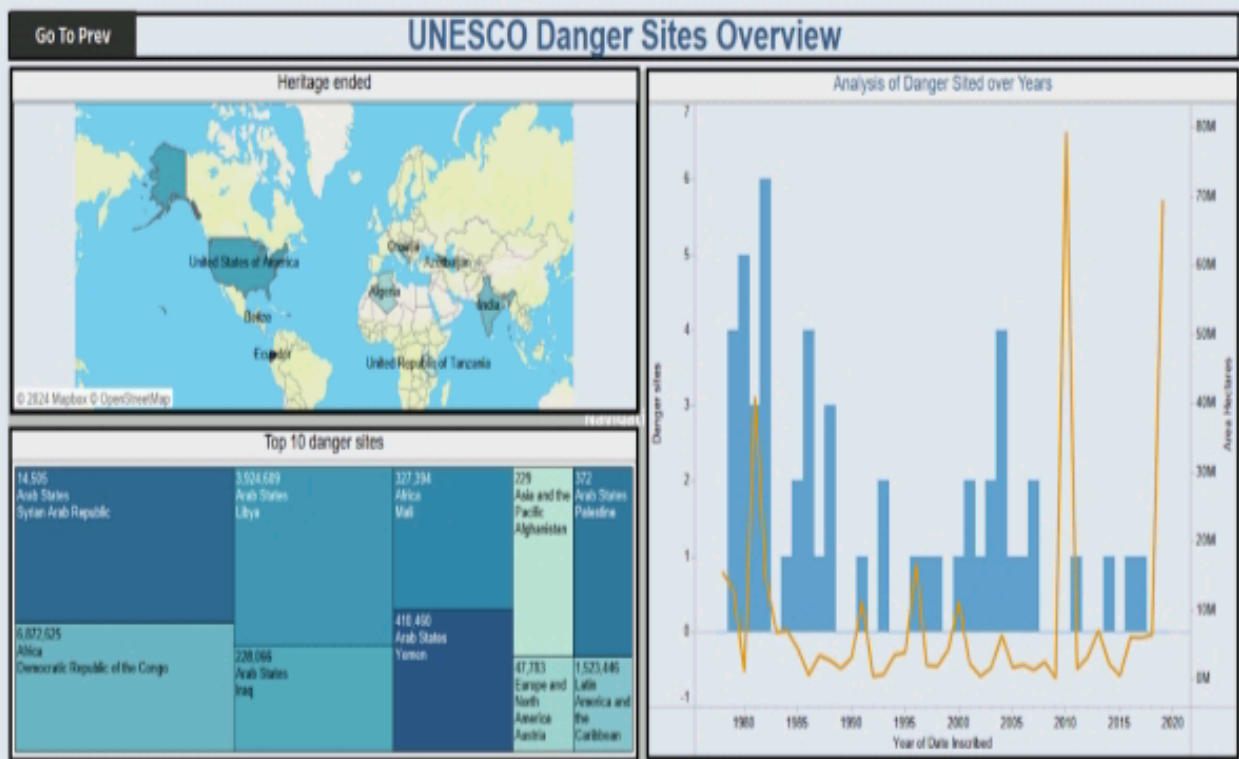
Dashboard 1: UNESCO World Heritage Site Overview

Link: <https://drive.google.com/file/d/1wQb6BoHlFT3wyKEEBcMeSTBEzoHAMjk/view?usp=sharing>

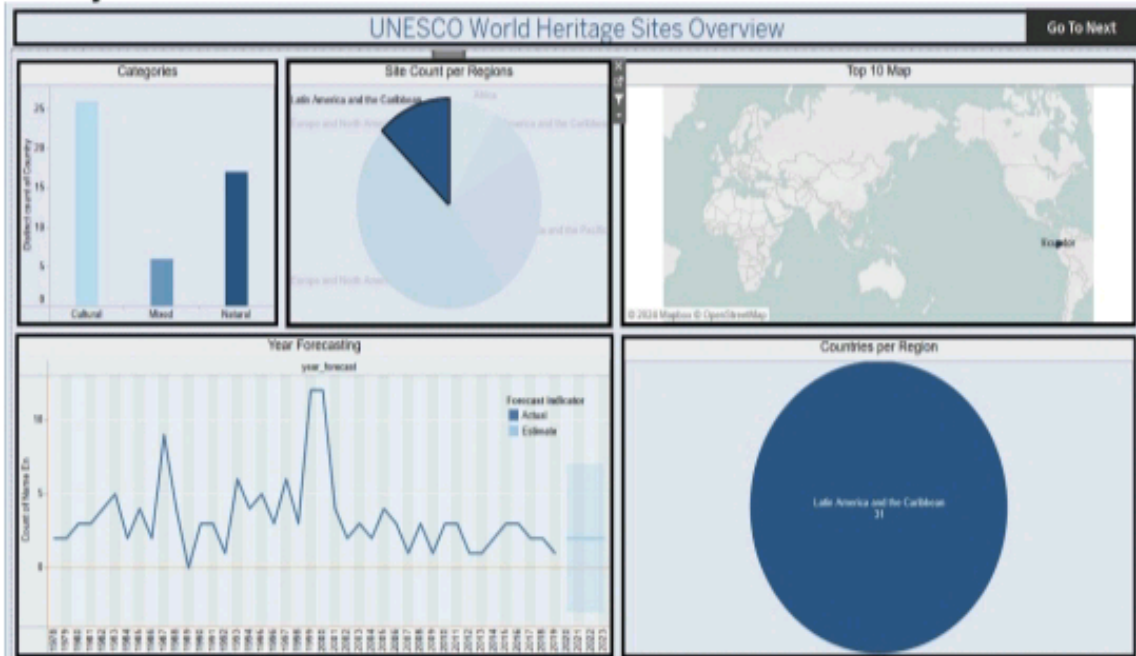




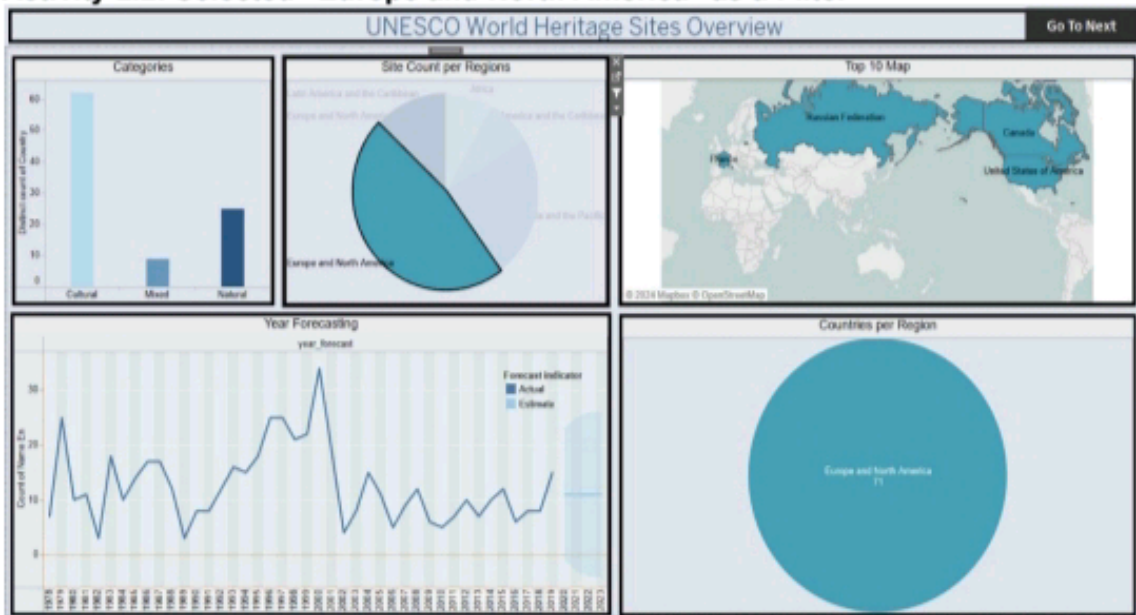




Activity 2.1: Selected "Latin America" as a filter.



Activity 2.2: Selected "Europe and North America" as a Filter



UNESCO Danger Sites Overview

