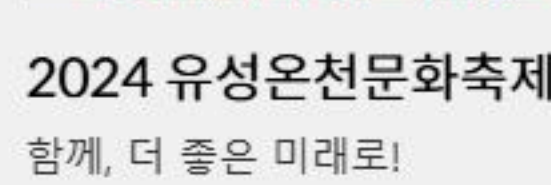


A whimsical map of the Gyeongju area in Seoul, South Korea. The map is represented by a winding line with several circular icons placed along it. The icons contain the following text from top to bottom: '유치고' (Yuchigo), '옛종남도청' (Eetjongnamdocheong), '옛신곡다방' (Eetshinokdabang), '소나무골목역시장' (Sonamugolmokyeokjishang), '백련문화마을' (Baekryeonmunhwa-ma-eul), and '옛경기체육회관' (Eetgyeonggiseughwigwan). Between the 'Eetshinokdabang' and 'Sonamugolmokyeokjishang' icons, there are two cartoon characters: a pink one with a star on its head and a yellow one with a star on its head. There are also decorative clouds and a star symbol on the map.



- ▶ 공연/전시 안내

2022 아침을 여는 클래식 [클라리네티스트 윤영대] -2022-02-04

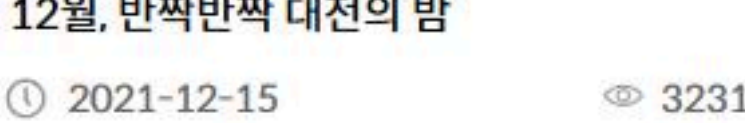
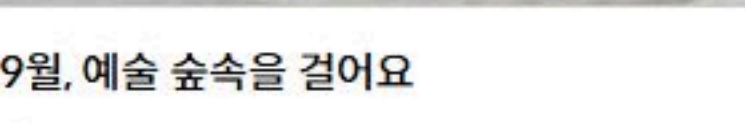
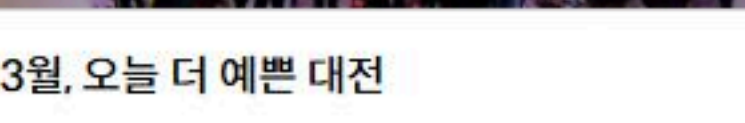


(35242) 대전광역시 서구 둔산로 100 / 콜센터(042) 120

가이저 넘치리바치 | 역사저 넘치리기기 오여, 과리바치

Copyright 2022 © DAEJEON METROPOLITAN CITY. All rights reserved.

이달의 테마여행



(35242) 대전광역시 서구 둔산로 100 / 콜센터(042) 120