

2335 Leslie St
to 24275 12 Mile Rd

7 stops


1 hr 42 min
66.7 miles


Est fuel cost: \$7.11 ?
IRS reimbursement: \$37.35


9 min (4.46 miles)
2335 Leslie St to 1231 W State Fair





2335 Leslie St
Detroit, MI


- 


Start out going northeast on Leslie St toward Montville Pl.
- Then 0.01 miles
- 

Take the 1st left onto Montville Pl.
- Then 0.06 miles
- 

Turn right onto Glendale St.
- Then 0.25 miles
- 

Turn left onto Rosa Parks Blvd.
- Then 0.22 miles
- 

Turn right onto W Davison.
- Then 0.14 miles
- 


W Davison becomes Davison Fwy/M-8 E.
- Then 0.49 miles
- 

Take the exit toward Woodward Ave/M-1.

Then 0.35 miles

 Merge onto W Davison.

Then 0.05 miles

 Turn left onto Woodward Ave/Woodward Avenue-Automotive Heritage Trail/M-1.

Then 2.79 miles

 Turn right onto W State Fair.


Then 0.09 miles

 1231 W STATE FAIR is on the right.

10 min (4.94 miles)
1231 W State Fair to 19643 Stotter St

 **1231 W State Fair**
Highland Park,MI


#514 ernestine pitts (313)369-9444 blood and ua - tim gates

 Start out going east on W State Fair toward Ralston St.


Then 1.79 miles

 W State Fair becomes E Outer Dr.


Then 2.90 miles

 Turn right onto Spencer St.

Then 0.16 miles

 Turn left onto E Lantz St.

Then 0.05 miles

 Turn left onto Stotter St.

Then 0.04 miles

 19643 STOTTER ST is on the left.

12 min (7.08 miles)

19643 Stotter St to 9151 Whittier St

 **19643 Stotter St**
Detroit, MI

Mary Hervey 313-282-4773 blood and ua - tim gates

 Start out going north on Stotter St toward E Outer Dr.


Then 0.11 miles

 Turn right onto E Outer Dr.


Then 1.91 miles

 E Outer Dr becomes Conner St.


Then 2.20 miles

 Turn slight left.


Then 0.06 miles

 Take the 1st left onto Conner St.

Then 0.08 miles

 Merge onto I-94 E.


Then 2.04 miles

 **EXIT** Take EXIT 222B toward Harper Ave.


Then 0.18 miles

 Merge onto Edsel Ford Fwy.

Then 0.05 miles

 Turn slight right onto Harper Ave.

Then 0.34 miles

 Turn left onto Whittier St.

Then 0.11 miles

 9151 WHITTIER ST is on the left.


20 min (14.08 miles)
9151 Whittier St to 9200 W Vernor Hwy

 **9151 Whittier St**
Detroit,MI


#14 veronica gems (313)420-9851 blood and uds - tussy mathews np

 Start out going southeast on Whittier St toward Evanston Ave.


Then 0.03 miles

 Take the 1st right onto Evanston Ave.

Then 0.03 miles

 Merge onto I-94 W via the ramp on the left.


Then 11.16 miles

 **EXIT** Take EXIT 211B toward Cecil Ave/Central Ave.

Then 0.18 miles

 Merge onto W Edsel Ford Fwy.

Then 0.27 miles

 Turn left onto Central St.

Then 1.57 miles

 Turn right onto W Vernor Hwy.

Then 0.84 miles

 9200 W VERNOR HWY.

17 min (11.81 miles)
9200 W Vernor Hwy to 14803 Whitcomb St

 **9200 W Vernor Hwy**
Detroit,MI


#126 george koski 3138432129 blood - first care solutions

 Start out going southwest on W Vernor Hwy toward Riverside.


Then 0.35 miles

 Turn right onto Dix Ave.


Then 0.47 miles

 Dix Ave becomes Dix St.

Then 0.51 miles

 Turn left onto Lonyo St.


Then 1.14 miles

 Merge onto I-94 E.

Then 2.38 miles

 Merge onto I-96 W via EXIT 213B toward Lansing.


Then 3.98 miles

 Merge onto I-96 (LOCAL) W.

Then 1.14 miles

 Take EXIT 185 toward Gd River Ave/Schaefer Hwy.

Then 0.23 miles

 Merge onto I 96 Service Dr.

Then 0.13 miles

 Turn slight right onto Grand River Ave/M-5.

Then 1.12 miles

 Turn right onto Whitcomb St.

Then 0.35 miles

 14803 WHITCOMB ST is on the left.

21 min (16.31 miles)
14803 Whitcomb St to 24290 Farmington Rd

 **14803 Whitcomb St**
Detroit,MI

Kelly Bazzi Sandra Dul (313)736-7636 blood - delva

 Start out going north on Whitcomb St toward Chalfonte St.

Then 0.32 miles

↩ Turn left onto Fenkell St.

Then 1.11 miles

↪ Turn right onto Southfield Fwy.

Then 0.09 miles

⬆⬆ Merge onto M-39 N via the ramp on the left.

Then 3.88 miles

⬆⬆ Merge onto M-10 N via EXIT 16 on the left toward Lansing/I-696 W.

Then 4.28 miles

⬆⬆ Merge onto I-696 W via EXIT 18C on the left toward Lansing.

Then 3.35 miles

^{EXIT} ↘ Take the Orchard Lake Rd exit, EXIT 5, toward Farmington Hills.

Then 0.42 miles

↩ Turn left onto Orchard Lake Rd.

Then 0.91 miles

↪ Turn right onto W 11 Mile Rd.

Then 0.99 miles

↩ Turn left onto Farmington Rd.

Then 0.96 miles



24290 FARMINGTON RD is on the left.

10 min (8.02 miles)

24290 Farmington Rd to 24275 12 Mile Rd



24290 Farmington Rd

Farmington Hills, MI

mary zeamak 2485796707 blood- dr daniliuc



Start out going south on Farmington Rd toward W 10 Mile Rd.

Then 0.07 miles



Take the 1st left onto W 10 Mile Rd.

Then 0.90 miles



Turn left onto Orchard Lake Rd.

Then 1.62 miles



Merge onto I-696 E toward Detroit.

Then 3.16 miles



Merge onto M-10 S via EXIT 8 toward Lodge Fwy/Telegraph Rd/US-24.

Then 0.97 miles



Merge onto Telegraph Rd/US-24 N via EXIT 18A.

Then 1.20 miles



Turn right onto W 12 Mile Rd.

Then 0.12 miles



24275 12 MILE RD is on the right.



24275 12 Mile Rd
Southfield, MI

