

London Reported Crimes Dashboard

2021

Year

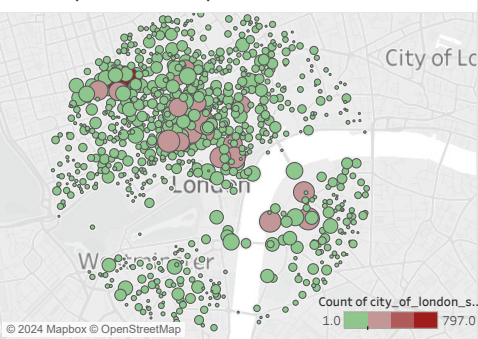
All

Location

All

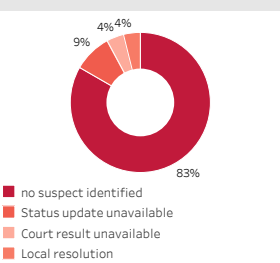
Crime type

Crimes Reported Cluster Map

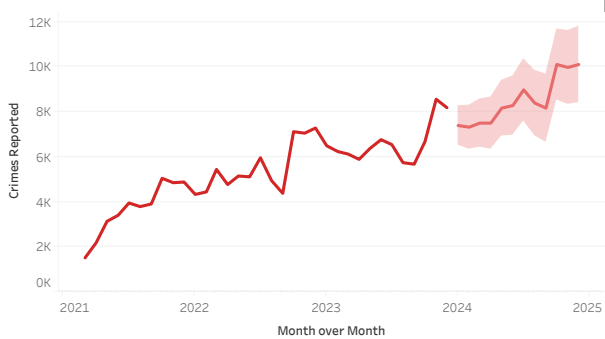


Total Crimes Reported
36,648

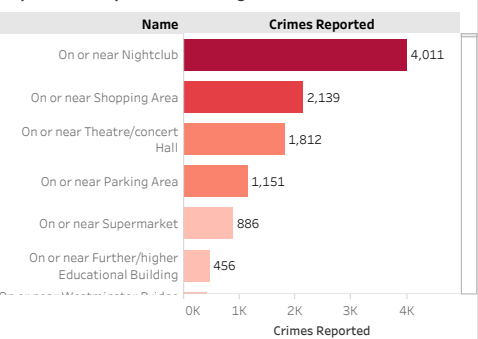
Status



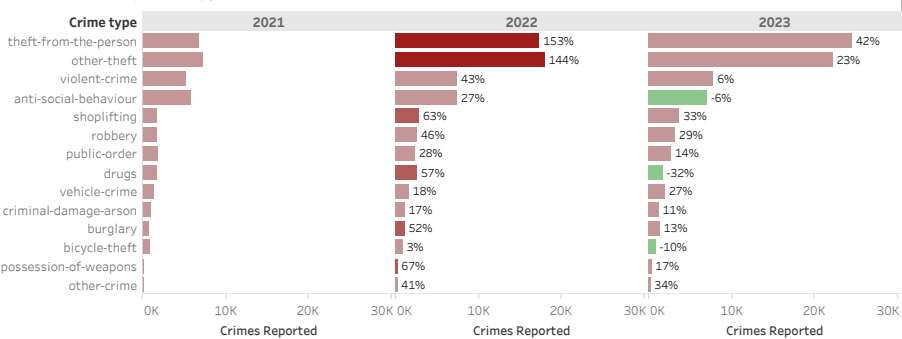
Crimes Trend Over the months and Future Forecasat



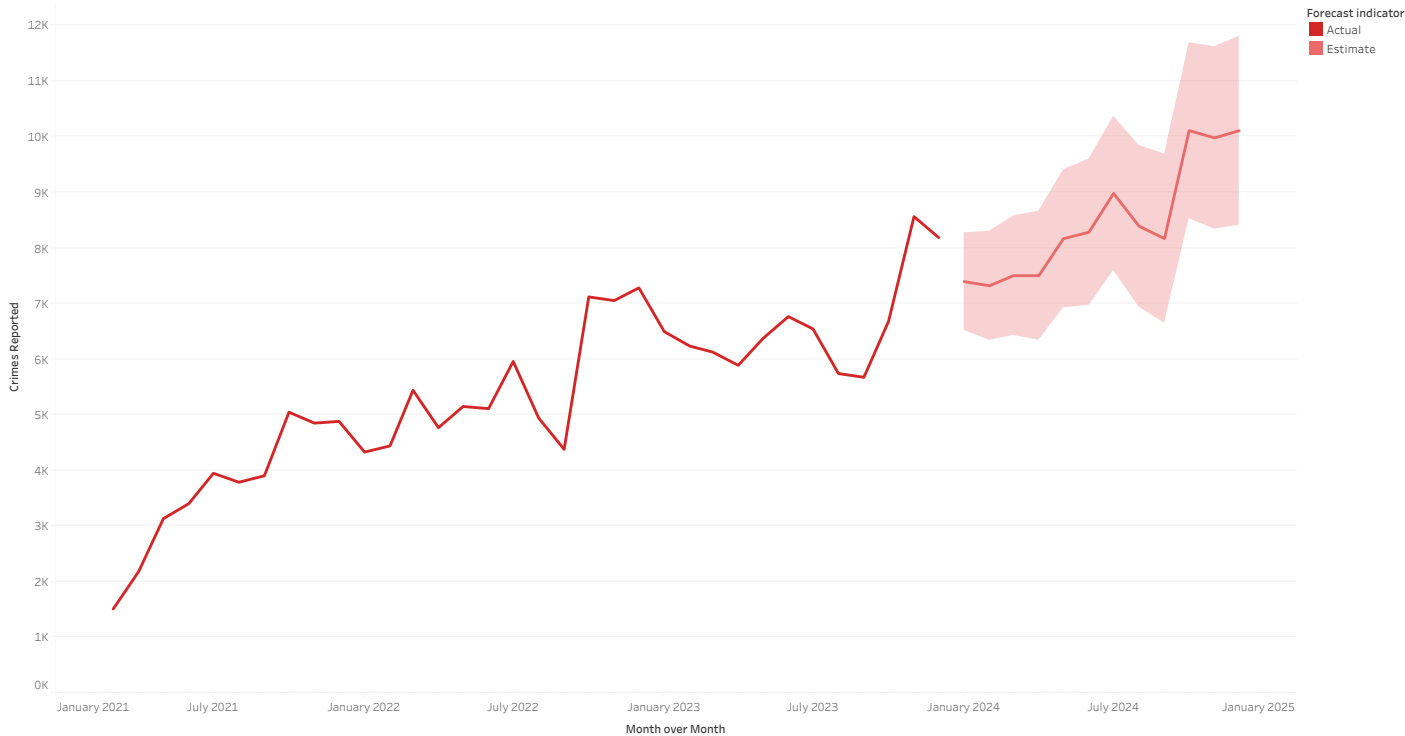
Top 10 Most Reported Crime Neighbourhoods



YoY Crime Trend by Crime Type

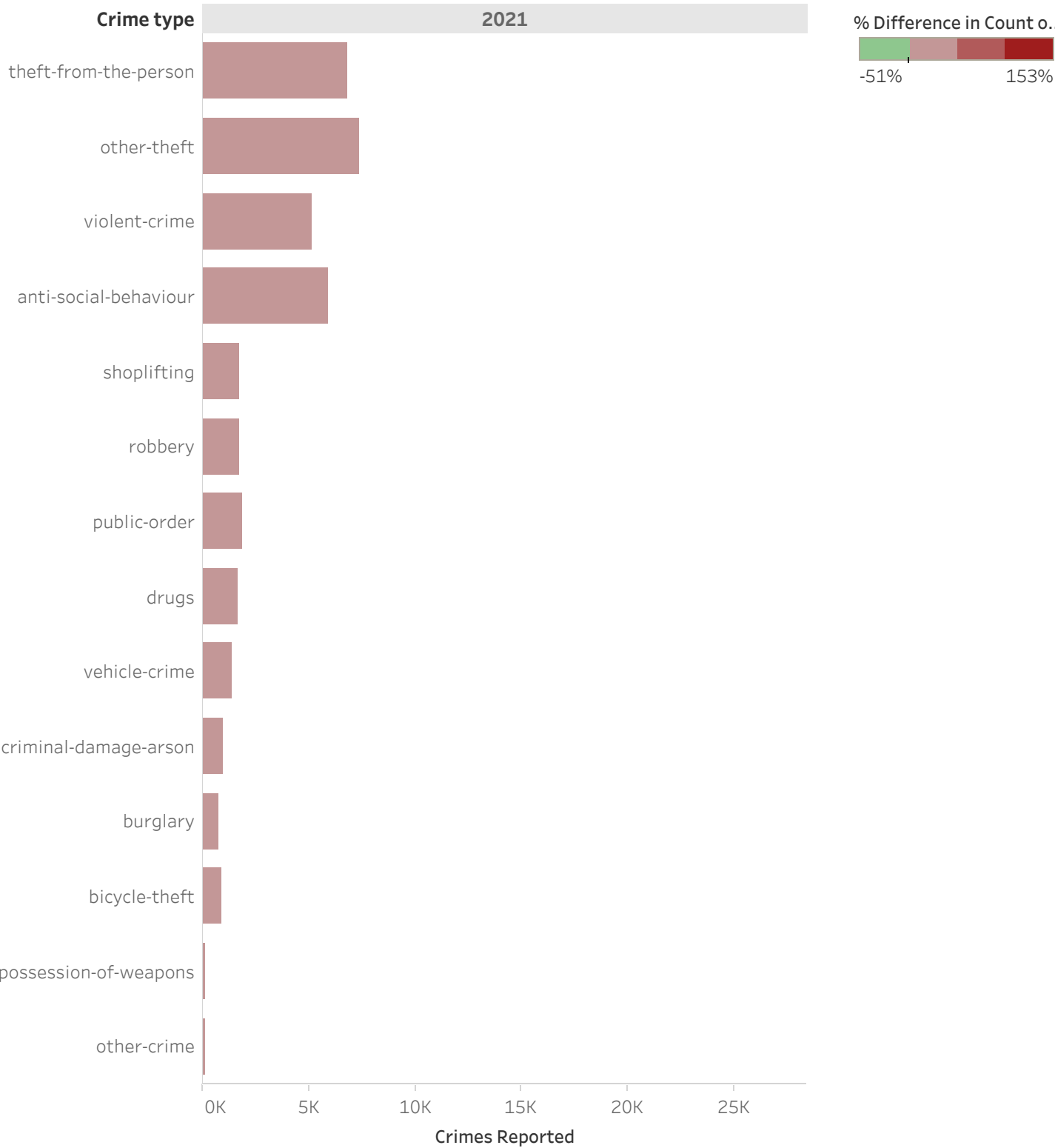


Crimes Trend Over the months and Future Forecasat



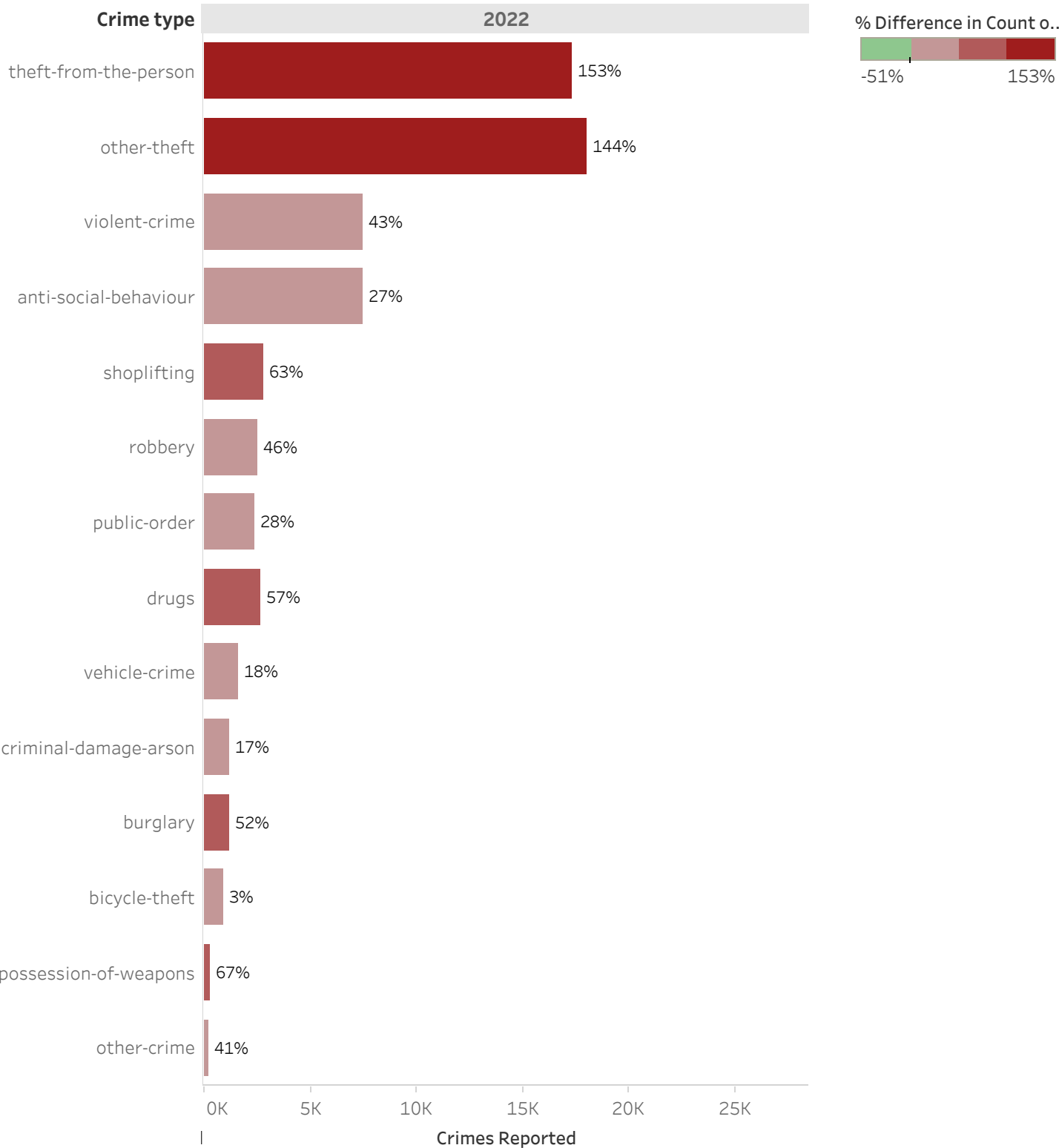
The trend of count of city_of_london_street_crime_data1 (actual & forecast) for Month Month. Color shows details about Forecast indicator. The data is filtered on Name and Crime type. The Name filter keeps 721 of 721 members. The Crime type filter keeps 14 of 14 members.

YoY Crime Trend by Crime Type



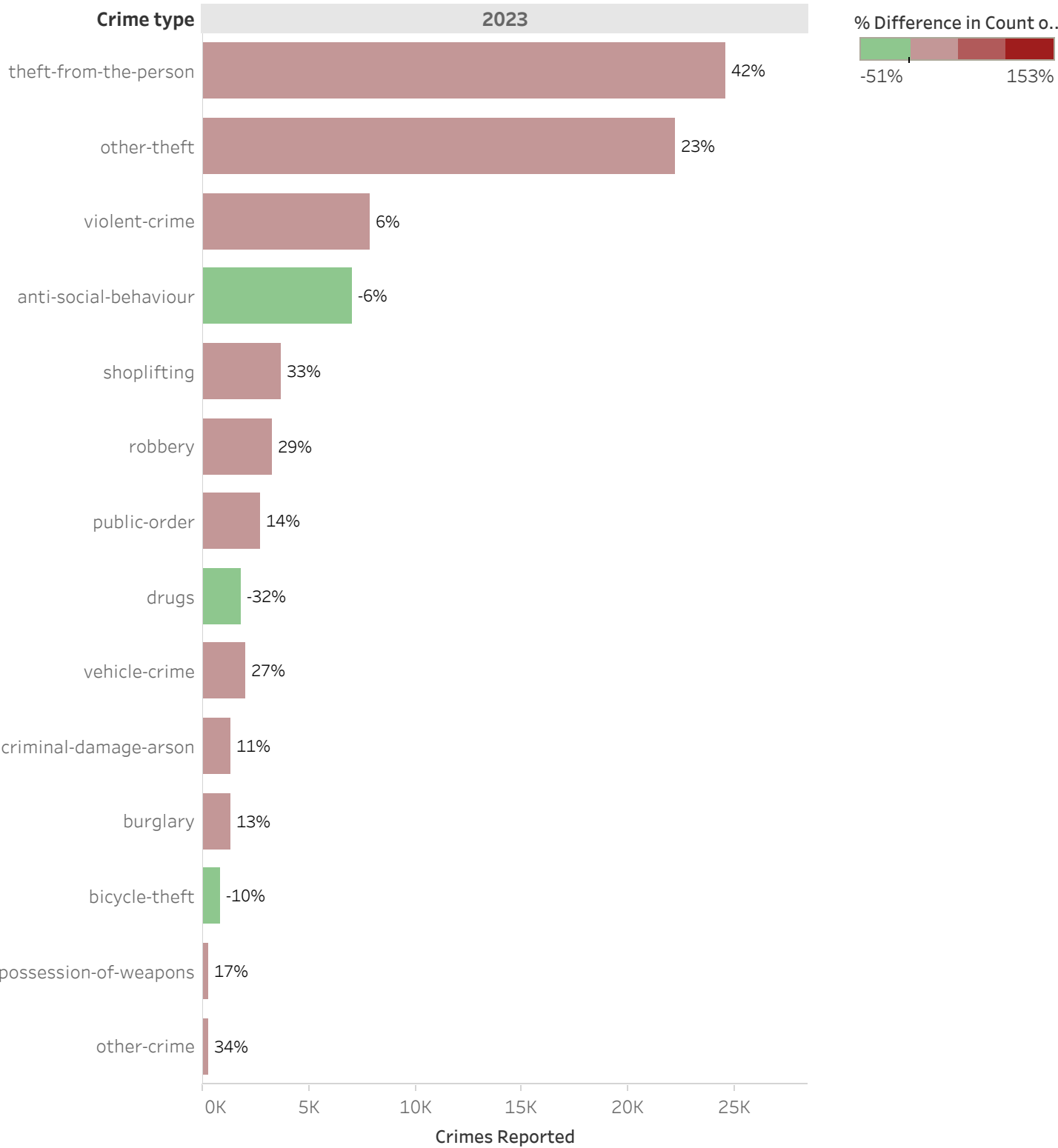
Count of city_of_london_street_crime_data1 for each Crime type broken down by Month Year. Color shows % Difference in Count of city_of_london_street_crime_data1. The marks are labeled by % Difference in Count of city_of_london_street_crime_data1. The data is filtered on Name, which keeps 721 of 721 members. The view is filtered on Crime type, which keeps 14 of 14 members.

YoY Crime Trend by Crime Type



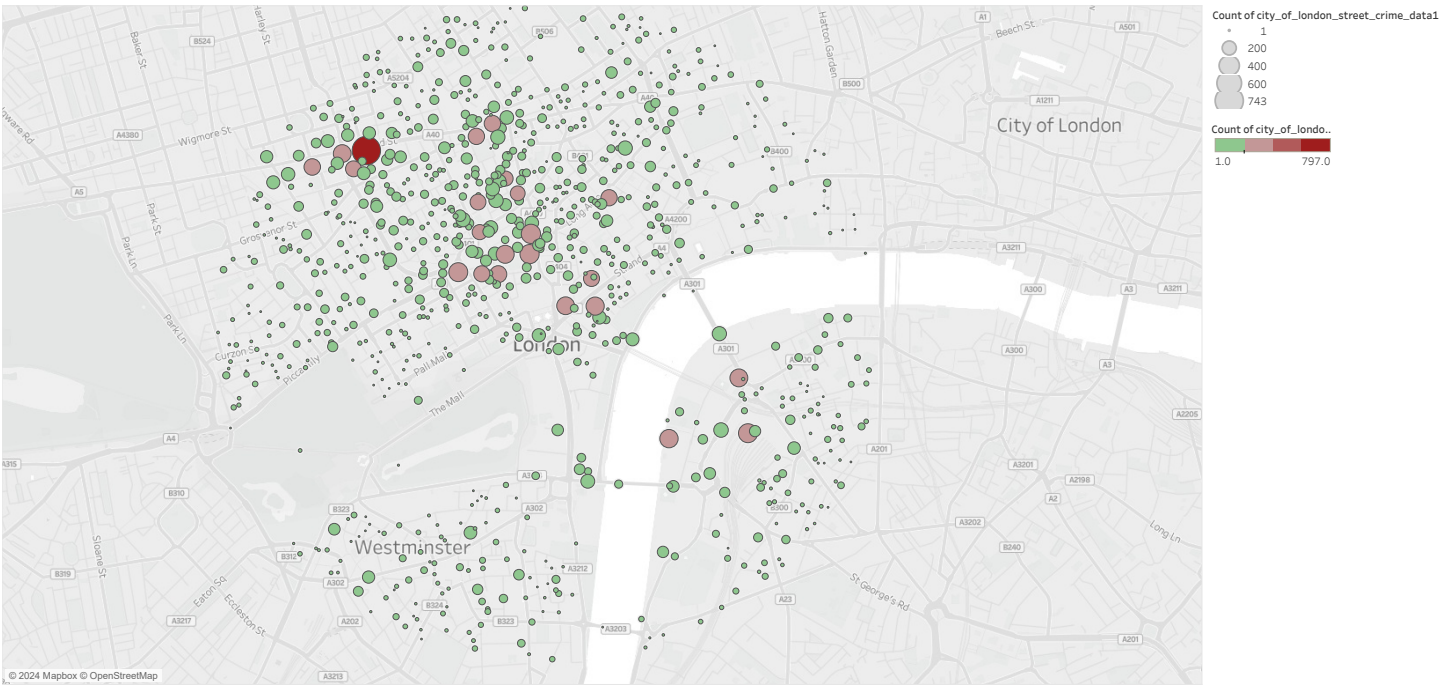
Count of city_of_london_street_crime_data1 for each Crime type broken down by Month Year. Color shows % Difference in Count of city_of_london_street_crime_data1. The marks are labeled by % Difference in Count of city_of_london_street_crime_data1. The data is filtered on Name, which keeps 721 of 721 members. The view is filtered on Crime type, which keeps 14 of 14 members.

YoY Crime Trend by Crime Type



Count of city_of_london_street_crime_data1 for each Crime type broken down by Month Year. Color shows % Difference in Count of city_of_london_street_crime_data1. The marks are labeled by % Difference in Count of city_of_london_street_crime_data1. The data is filtered on Name, which keeps 721 of 721 members. The view is filtered on Crime type, which keeps 14 of 14 members.

Crimes Reported Cluster Map



Map based on Longitude and Latitude. Color shows count of city_of_london_street_crime_data1. Size shows count of city_of_london_street_crime_data1. Details are shown for Name. The data is filtered on Month Year and Crime type. The Month Year filter keeps 2021. The Crime type filter keeps 14 of 14 members. The view is filtered on Name, which keeps 721 of 721 members.

Status

Last Outcome

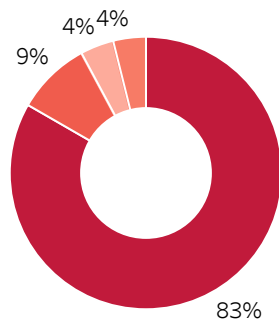
- no suspect identified
- Status update unavailable
- Court result unavailable
- Local resolution

Sum of 0 and sum of 0. For pane Sum of 0: Color shows details about Last Outcome. The marks are labeled by % of Total Count of city_of_london_street_crime_data1. The data is filtered on Month Year, Name and Crime type. The Month Year filter keeps 2021. The Name filter keeps 721 of 721 members. The Crime type filter keeps 14 of 14 members. The view is filtered on Last Outcome, which keeps Court result unavailable, no suspect identified, Local resolution, Status update unavailable and Under investigation.

Status

Last Outcome

- no suspect identified
- Status update unavailable
- Court result unavailable
- Local resolution



Sum of 0 and sum of 0. For pane Sum of 0: Color shows details about Last Outcome. The marks are labeled by % of Total Count of city_of_london_street_crime_data1. The data is filtered on Month Year, Name and Crime type. The Month Year filter keeps 2021. The Name filter keeps 721 of 721 members. The Crime type filter keeps 14 of 14 members. The view is filtered on Last Outcome, which keeps Court result unavailable, no suspect identified, Local resolution, Status update unavailable and Under investigation.

Status

Last Outcome

- no suspect identified
- Status update unavailable
- Court result unavailable
- Local resolution

Sum of 0 and sum of 0. For pane Sum of 0: Color shows details about Last Outcome. The marks are labeled by % of Total Count of city_of_london_street_crime_data1. The data is filtered on Month Year, Name and Crime type. The Month Year filter keeps 2021. The Name filter keeps 721 of 721 members. The Crime type filter keeps 14 of 14 members. The view is filtered on Last Outcome, which keeps Court result unavailable, no suspect identified, Local resolution, Status update unavailable and Under investigation.

Total Crimes Reported

Count of city_of_london_street_crime_data1. The data is filtered on Month Year, Name and Crime type. The Month Year filter keeps 2021. The Name filter keeps 721 of 721 members. The Crime type filter keeps 14 of 14 members.

Total Crimes Reported

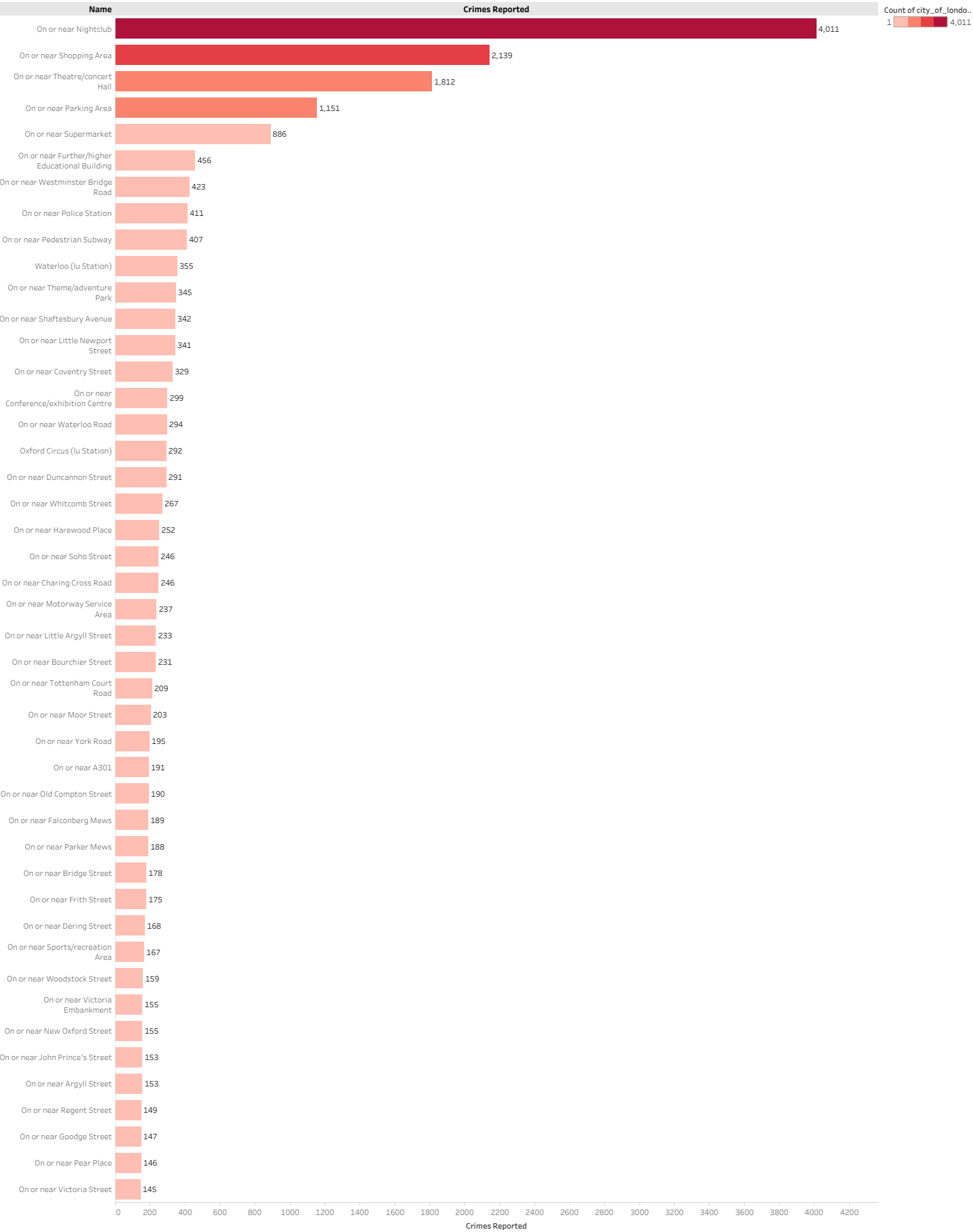
36,648

Count of city_of_london_street_crime_data1. The data is filtered on Month Year, Name and Crime type. The Month Year filter keeps 2021. The Name filter keeps 721 of 721 members. The Crime type filter keeps 14 of 14 members.

Total Crimes Reported

Count of city_of_london_street_crime_data1. The data is filtered on Month Year, Name and Crime type. The Month Year filter keeps 2021. The Name filter keeps 721 of 721 members. The Crime type filter keeps 14 of 14 members.

Top 10 Most Reported Crime Neighbourhoods



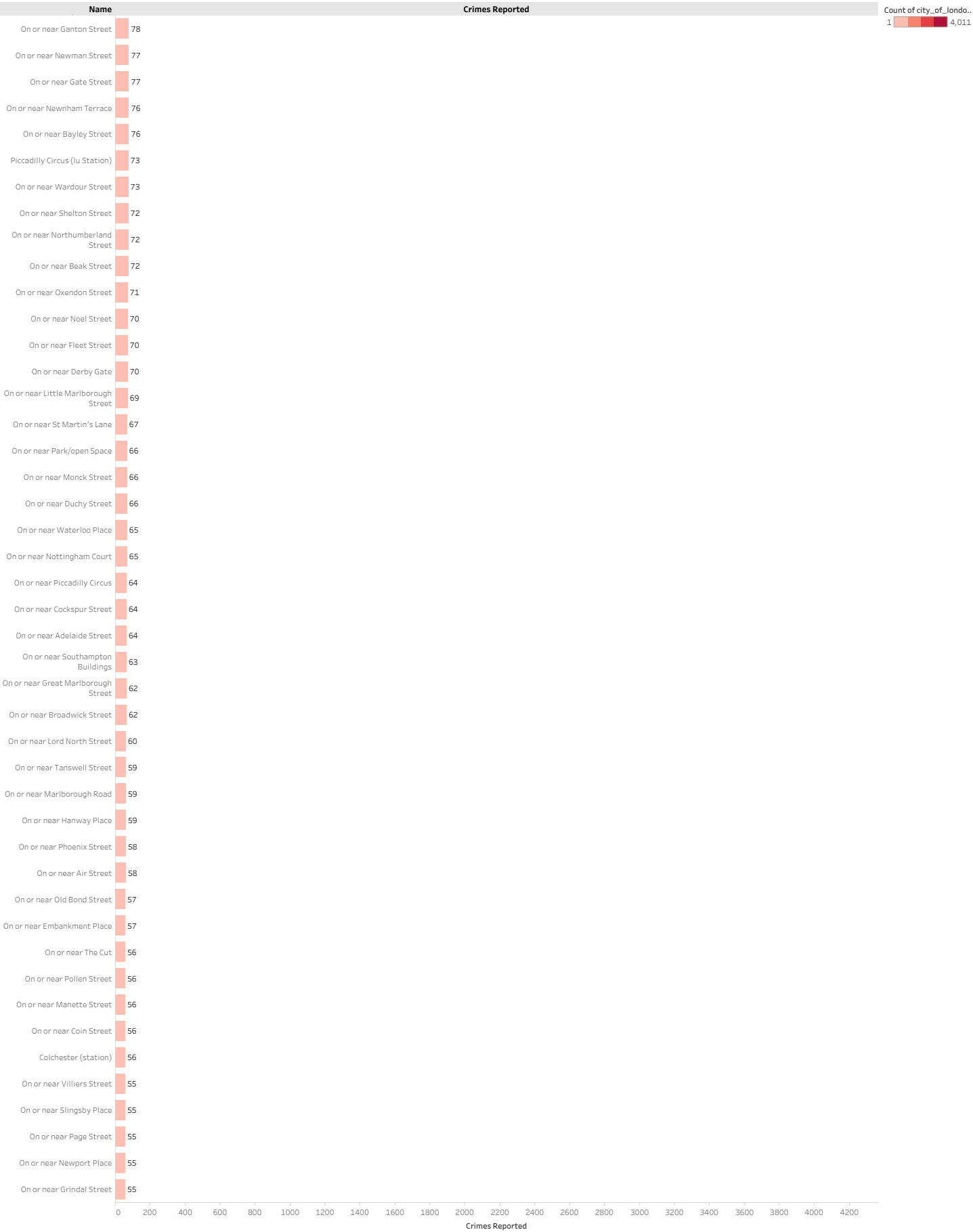
Count of city_of_london_street_crime_data1 for each Name broken down by "Crimes Reported". Color shows count of city_of_london_street_crime_data1. The marks are labeled by count of city_of_london_street_crime_data1. The data is filtered on Month Year and Crime type. The Month Year filter keeps 2021. The Crime type filter keeps 14 of 14 members. The view is filtered on Name, which keeps 721 of 721 members.

Top 10 Most Reported Crime Neighbourhoods



Count of city_of_london_street_crime_data1 for each Name broken down by "Crimes Reported". Color shows count of city_of_london_street_crime_data1. The marks are labeled by count of city_of_london_street_crime_data1. The data is filtered on Month Year and Crime type. The Month Year filter keeps 2021. The Crime type filter keeps 14 of 14 members. The view is filtered on Name, which keeps 721 of 721 members.

Top 10 Most Reported Crime Neighbourhoods



Top 10 Most Reported Crime Neighbourhoods



Top 10 Most Reported Crime Neighbourhoods



Top 10 Most Reported Crime Neighbourhoods



Top 10 Most Reported Crime Neighbourhoods



Top 10 Most Reported Crime Neighbourhoods



Top 10 Most Reported Crime Neighbourhoods




Top 10 Most Reported Crime Neighbourhoods



Top 10 Most Reported Crime Neighbourhoods



Top 10 Most Reported Crime Neighbourhoods



Top 10 Most Reported Crime Neighbourhoods



Top 10 Most Reported Crime Neighbourhoods



Count of city_of_london_street_crime_data1 for each Name broken down by "Crimes Reported". Color shows count of city_of_london_street_crime_data1. The marks are labeled by count of city_of_london_street_crime_data1. The data is filtered on Month Year and Crime type. The Month Year filter keeps 2021. The Crime type filter keeps 14 of 14 members. The view is filtered on Name, which keeps 721 of 721 members.