




BASIN



STRATUM




ordered




name



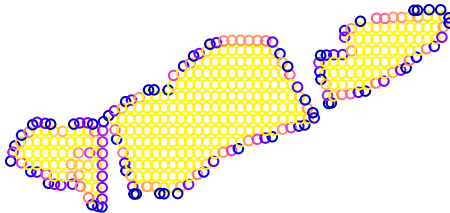
ID




GRID




area_km2



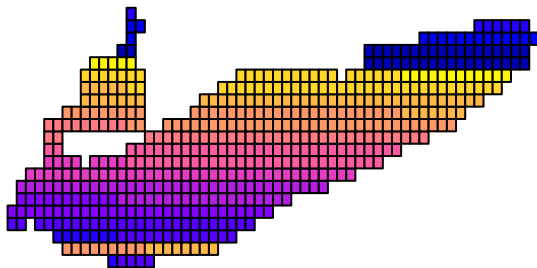
X



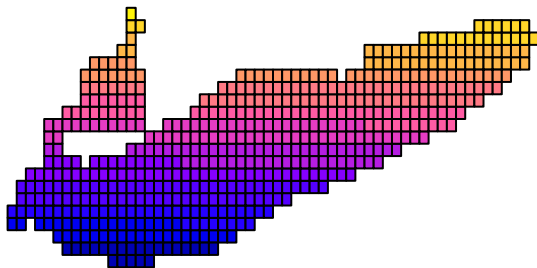
Y



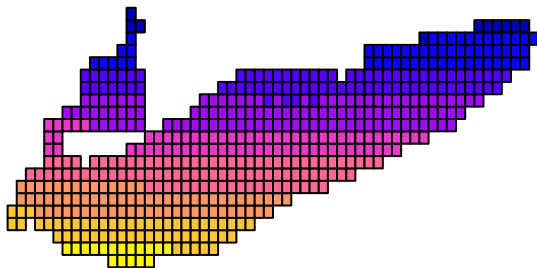
ID



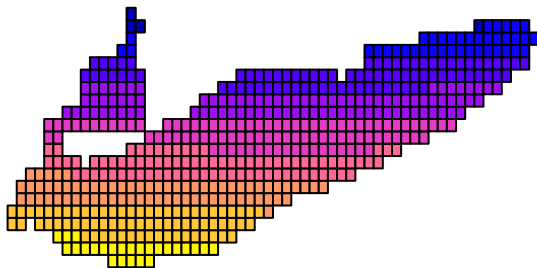
GRID



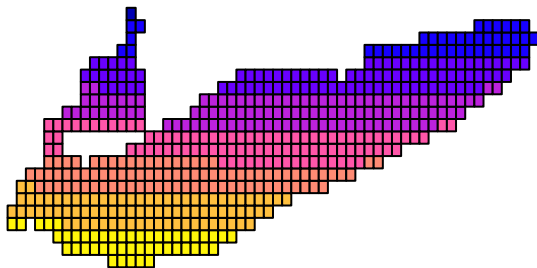
AREA



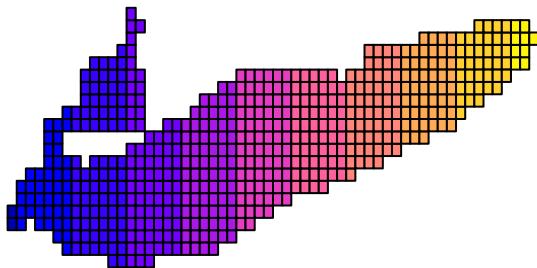
ACRES



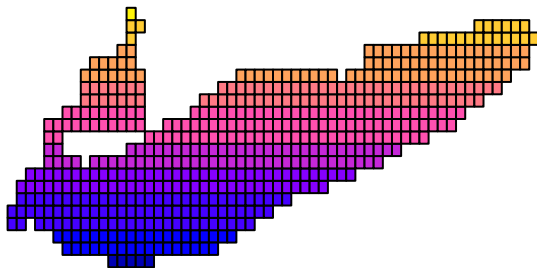
PERIMETER



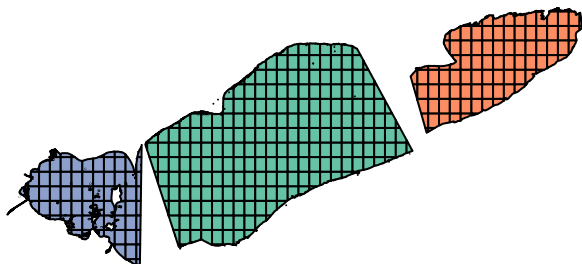
X



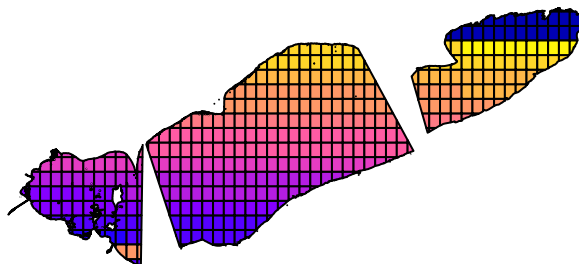
Y



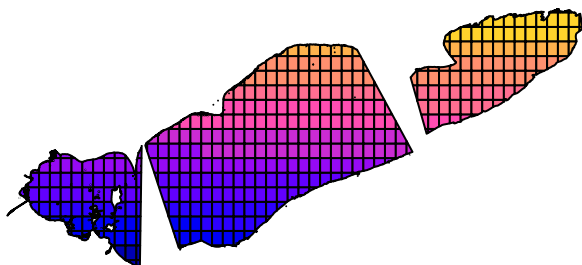
BASIN



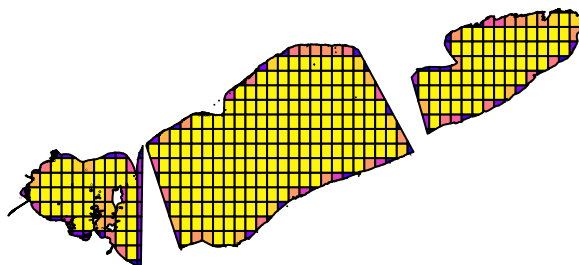
ID



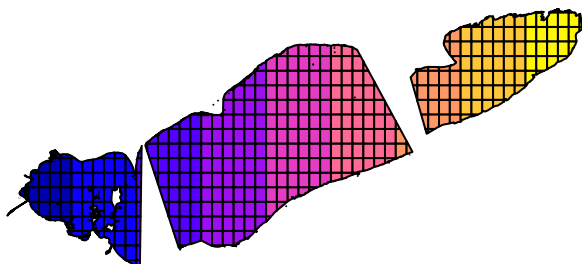
GRID



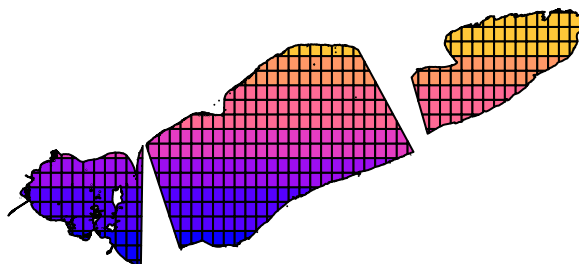
area_km2



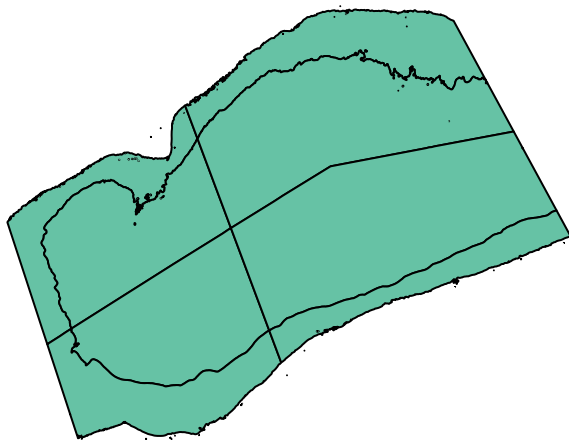
X



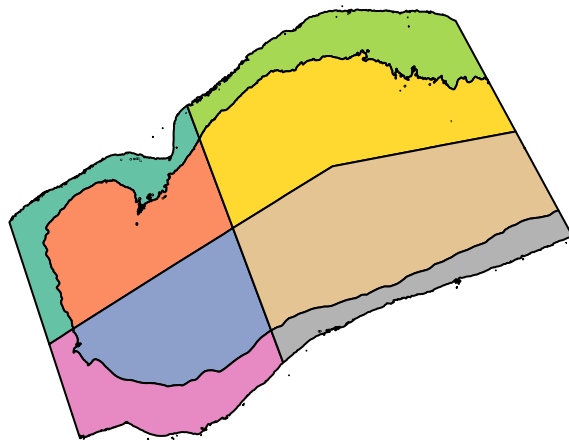
Y



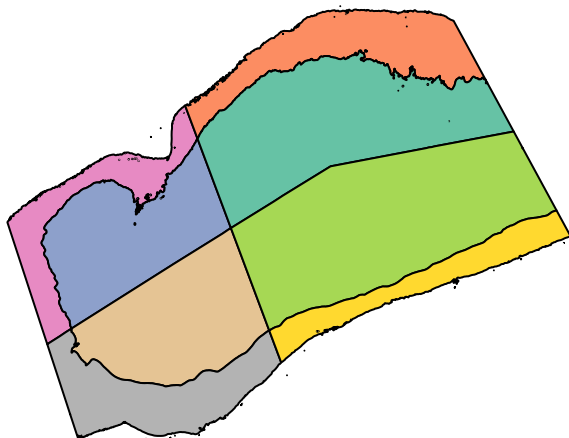
BASIN



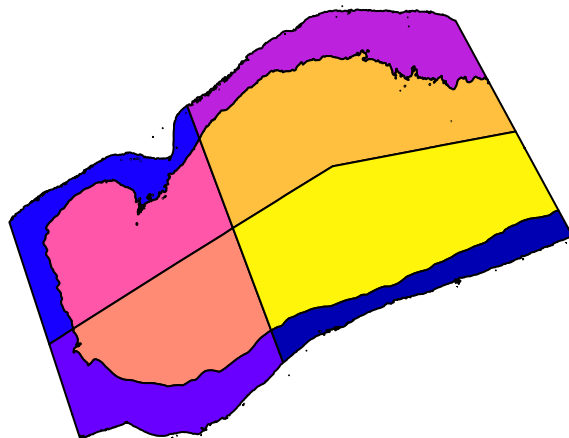
STRATUM



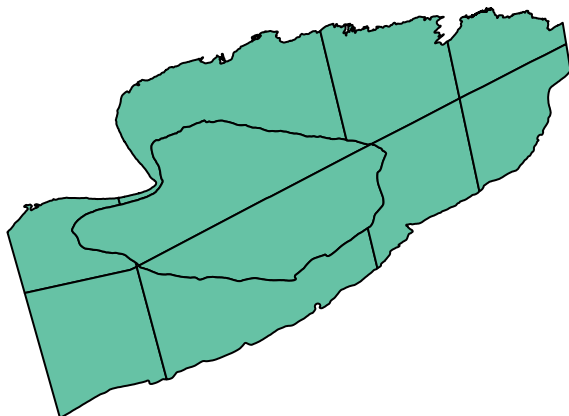
name



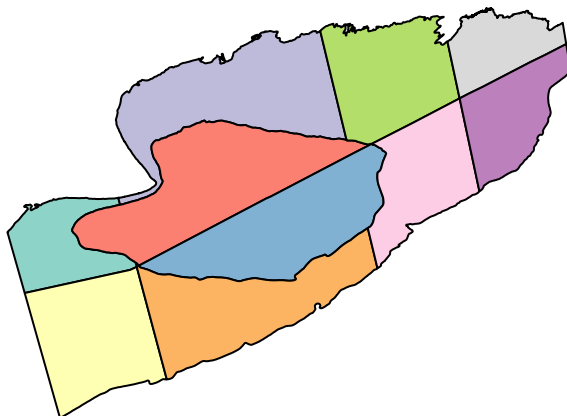
area_km2



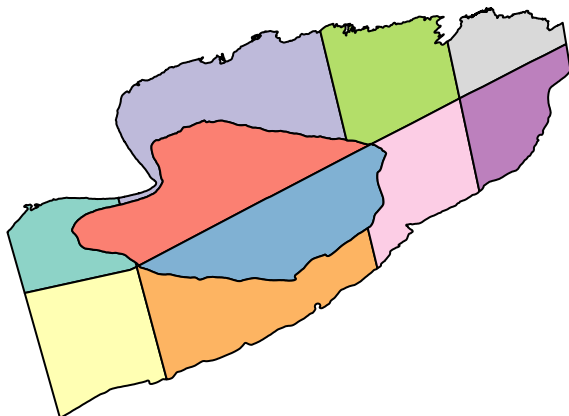
BASIN



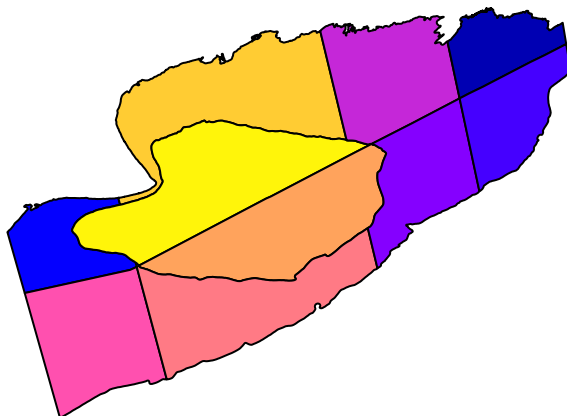
STRATUM



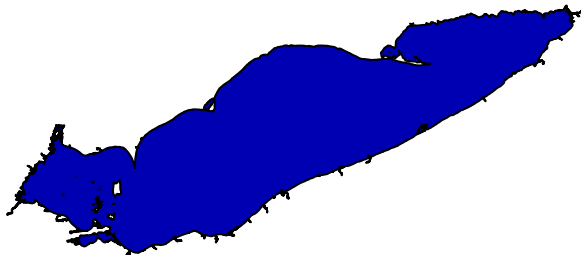
name



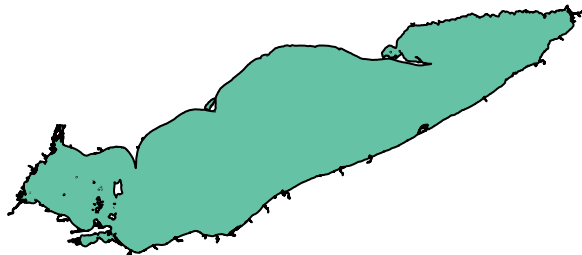
area_km2



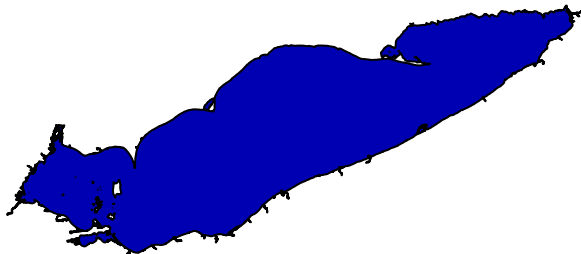
OBJECTID



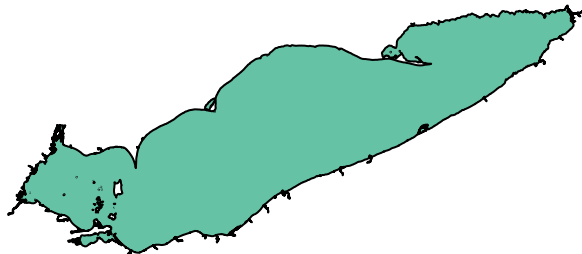
ReferenceC



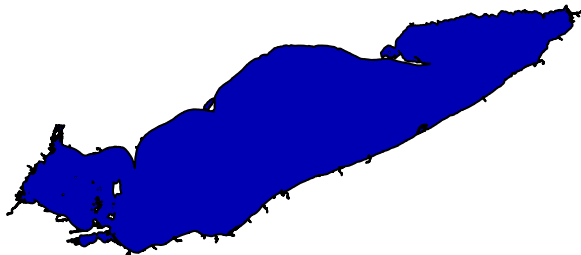
PERIMETER



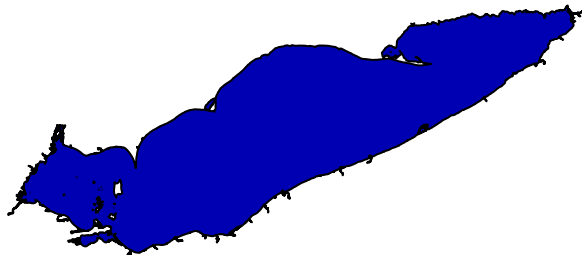
LAKE_NAME



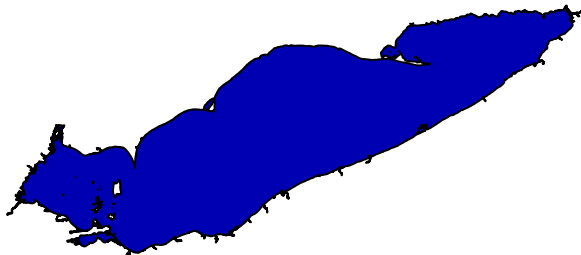
ID



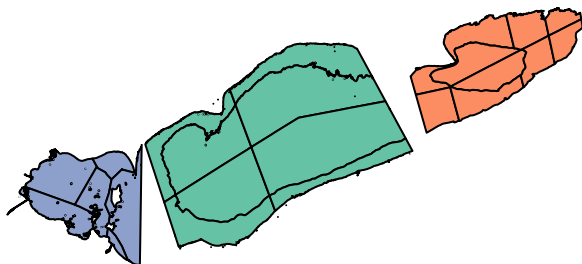
ShapeSTAre



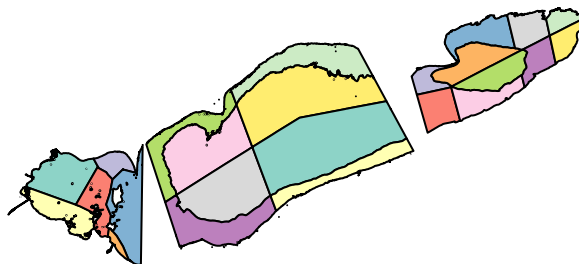
ShapeSTLen



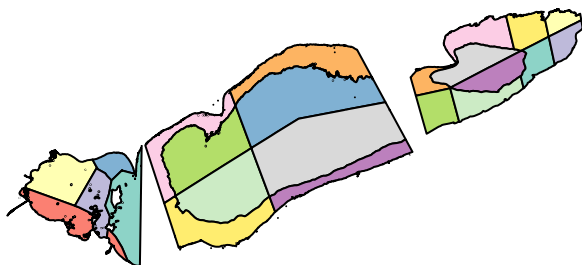
BASIN



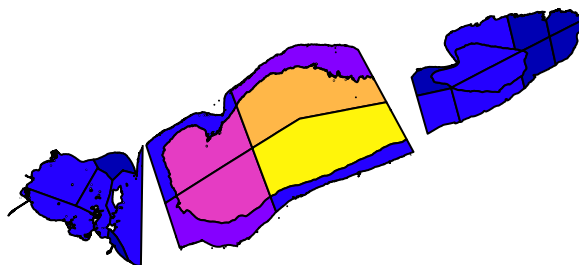
STRATUM



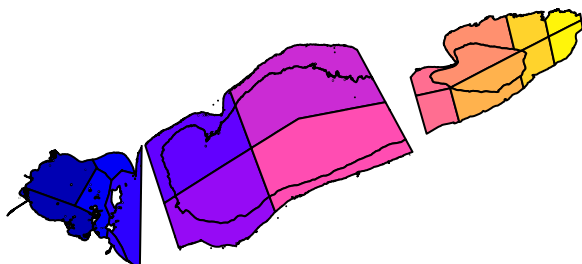
name



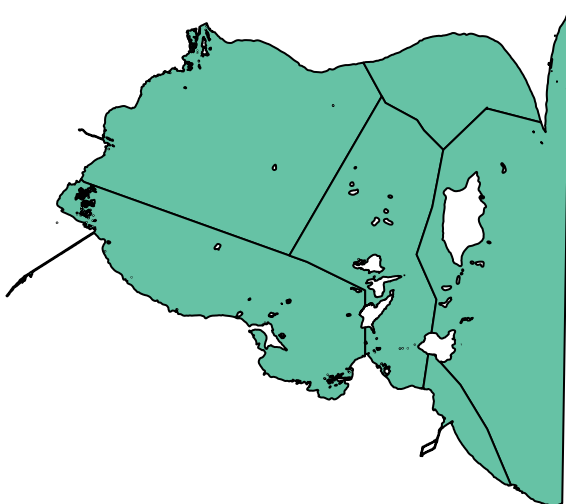
area_km2



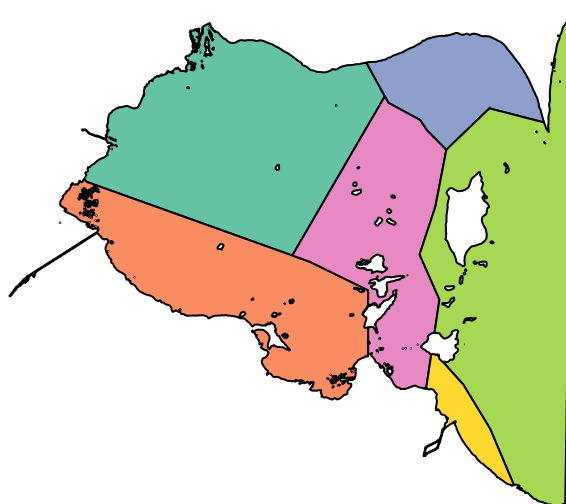
ordered



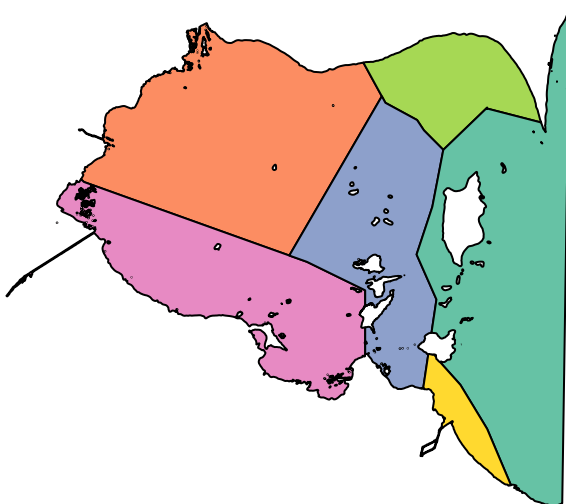
BASIN



STRATUM



name



area_km2

