









-  Shared Paths & Vehicular Access
-  Adoptable Roads & Footpaths
-  Service Strips
-  Drainage Easements
-  POS Area (Managed Areas)
-  Communal Turfing (Maisonettes Only)
-  Solar Bollards
-  Street Light Column (Refer to 46_PJ_

12 Plot Number

NOTE
For Tri Maisonette specific conveyance
please see 696_102_TM

B	JBP	GGU	17/01/15	House type updates to plots 4, 36, 41, 43, 66-68, 70, 82, 87, 94, 98, 101, 103, 107 & 126-128 from 2 storey house types to 2 storey types (Claydon Court) - Hyde Park	
A	AVC	GGU	20/11/16	<p>Hartfield - Lurley, Edingham - (Wigmore): Location of plots 9 & 10-20 swapped. Garage size corrected on plots 41-42. Parking arrangement for Plot 5 update plot 33.</p> <p>Plot 30 to Plot 4 of Plot 66 - made adjoinable and plots 30 to plots of plots 14 & 15 made adjoinable</p> <p>Plot 5 driveway amended to be in line with 5383 layout, realine around pump station and all private driveway hatch extended to end of drive.</p>	
Revisions	Issued	Checked	Date	Note	

Development
Otley Road, Harrogate

Drawing Title

Master Conveyance



Scale:	1:500 @ A1	Drawn:	JBP	Date:	March 2018
File: S:\Surveyors\03 SITES UNDER APPRAISAL\Harrigate, Otley Road\A01 Architect					
Drawing No. 696_102				Rev B	

An up-to-date version of the plan is always available at:
<https://view-housing-development.landregistry.gov.uk/estate/5/harlow-hill-grange?pdf=v1>